HOGSBACK LANE ACCESS STUDY

Opportunities for Safer Alternative Transportation to the Rocky River Reservation

FINAL REPORT March 22, 2007

Prepared for: City of Lakewood Department of Planning City of Cleveland City Planning Commission Cleveland Metroparks Kamm's Corners Development Corporation

> Prepared by: Behnke Associates, Inc. Burgess & Niple, Inc.

TABLE OF CONTENTS

Table of Contents	1
Table of Figures	1
Acknowledgements	3
Introduction	5
Terminology	6
Existing Conditions	6
Public Input	
Public Meeting #1	8
Public Meeting #2	
Public Meeting #3	
Public Input Conclusions	
Recommendations1	
Master Plan 1	11
Hogsback Lane 1	13
Signage1	13
Priorities1	14
Conclusion 1	16
Referenced Standards1	17
Funding Sources1	17
Appendix 'A' Traffic Signalization at the Intersection of Riverside	
Drive & Hogsback Lane 1	18

TABLE OF FIGURES

Bikeway Classifications	21
Regional Map	22
Rocky River Reservation 2006 Vehicular Traffic Counts	23
Photo Key Map	24
Existing Constraints	25
Existing Opportunities	26
Study Area Average Daily Traffic Counts	27
Existing Topography & Soils	28
Existing Green Space	29
Public Meeting #1 and #2 Ideas	30
Public's Preference for Existing Interstate 90 Crossings	31
Public's Preference for Pedestrian Bridge Location	32
Public's Traffic Calming Priorities	33
Public's Favorite Destinations	34
Public's Preferred Routes to Hogsback	35
Public's Preference for Hogsback Lane Improvements	36
Geographic Distribution of Public Meeting Participants	37
	Regional Map Rocky River Reservation 2006 Vehicular Traffic Counts Photo Key Map Existing Constraints Existing Opportunities Study Area Average Daily Traffic Counts Existing Topography & Soils Existing Green Space Public Meeting #1 and #2 Ideas Public's Preference for Existing Interstate 90 Crossings Public's Preference for Pedestrian Bridge Location Public's Favorite Destinations Public's Preference for Hogsback Public's Preference for Hogsback Lane Improvements



18:	Summary of Recommendations	.38
	Master Plan	
20:	West 159 th Street Bridge Widening Options	.40
21:	Riverside Drive Bridge Widening Options	.41
22:	Multi-User Bridge	.42
23:	Traffic Calming Examples	.43
24:	All-Purpose Path Along Riverside Drive	.44
25:	Hogsback Intersection Improvements & Riverside Bike Lanes	.45

<u>k.t.e.</u>2

ACKNOWLEDGEMENTS

The City of Lakewood Planning Department assembled a Steering Committee to guide the planning process and development of the report for the study. Sincere appreciation is extended to the members:

Tom Jordan, Director, City of Lakewood Department of Planning and Development

Aldryck Bennett, Assistant Director, City of Lakewood Department of Planning and Development

Dick Kerber, Director of Planning and Construction, Cleveland Metroparks

Marty Cader, City Planner, City of Cleveland, City Planning Commission

Michael Bosak, City Planner, City of Cleveland, City Planning Commission

Steve Lorenz, Executive Director, Kamm's Corners Development Corporation

David Walker, Neighborhood Real Estate Planner, Kamm's Corners Development Corporation

The Honorable Timothy McGinty, Judge, Cuyahoga County Common Pleas Court

Barbara Kelly, City Planner, City of Lakewood Department of Planning and Development

Tom Zarfoss, Principal Emeritus, Behnke Associates, Inc.

Matt Hils, Principal, Behnke Associates, Inc.

Neil Chase, Senior Project Manager, Burgess and Niple, Inc.

The following agencies generously provided data for existing condition inventory and map generation:

City of Cleveland Planning Commission

City of Lakewood, Department of Planning and Development

Cleveland Metroparks

Cuyahoga County Planning Commission

Northeast Ohio Area Coordinating Agency

Funding for the project was provided by the Northeast Ohio Area Coordinating Agency.

The Committee extends many thanks to the members of the public who took the time to attend the public meetings, and provide their input.

<u>k. I. A. &</u>

INTRODUCTION

The Cleveland Metroparks' Emerald Necklace is the envy of many American cities. While the Metroparks system is accessible to the residents of Northeast Ohio by car, the most fortunate beneficiaries are those residents within walking and biking distance of the parks. Today's car-centered infrastructure, however, sometimes makes safe access to the parks on foot or by bicycle difficult.

Between 1910 and 1930, the suburban neighborhoods of Lakewood and West Park became established. During the same period, William Stinchcomb assembled land for, and opened up to the public one of the Cleveland Metropolitan Park District's first parks, the Rocky River Reservation.

By the 1940's, the automobile became the dominant method of transportation. In 1956, the Interstate Highway Act was signed, and the Interstate System was born. The automobile and interstates had many benefits, but were not without social costs. Interstate 90 sliced through the West Park and Lakewood neighborhoods. Today, the combination of Interstate 90 and streets designed strictly for the automobile has generated many of the challenges this planning study addresses.

The Hogsback Lane Access Study evaluates the current ability of local residents to use transportation other than motor vehicles to move within the Study Area, and to access the Rocky River Reservation, via Hogsback Lane. Where there are constraints, however, there also are opportunities; with a combination of public input and the Steering Committee's experience, this study proposes several solutions to provide greater and safer access to this jewel within the study area's backyard.



Typical Vehicular Intersection

<u>k.</u> * * * *

TERMINOLOGY

To avoid confusion, it is important to understand alternative transportation terminology. Figure 1 defines Bikeway Classifications. For purposes of this report, the term "multi-user" will refer to a person using any form of alternative transportation, and "bikeway' will mean any type of alternative transportation route.

It is unclear where State Route 237 changes its local name from Riverside Drive to Rocky River Drive. This report will refer to both segments as Riverside Drive.

EXISTING CONDITIONS

The Study Area consists of the 725-acre site bounded by Madison Avenue on the north, Riverside Drive (and topographically, the Rocky River Reservation valley edge,) on the west, Munn Road on the south, and Warren Road on the east, as shown on Figure 2.

By compiling Geographical Information System (GIS) data, and with a series of walk- and drive-throughs of the study area, the consultants documented current conditions within and around the study area, relative to alternative transportation.

Figure 2 displays the study area, its regional context, and its direct relationship to the Rocky River Reservation. Hogsback Lane is one of six evenly-distributed access points along the northern end of the reservation. Hogsback is used heavily, year-round, as shown in Figure 3, Cleveland Metroparks' 2006 vehicular traffic counts.

Current constraints and opportunities are documented in Figures 4 through 6. Interstate 90, a major constraint, cuts through the heart of the project area, and creates a barrier for those multi-users who want to get from one side to the other. Figure 10 and the Recommendations section discuss opportunities and constraints further.

In order to determine the safest multi-user routes, vehicular traffic volumes must be considered. Traffic counts for each leg of key intersections in the study area are shown in Figure 7. Traffic volume is highest along conduits to and from Interstate 90, and along the arterial streets of Hilliard, Riverside, Warren, and Madison. When alignments do need to use these intersections, traffic calming measures should be considered (Figure 22.)

Figure 8, Existing Topography and Soils, demonstrates the difficulty in building a stable access route from arterial streets on the "upland plateau" down into the Rocky River valley. Steep slopes limit options for access roads to the valley, and unstable soils line the majority of those slopes, making roadbed stabilization a costly task. Hogsback is no exception to these conditions.

Since the Lakewood and West Park neighborhoods within the study area were constructed before automobiles became a major mode of transportation, parcels are small, and there is little remaining green space. For this reason, the few remaining greenspaces should be utilized to their maximum benefit. While some are currently well used, such as Impett Park and McBride Park, other areas, such as the leftover ODOT right of way along South Marginal, could become green corridors to Hogsback. A series of green spaces are grouped together in the "core" of the study area, as shown in Figure 9.

Hogsback Lane is a two-lane roadway that is steep (the grade on the majority of it exceeds 5% (5 feet of fall over 100 feet of length,) with portions as steep as 7%,) feels narrow (approximate width is 22',) and is in poor condition. While some drainage improvements were made to the side swales and inlet basins in 2006, ground and/or surface water runs over some areas, exacerbating pavement base drainage problems and creating a surface freezing hazard in the winter. Even with these current limitations, the Hogsback experience can be very pleasant, framed by woods and a resident's perennial garden at the top, opening up to a prairie (fill from Interstate 90 construction,) on the north side half way down, and offering views of the Rocky River at the bottom. Except for a very narrow right-of-way at the top 500', there is ample room along the rest of the lane to pull the roadbed away from the edge of the slipping hillside and to create an even better experience with a meandering route down into the reservation.



An opportunity for an all-purpose trail through green space along South Marginal.

PUBLIC INPUT

A series of three public meetings was held, to determine what issues are most important to the residents within the study area, and to determine how to best deal with those issues.

Public Meeting #1

At the first public meeting, the consultant presented the figures and conditions described in the Existing Conditions portion of this report. The meeting facilitators then divided the participants into small groups to discuss and generate a list of issues and concerns. Participants were encouraged to brainstorm for ideas, and remember that no idea was a bad idea. At the end of the meeting, each table reported to the overall group their concerns, ideas, and desires.

Public Meeting #2

The second public meeting consisted of three parts:

 The consultant presented a summary list of ideas from the first public meeting for the "Upland Area", which consists of the entire study area, except Hogsback Lane. After the presentation, the public was asked for any ideas that were missed at the first meeting, clarifications of the listed ideas, or any new ideas; these were all recorded. The public then expressed support by placing sticky dots next to their most-preferred ideas.

Figure 10 records the list of ideas and the level of support for each item. In an effort to best assess the public's true desires for the study area, the consultant encouraged the participants to vote without considering the feasibility of each idea. Figure 10 does, however, begin to evaluate feasibility, with pro and con columns.

- 2) To further clarify the public's priorities, the participants answered the following questions by placing dots on separate maps:
 - a) "Where is the Best Existing Location to Cross Interstate 90?" (Figure 11) A majority indicated the Riverside crossing is preferred, with an equal number of the remaining votes falling to the McKinley bridge and the W. 165th/Woodward bridge.
 - b) "Where is the Best Pedestrian Bridge Location for Crossing Interstate 90?" (Figure 12) A slight majority of people preferred a pedestrian bridge located between W. 160th and Olive over one located at Niagara. This points to the desire for

a safe link between Hayes Elementary and St. Mark's Elementary, and their neighborhoods.

- c) "Where is Traffic Calming Most Important?" (Figure 13) A significant number of participants wanted to see McKinley traffic slowed down, but a solid majority of votes called for calming along Riverside Drive.
- d) "What are the Most Important Destinations?" (Figure 14) The attendees made clear that Hogback is the destination everyone is interested in.
- 3) The public's final input for the meeting dealt directly with routes to Hogsback Lane and improvements to Hogsback itself. Participants traced on individual maps of the study area the route they would like best from their residence to Hogsback. The combination of those routes is shown on Figure 15.

Participants also selected one of the six Hogsback Lane Improvement Options shown in Figure 16. The vast majority preferred maintaining two-way vehicular traffic and dedicated pavement for multi-users. Of that majority, slightly more than half called for the same design as exists at the Rockcliff Road entry: a 14 foot all purpose trail, separated from two vehicular lanes by a 5 foot buffer.

Public Meeting #3

The consultant presented a draft version of this report for discussion, comments, and clarifications. The meeting attendees generally supported all the report's recommendations.

Public Input Conclusions

At all three public meetings, the participants made it very clear that out of all the study area issues described above, the improvement of Hogsback Lane was the participants' highest priority. Although the meeting attendees were not an even representative sampling of the overall study area (See Figure 17,) they were clearly the ones who care most about the Study, since most of them live closest to Hogsback.

While the "Hogsback representation factor" may have skewed overall public opinion about movement through the study area and access to the reservation, several overall themes, in addition to improving Hogsback Lane, emerged from the public meetings:

1) The public desires a safer multi-user crossing over Interstate 90 in the area between Hayes Elementary School and St. Mark's School.

<u>******</u>

- 2) Multi-users traveling to Hogsback Lane generally favor moving through the study area from east to west, to Riverside Drive, (as opposed to crossing Interstate 90 before Riverside, for those north of Interstate 90,) and traveling along Riverside Drive to Hogsback Lane.
- 3) The public prefers an all-purpose trail along Riverside Drive, wherever there is room. Where there is not room, bike lanes would be a welcome improvement.
- 4) The multi-user experience along Riverside Drive could be greatly enhanced with overlooks into the reservation.
- 5) Since Riverside Drive is used heavily by both multi-users and vehicles, traffic calming along Riverside is important for multi-use access to and along Riverside Drive.
- 6) While Riverside Drive was recently upgraded, users still are not comfortable with its intersection with Hogsback Lane. Options for traffic calming and circulation improvements to the intersection must be examined.



Public Meeting #2

RECOMMENDATIONS

The recommendations of the Hogsback Lane Access Study directly support the ideas and concerns raised in, and the conclusions drawn from the public meetings. These recommendations are in the form of a summary table (Figure 18,) master plan (Figure 18a,) and more detailed studies of key areas in the plan (Figures 19-24.)

Master Plan Recommendations

The backbone of the plan consists of a variety of bikeways that move users through the study area, to the Rocky River Reservation.

- 1) A signed bike route (signed shared roadway,) along Hilliard Avenue directs people from northeast of the study area to Riverside Drive.
- 2) Signed bike routes on Carabel Avenue and Lakewood Heights Boulevard pick users up from the northeast quadrant of the study area, and directs them across Interstate 90, along an all-purpose trail parallel to South Marginal, onto a signed bike route on Lakewood Heights Boulevard, to Riverside Drive.

Users could either cross Interstate 90 on a widened West 159th Street Bridge (see Figure 20 for widening options,) or a new multiuser bridge, connecting Olive Avenue and 160th Street (see Figure 21.)

The all-purpose trail takes advantage of the unused green space along South Marginal, and connects residents to McBride Park.

- 3) A combination of signed bike route on Edgecliff Avenue and all purpose path through Impett Park and along 153rd Street picks multi-users up from the southeast quadrant of the study area, moves them through the available green space, and directs them to Riverside Drive.
- 4) Residents in the **southwest quadrant** can take their side streets straight to Riverside Drive.
- 5) **Bike lanes along Riverside Drive, south of Hogsback Lane,** move multi-users in the south half of the study area to and from Hogsback Lane. (See Figure 25.) The current 36'+/- pavement width allows for 5' bike lanes in both directions, which leaves 26' for two vehicular lanes. On-street parking will need to be eliminated to create enough room for the lanes. Currently, no parking is allowed on either side of Riverside Drive, between Munn Road and McKinley Avenue.

Vehicular traffic along Riverside Drive is heavy, particularly south of McKinley Avenue, due to Interstate 90 users. The plan calls for traffic calming measures in conjunction with the bike lanes. Some traffic calming methods that could be implemented along Riverside Drive include colored and/or textured pavement at intersections, raised intersections, speed humps, and speed monitoring. See Figure 22.

6) An all-purpose trail along Riverside Drive, north of Hogsback Lane, allows multi-users in the north half of the study to travel to and from Hogsback Lane. Along some portions of Riverside Drive, there is room to build the trail off of the roadway. In other areas where the Rocky River valley edge directly abuts the west edge of Riverside Drive, the path will use some of the wide 36' two-lane road, as shown in Figure 23.

In order for users to traverse Riverside Drive to and from the trail safely, this report recommends using a combination of traffic calming and well-defined crosswalks at each intersection. Appropriate methods to accomplish this include colored and/or textured pavement at intersections or on crosswalks, raised intersections, and/or raised crosswalks. The sections of trail that use some of the Riverside Drive roadway will effectively act as neckdowns or chokers, and slow traffic. See Figure 22.

A contiguous all-purpose trail along Riverside Drive, north of Hogsback Lane, will require the bridge across Interstate 90 to be widened. Figure 24 shows widening options; Option 1 is the more-likely option, since this report recommends building one path on the west side of Riverside Drive.

Cleveland Metroparks and the Cities of Lakewood and Cleveland should coordinate which side of Riverside Drive and Hogsback Lane (see Hogsback Lane recommendations, below,) the trails will be built, to minimize street crossings.

- 7) Several **overlooks along the Riverside Drive trail** could offer not only exquisite views of the valley and wildlife residing in the Hilliard Road Bridge, but also places of respite and opportunities for interpretive displays.
- 8) For those users seeking alternative routes into the reservation, reestablishing the Sharkey's Hill and Cow Path foot trails would provide opportunities for hikers, cross country runners, and mountain bikers to take the path less traveled. An example of this is demonstrated in Figure 23. The trails would need to meet minimum requirements, as set by Cleveland Metroparks; re-

establishment would include minor clearing, minor regrading to create a minimum 3 foot width, slope stabilization, and signage. Users could also benefit from better-defined trails at the bottom of these footpaths.

Hogsback Lane Recommendations

Public input indicates a very strong desire for Hogsback Lane to be upgraded to a 24' wide road for two-way vehicular traffic and a separate all-purpose trail, similar to the Rockcliff Drive entry improvements. Options 2 and 3, in Figure 16 and in Figure 25 show this preferred condition.

While this major capital improvement would create a much more pleasant and safer experience for all vehicles and multi-users on Hogsback Lane, the Riverside Drive intersection with Hogsback Lane remains unsatisfactory to many Metroparks users, who have expressed a need for traffic calming and improved safety, despite the recent Riverside Drive reconstruction.

This study has examined the feasibility of a traffic signal at the intersection, but per Appendix A, a signal is not justifiable. Another option is to construct a roundabout, as shown in Figures 22 and 25. A roundabout configuration at the intersection would force vehicles to reduce their speeds, but keep traffic moving. For a single-lane urban highway, a stop-controlled intersection (similar to the current Hogsback Lane intersection,) converted to a roundabout can expect a 69 percent reduction in total crashes and a 80 percent reduction in injury crashes (Source: NYSDOT Study October 2003.)

A roundabout has several benefits and tradeoffs, with respect to pedestrian accessibility. With the installation of island refuges (as shown in Figure 25,) multi-users crossing Riverside Drive to and from the Hogsback Lane all-purpose path would only have to cross a single lane of traffic at a time. However, multi-users would still have to assess gaps in the moving traffic, as opposed to an intersection with a traffic signal, where they would be protected by the signal.

Signage Recommendations

Standard way-finding signage should be developed to direct users through the study area. The routes could be branded with a simple, easily recognized graphic and name. Ideas for names include "Roads to the Reservation", "Gate to the Greenway", or "The 3R Route."

Priority Recommendations & Costs

The master plan offers an exciting overview of how to help multi-users travel more safely from their residence to the Rocky River Reservation. Since the plan is too large to implement all at once, and since funding for components of the plan will come from different sources, priorities should be set. All costs listed below are approximate, and should be viewed as order of magnitude costs only.

- □ The overriding priority for public meeting participants was the **improvement of Hogsback Lane**. Due to space constraints at the top of Hogsback Lane, geotechnical issues, and the length of the lane, though, this will be a costly capital improvement. Cost: \$2 million.
- Improving the safety of the Hogsback Lane/Riverside Drive intersection was another top priority for meeting participants. The roundabout proposed in this report is also an expensive project. Cost: \$400,000.
- □ Moving people safely along the main multi-user Riverside Drive corridor is the next logical concern. While all of the north-of-Hogsback Lane improvements create a sizeable project, individual components could be installed as funding allows. The south-of-Hogsback Lane improvements are considerably less costly, particularly the bike lanes, with no traffic calming measures.
 - All-purpose trail cost: \$350,000.
 - North-of-Hogsback Lane intersection traffic calming and crosswalks cost: \$20,000 per intersection.
 - Riverside Drive bridge-widening, Option 1 cost: \$700,000.
 - Riverside Drive bridge-widening, Option 2 cost: \$1.0 million.
 - Bike lanes cost: \$10,000.
 - South-of-Hogsback Lane traffic calming cost: \$50,000 to \$100,000.
- Creating the signed bikeway network, as shown in the master plan, is very feasible from a cost standpoint, as it only requires route signage and a short section of all-purpose trail in Impett Park. Cost: \$25,000.



- One caveat to the ease of creating the routes is if the Carabell Avenue and Lakewood Heights Boulevard routes direct users over the existing 159th Street bridge, the existing walks on the bridge do not meet current Ohio Department of Transportation (ODOT) and American Association of State Highway Transportation Officials (AASHTO) standards for all purpose trails.
 - W. 159th St. bridge-widening, Option 1 cost: \$500,000.
 - W. 159th St. bridge-widening, Option 2 cost: \$800,000.
- □ The other solution to the Interstate 90 crossing issue, the **multi-user bridge**, would provide a safer, more pleasant user experience, but would be more expensive. Cost: \$1.2 million.
- □ The cost for rehabilitating the **Sharkey's Hill and Cow Path** footpaths could vary widely, depending on the extent of work performed on them. Most, if not all of the work could be performed by local volunteer trail group(s). Cost for contractor to implement improvements: \$35,000.
- □ **Overlooks along Riverside Drive** could also vary widely in size, type, and quality of materials. Cost could range from \$2,500 to \$50,000 or more, per overlook.

<u>k. 1 x s</u>

CONCLUSION

The Cleveland Metroparks is a highly valued asset to many Clevelanders. Those residents within walking, running, or biking distance of a reservation are especially fortunate, and should have the opportunity to access it as safely as possible. Improvements to accessing the Rocky River Reservation will also benefit multi-users moving from point to point within the local neighborhoods. The implementation of the following key elements of the master plan will make the desirable Lakewood and West Park neighborhoods even more valuable communities:

- □ Create a network of bikeways to direct residents to and from Riverside Drive.
- □ Allow safer travel on Riverside Drive with an all-purpose trail and bike lanes.
- □ Improve multi-user and vehicular circulation at the intersection of Riverside Drive and Hogsback Lane.
- □ Upgrade Hogsback Lane to a 24' roadway with a 14' allpurpose trail.
- □ Improve access across Interstate 90 with widened existing bridges or a new multi-user bridge.
- □ Increase access to the Rocky River Reservation by reestablishing existing footpaths.

With the concerted effort of concerned citizens and committed local officials, these exciting concepts can become reality.



Pedestrians enjoying a walk on Hogsback Lane

<u>k. t.e.</u>

REFERENCED STANDARDS

This study has relied upon the following standards for some of its information and recommendations:

- □ AASHTO Guide for the Development of Bicycle Facilities, 1999.
- ODOT Design Guidance for Independent Bicycle Facilities.
- □ ODOT Design Guidance for Roadway-Based Bicycle Facilities.
- ODOT Location & Design Manual Volume 1, January 25, 2007.
- ODOT Ohio Manual of Uniform Traffic Control Devices for Streets and Highways, 2005.
- □ Institute of Transportation Engineers Traffic Engineering Handbook, 5th ed.

FUNDING SOURCES

The following sources are available for funding multi-use projects:

- □ Federal Transportation Enhancement (TE) Program, via ODOT.
- Ohio Department of Natural Resources (ODNR), Division of Real Estate & Land Management (DRELM) Natureworks Program.
- ODNR, DRELM Land and Water Conservation Fund.
- ODNR, DRELM Clean Ohio Trails Fund.
- ODNR, DRELM Recreational Trails Program.

More information about funding from ODOT can be found at www.dot.state.oh.us/bike/New%20Downloads/FAQ%20Index.htm.

More information about funding from ODNR can be found at www.dnr.state.oh.us/grants.htm.

<u>APPENDIX 'A'</u> TRAFFIC SIGNALIZATION AT THE INTERSECTION OF RIVERSIDE DRIVE & HOGSBACK LANE

In order to justify the installation of a traffic signal at the intersection of Riverside Drive and Hogsback Lane one of the 8 warrants listed in the Ohio Department of Transportation's Ohio Manual of Uniform Traffic Control Devices would have to be satisfied. In order to perform a signal warrant analysis, a traffic count would have to be conducted at the intersection of Riverside and Hogsback. However, without performing a traffic count at Riverside and Hogsback, it is possible to estimate volumes at the intersection based on 2004 ODOT traffic counts along Riverside Drive (SR 237) just north at IR-90. Based on approximate intersection volumes using the methodology outlined below, it is highly unlikely that the intersection of Riverside and Hogsback warrants the installation of a traffic signal.

It is possible to approximate the hourly traffic counts on Riverside Drive at Hogsback Lane using 2004 ODOT traffic counts just a few blocks north on Riverside Drive (SR 237) at IR-90. It is also possible to approximate the Peak Hourly Volume on Hogsback using the provided Metroparks entrance traffic count data.

Riverside Traffic Volume: (see attached 2004 Traffic Counts)

Hogsback Traffic Volume: 1,522 Average Daily Traffic (ADT) – based on highest volume month (47,190 vehicles – July) of traffic in 2006

 $Peak Hour Volume = ADT \times 0.10 \times D_F$ $= 1,522 \times 0.10 \times 0.60$ = 91 vehicles

One of 8 Traffic Signal Warrants from the Ohio Manual of Uniform Traffic Control Devices must be met if a traffic signal is to be installed at an intersection. The three following warrants are applicable to the Hogsback intersection: Eight-Hour Vehicular Volume; Four-Hour Vehicular Volume; and Crash Experience. Each of three warrants has certain traffic requirements with respect to peak hour volumes (VPH.)

In order to meet the criteria of Warrant 1 (Eight-Hour Vehicular Volume) one of the following three conditions from *Table 4C-1* would have to exist at the intersection of Riverside Drive and Hogsback Lane:

(1) $VPH_{Riverside} > 500 and VPH_{Hogsback} > 150$

- (2) VPH_{Riverside} >750 and VPH_{Hogsback} >75
- (3) VPH_{Riverside} >600 and VPH_{Hogsback} >120

Because nearby traffic counts do not satisfy any of the above conditions, it is highly unlikely the intersection of Riverside Drive and Hogsback Lane would warrant a traffic signal based the Eight-Hour Vehicular Volume.

In order to meet the criteria of Warrant 2 (Four-Hour Vehicular Volume) the volume of cars on both approaches would have to have to intersect at a point above the *1 Lane & 1 Lane* line in *Figure 4C-1*. Because nearby traffic counts do not satisfy the above condition, it is highly unlikely the intersection of Riverside Drive and Hogsback Lane would warrant a traffic signal based the Four-Hour Vehicular Volume.

In order to meet the criteria of Warrant 7 (Crash Experience) the intersection of Riverside would have had to experience 5 or more crashes in a 12-month period and meet one the following two conditions from *Table 4C-1*:

- (1) $VPH_{Riverside} > 400 and VPH_{Hogsback} > 120$
- (2) $VPH_{Riverside} > 600 and VPH_{Hogsback} > 60$

Based on estimated traffic counts alone, it is highly unlikely that the traffic requirement of Warrant 7 could be satisfied, regardless of the number of crashes at Riverside Drive and Hogsback Lane.

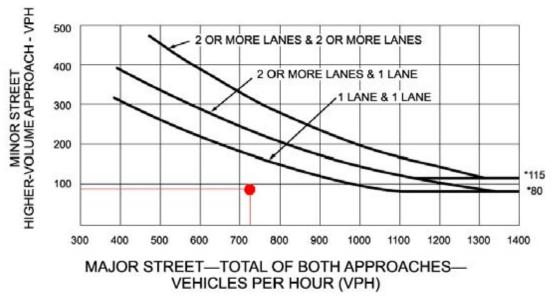
In conclusion, it is highly unlikely that the installation of a traffic signal is warranted at the intersection of Riverside and Hogsback based on the analysis of estimated traffic volumes.

	nes for moving ach approach			ir on majo approact		l mino	hicles pe higher-v or-street he direct	olume approa	ch
Major Street	Minor Street	100%ª	80% ^b	<u>70%</u> °	56% ^d	100%ª	80% ^b	70%°	56%
1	1	500	400	350	280	150	120	105	84
2 or more	1	600	480	420	336	150	120	105	84
2 or more	2 or more	600	480	420	336	200	160	140	112
1	2 or more	500	400	350	280	200	160	140	112

Table 4C-1. Warrant 1, Eight-Hour Vehicular Volume

	Cond	ition B—I	nterrupti	on of Co	ntinuous	Traffic			
	nes for moving ch approach			ir on majo approach		mir	higher- or-stree	er hour o volume t approa tion only	ich
Major Street	Minor Street	<u>100%</u> ^a	<u>80%^b</u>	<u>70%</u> °	<u>56%</u> ^d	<u>100%</u> ª	80% ^b	<u>70%°</u>	<u>56%</u> ^d
1	1	750	600	525	420	75	60	53	42
2 or more	1	900	720	630	504	75	60	53	42
2 or more	2 or more	900	720	630	504	100	80	70	56
1	2 or more	750	600	525	420	100	80	70	56





*Note: 115 vph applies as the lower threshold volume for a minor-street approach with two or more lanes and 80 vph applies as the lower threshold volume for a minor-street approach with one lane.

<u>k. t. e.</u> 20

Shared Roadways - Roadways with adequate width and in adequate condition for safe bicycle travel.

Signed Shared Roadways

Roadways identified by signing as preferred bike routes.

Bike Lane - A portion of roadway that has been designated by striping, signing, and pavement markings for the preferential or exclusive use of bicyclists.





Bike Path/All Purpose Trail/Shared Use Path -A path segregated from motorized traffic for use by bikes and pedestrians.

Bike Route/Bikeway - Any combination of Shared Roadways, Signed Shared Roadways, Bike Paths, Greenways, other routes which provide bicyclists and pedestrains with a suggested alternative route between destinations.



Figure 1

Bikeway Classifications

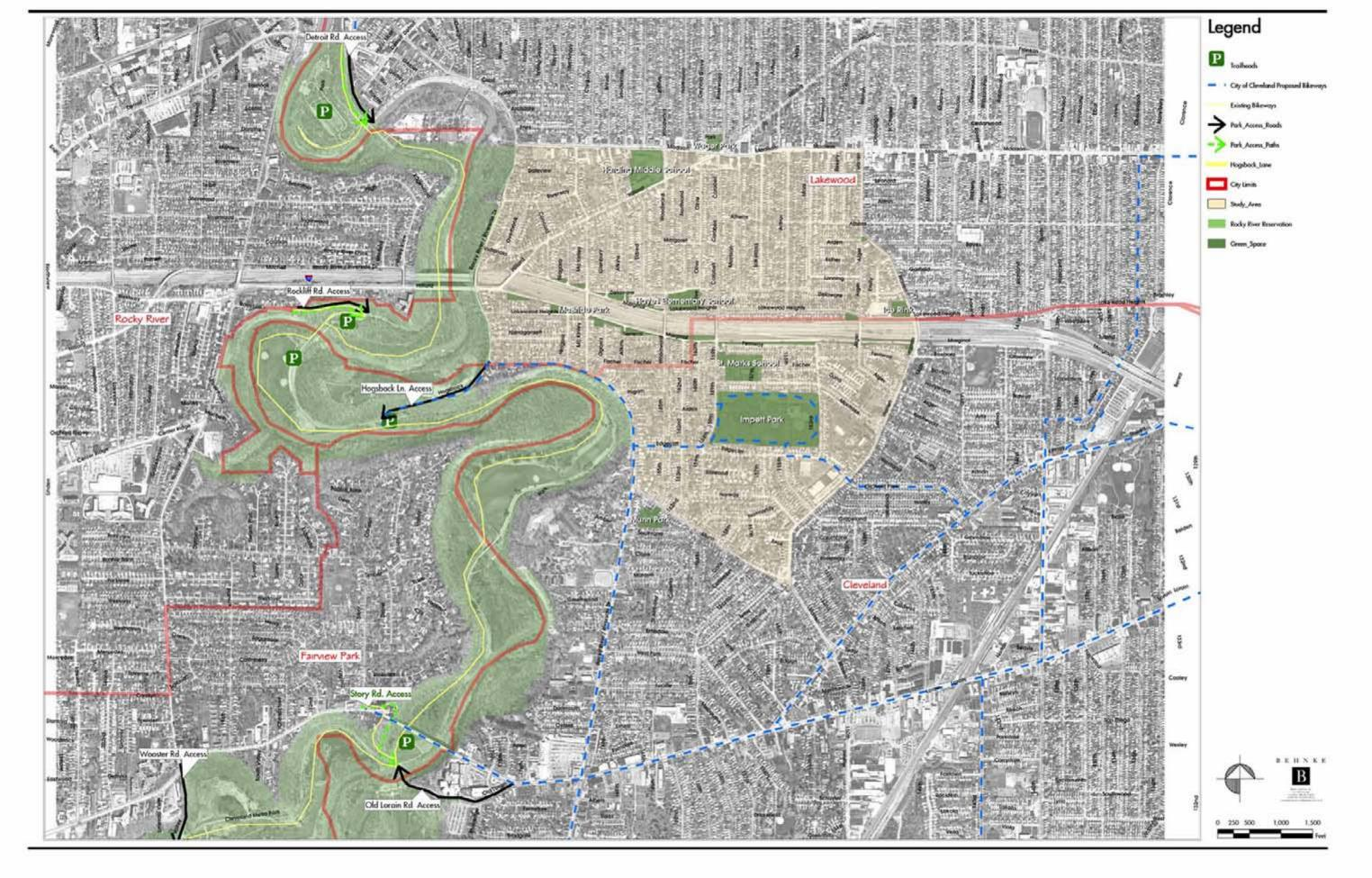


Figure 2 Regional Map

B	arrett Rd	Fi	alls Ln.	She	ppard Ln.
January	17,084	January	1,185	January	14,443
February	15,926	February	1,193	February	12,264
March	18,253	March	1,445	March	12,845
April	24,715	April	1,909	April	14,611
May	24,693	May	1,796	May	15,177
June	24,495	June	1,947	June	14,490
July	26,789	July	4,089	July	16,003
August	23,584	August	1,791	August	30,737
September	11,298	September	1,735	September	15,355
October	19,060	October	1,618	October	14,735
November	17,472	November	1,204	November	14,010
December	16,713	December	1,666	December	14,218
TOTAL	240,082	TOTAL	21,578	TOTAL	188,888
Bi	ookway Ln.	w	ooster Rd.	Old	Lorain Rd.
January	9,003	January	89,553	January	11,725
February	8,642	February	66,238	February	14,382
March	10,843	March	108,725	March	19,691
April	14,234	April	76,034	April	24,266
May	12,853	May	91,016	May	25,035
June	12,110	June	82,205	June	25,652
July	13,032	July	102,433	July	27,856
August	25,344	August	98,783	August	24,390
September	11,362	September	95,783	September	24,088
October	10,862	October	92,966	October	20,661
November	9,697	November	74.616	November	16,516
December	9,944	December	86,088	December	20,312
TOTAL	147,926	TOTAL	1,064,440	TOTAL	254,574
Но	gsback Ln.	R	ockcliff Ln.	Detr	oit Rd.
January	20,743	January	9,061	January	28,445
February	19,162	February	8,542	February	25,399
March	26,092	March	11,351	March	35,658
April	34,884	April	16,662	April	28,097
May	34,916	May	13,208	May	27,619
June	39,892	June	12,648	June	57,405
July	47,190	July	14,530	July	45,558
August	41,788	August	12,699	August	43,091
September	38,082	September	12,239	September	45,680
October	27,253	October	11,193	October	38,852
November	23,429	November	10,003	November	32,283
December	22,737	December	10,080	December	30,588
TOTAL	376,168	TOTAL	142,216	TOTAL	438,675
		G	and Total 2,874,547		

Rocky River Reservation 2006 Vehicular Traffic Counts



Photo Key Map





0



0



A typical narrow bridge that spans 190



Under utilized green space between South Marginal and 1-90.



McKinley Road and Rocky River Drive / Riverside Drive high volumn intersection. 0



Busy interesections within the study area.



Hogsback Lane becomes narrow when entering into the Rocky River Reservation





Where Rocky River Drive / Riverside Drive bridge over 1-90.



Unmarked pavement on Rocky River drive / Riverside 🔟 drive



Parking along Rocky River Drive / Riverside Drive.



Figure 5

Existing Constraints



Under utilized linear green space along South Marginal.



Hogsback Lane has ample room to provide a wider and more stable roadbed into the MetroPark.



Wide pavement along Rocky River Drive / Riverside Drive.



Under utilized linear green space along South Marginal.



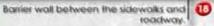
The vehicle barrier to Indianola Road provides a safe environment for multi-users.



A typical low traffic side street in the local neighborhood.









Less active intersections pravide saler, more efficient connections to Riverside Road.



Existing trails within impett Park.

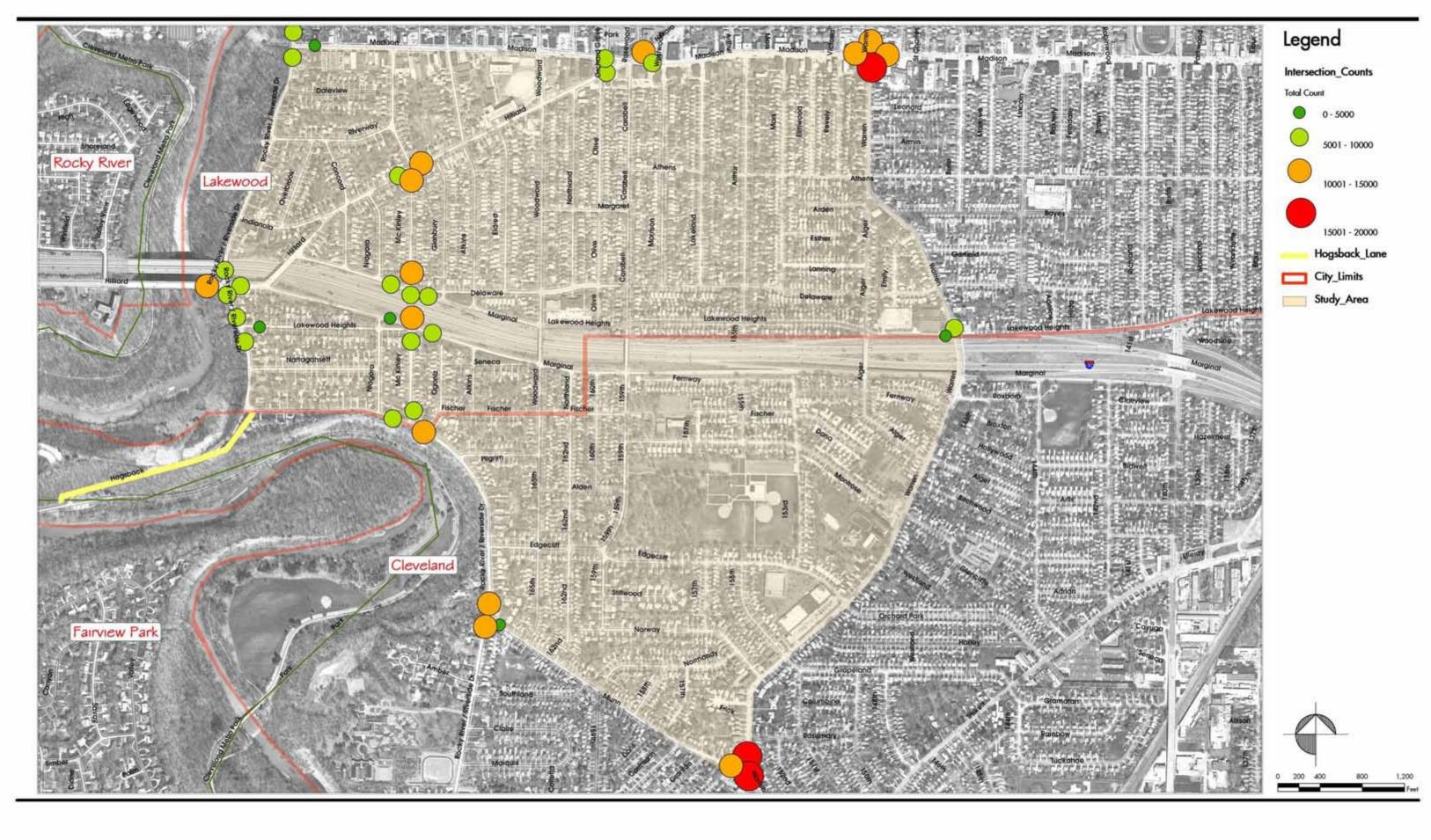


Niagara Park, a small neighborhood green pocket 300 within the heart of the local community.

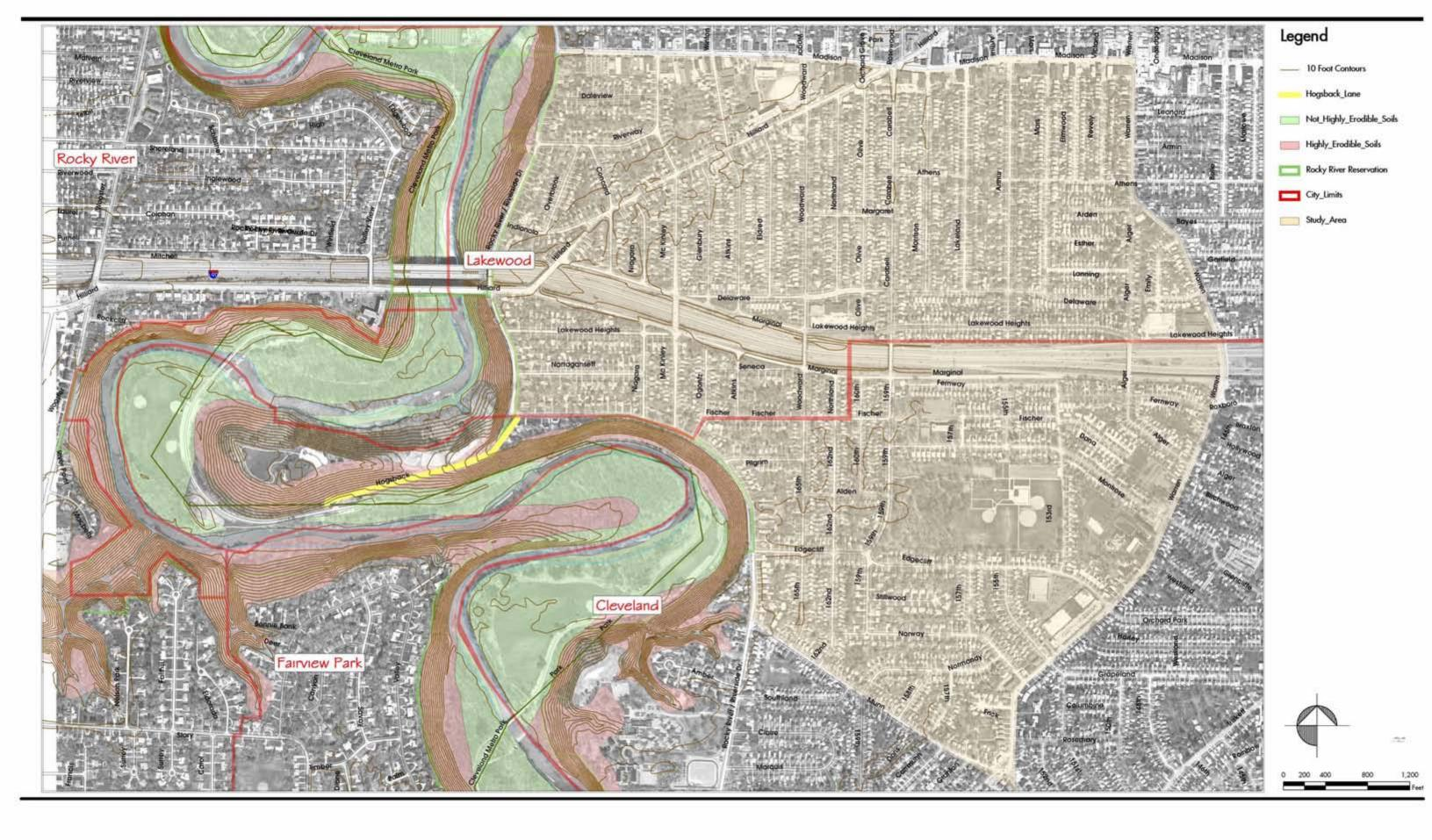


Figure 6

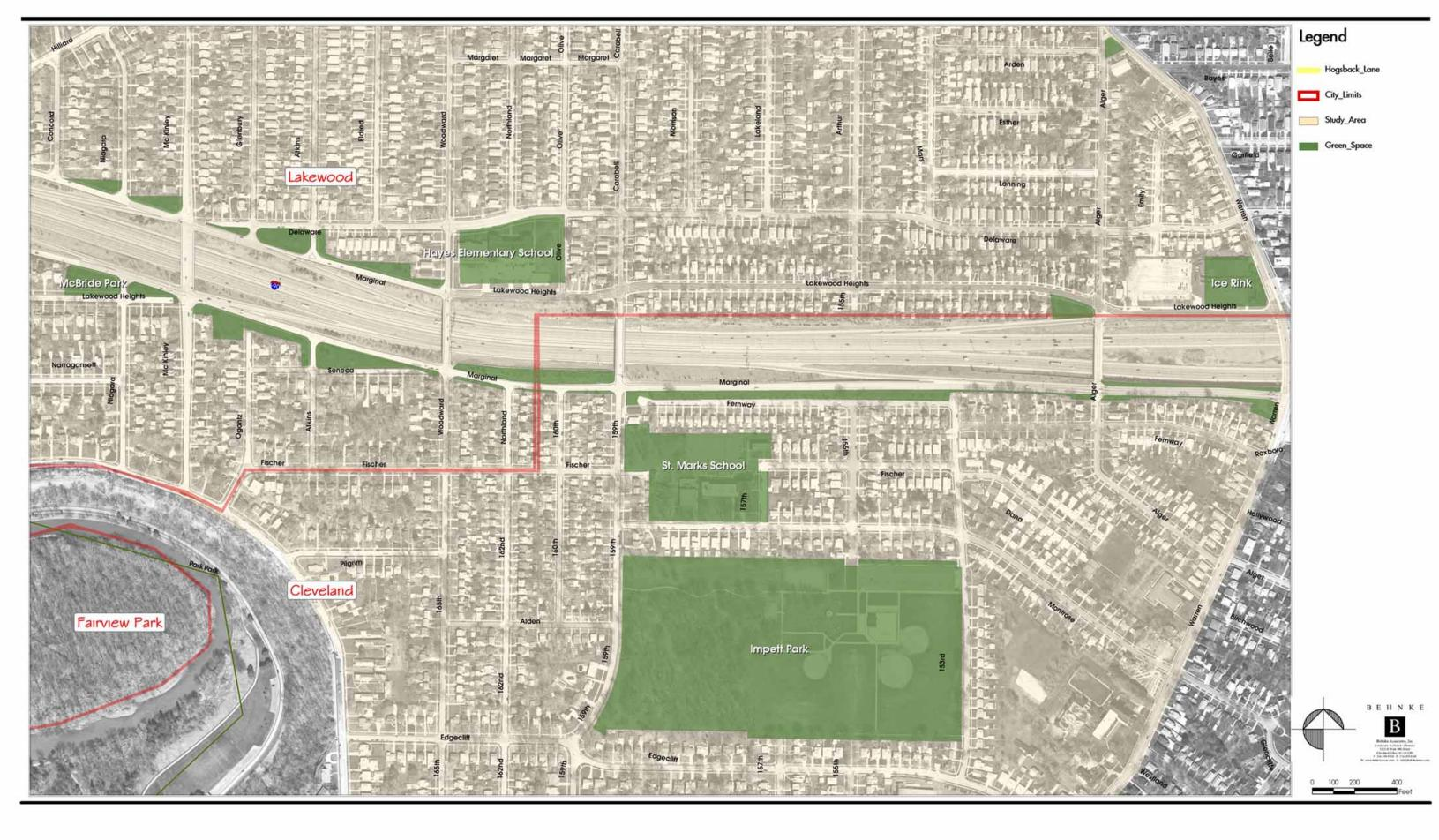
Existing Opportunities



Study Area Average Daily Traffic Counts



Existing Topography & Soils



Existing Green Space "Core"

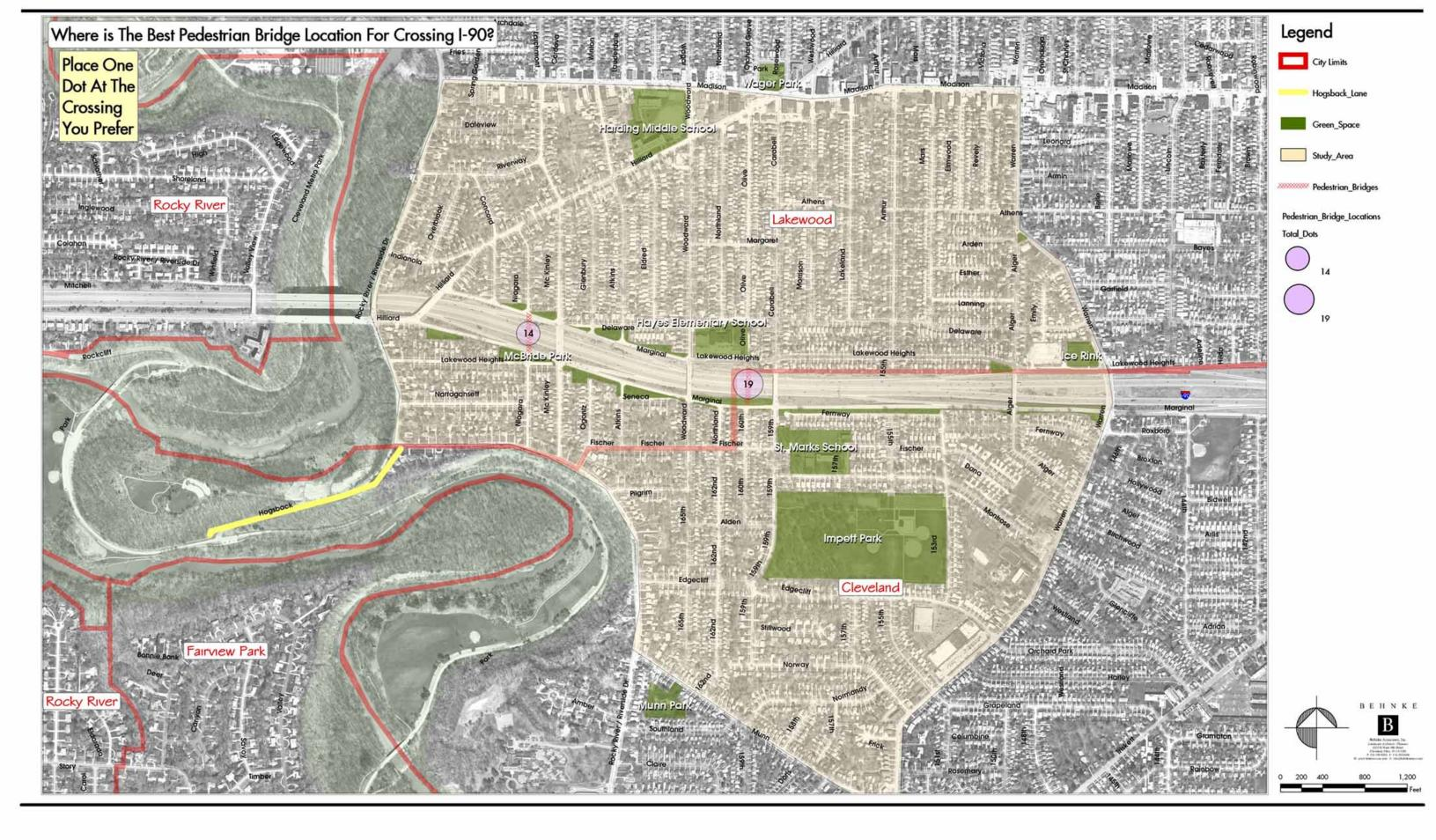
# #	votes	Idea	Pro's	Con's
-	31	Improve intersection at top of Hogsback.	See Recommendations section of report	See Recommendations section
2	17	Enhance existing trails (Sharkey's and Cowpath) into Metropark from Riverside / Rocky River Drive for off-road biking and cross-country running.	 Provides more access to reservation for cross country runners and mountain bikers. Opens up unused area of reservation to users. 	 Steep routes. Requires considerable regrading, stabilization, railings, and maintenance along former path alignment.
3	14	□ Create all-purpose trail on west side of Riverside / Rocky River Drive from Madision to Hogsback with decorative wall / railing.	I Creates separate trail for users, along busy Riverside Drive. Room along most of length to build path outside of existing curb and/or on portion of wide Riverside lane. 	
4	11	Create overlooks along Riverside/Rocky River Drive, for viewing reservation and wildlife.	 Easy to build individual overlooks, as money becomes available. Opens up underutilized views to reservation. Could be done inexpensively. 	□ None
ى ک	7	Build a pedestrian bridge over I-90, between St. Mark's Elementary and Hayes Elementary.	 Provides a safe route for children and families to traverse I-90 to get to their school. Provides a safe route for Hogsback users to traverse I-90. 	□ Costly.
9	9	Riverside / Rocky River Drive, from Munn to Hogsback.	Room to easily add bike lane. Relatively inexpensive.	Potential conflict with cars parked on Riverside.
7	4	□ □ □ □ □ □	 Good stop gap measure to make users on current Hogsback Lane safer. Relatively inexpensive fix. 	A stop gap measure.
ω	ю			 Costly A difficult sell to ODOT and local traffic agencies.
6	2	Dost speed limits on Hogsback.	 Could help slow vehicular traffic. Inexpensive. 	□ None
10	2	rossings onto Riverside/Rocky River Drive.	Provides safer access for residents to get on and off of Riverside/Rocky River.	□ None
1	£	Drovide traffic calming on North and South Marginals		 Some traffic calming methods can be expensive
12	۲	sstrian crossings on existing Woodward/W. 165 th St. & bridges over I-90.		
13	~	Direct people through the "Green Core" (Impett Park, St. Mark's Elementary, and Direct people through the "Green Core" (Impett Park, St. Mark's Elementary) on way to Hogsback.	Maximizes use of existing green spa Provides pleasant, leisurely route to	 Less direct route to Hogsback for many study area residents.
14	~	mpett Park.	Serves the dual purpose of adding s sidewalk, and constructing a segment	 Serves a small portion of the study area.
15	-	Improve crosswalks at key intersections.		Done Done
16	-	Add trash receptacles at key locations.	Inexpensive and easy to do.	None
17	-	Install traffic cameras at key locations.	I Slows traffic at the specific camera location.	Costly
18	-	Clarify who has what right of way on Hogsback with signage	Inexpensive and easy to do.	None
19	-	Drovide access to prairie at bottom of Stichcomb Drive.	 Could be done inexpensively. Opens up under-utilized area. 	
20	0	미 이 이 이 이 이 이 이 이 이 이 이 이 이 이 이 이 이 이	Takes advantage of under-utilized green space. Green strip is contiguous along majority of South Marginal.	 Could be costly. Some areas of the strip get very narrow.
21	0	□ Build a pedestrian bridge over I-90, west of McKinley.	 Provides a safe route for children and families to traverse I-90 to get to their school. Provides a safe route for Hogsback users to traverse I-90. 	 Costly. Location is less logical than between St. Mark's Elementary and Hayes Elementary.
22	0	Provide better handican access ramos on bridges across I-90.	Relatively easy and inexpensive.	Done D

Public Meeting #1 and 2 Ideas (in order of number of votes)

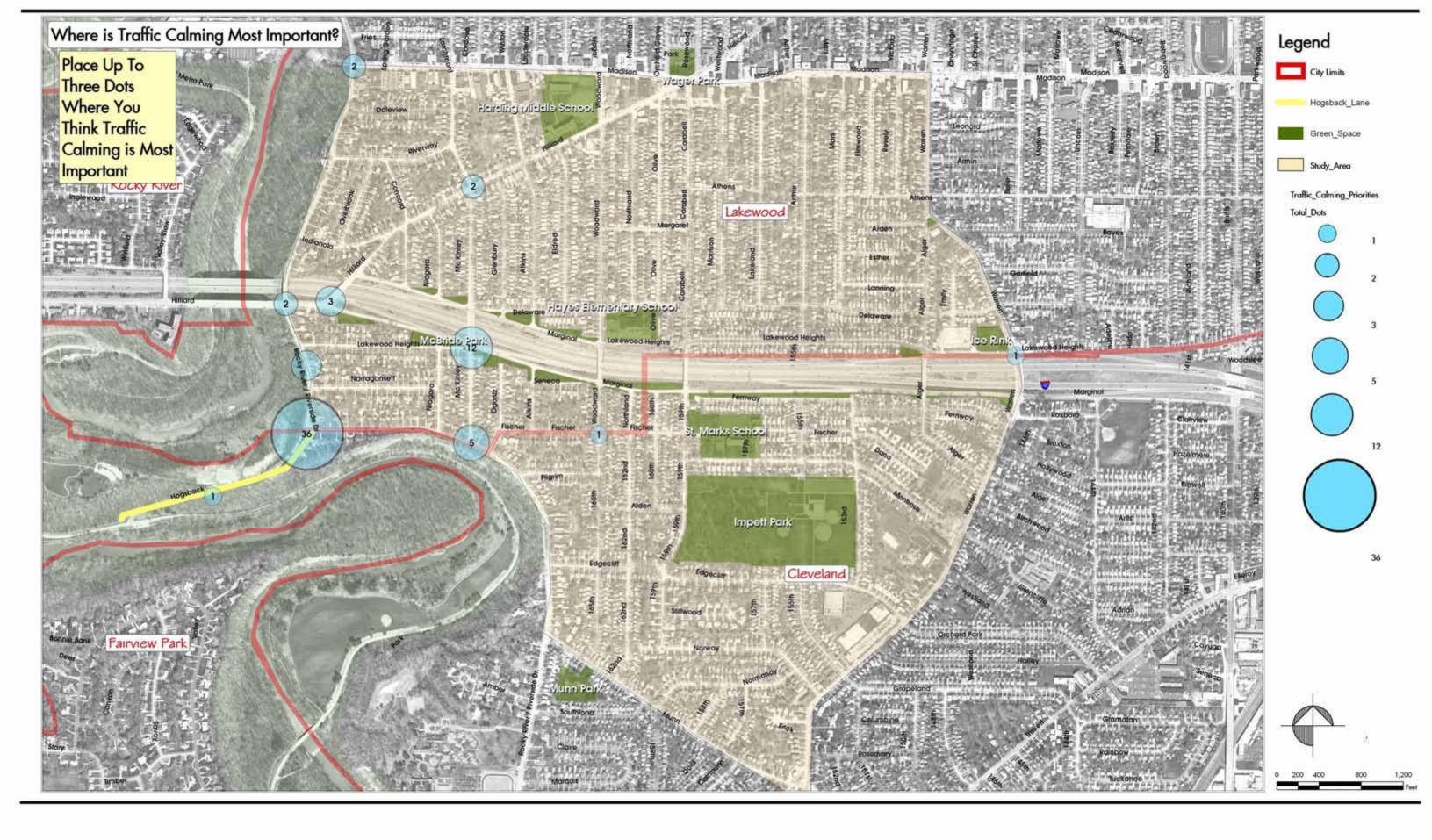
Figure 10



Public's Preference for Existing I-90 Crossings



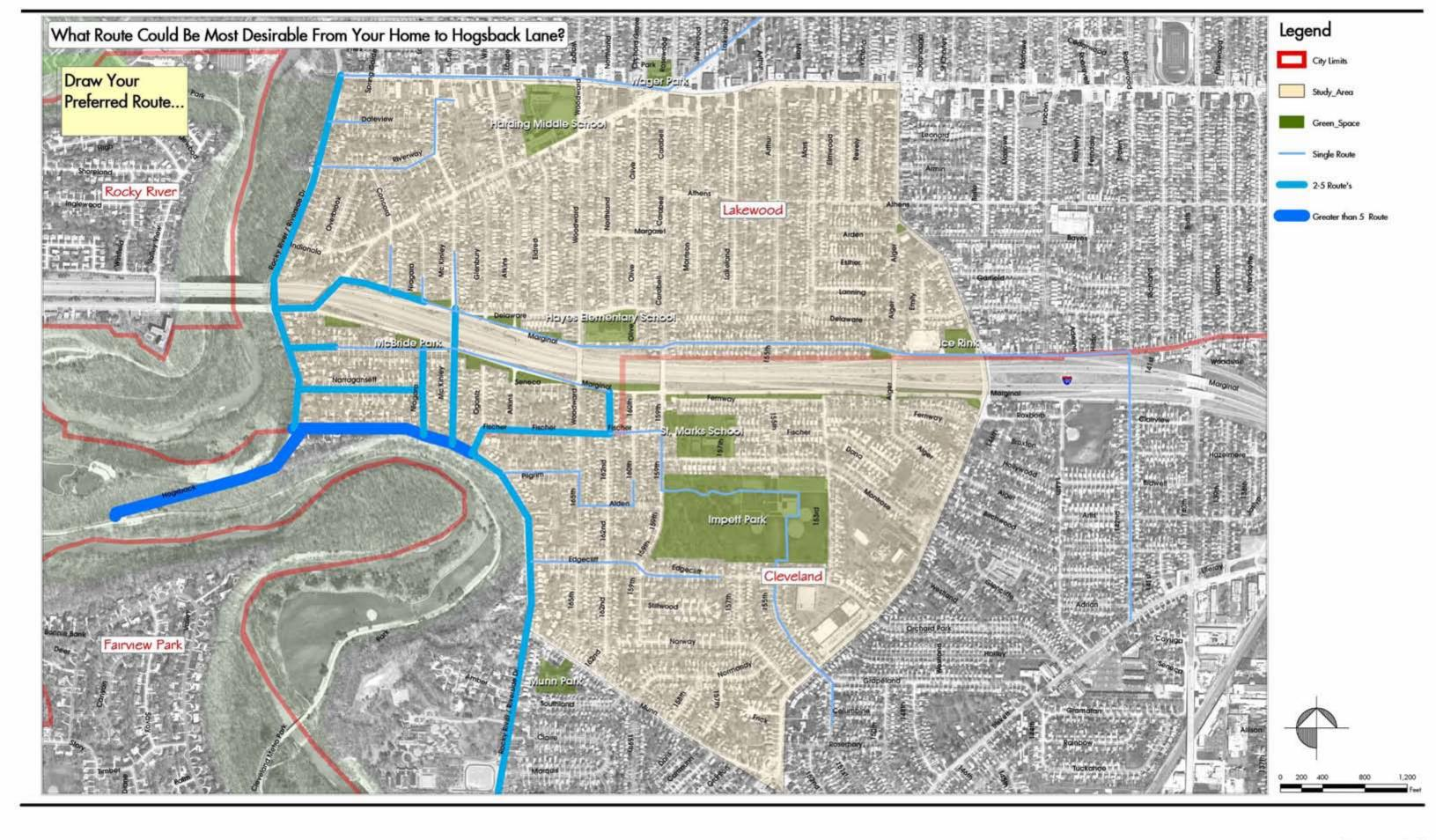
Public Preference for Multi-User Bridge Location



Public's Traffic Calming Priorities



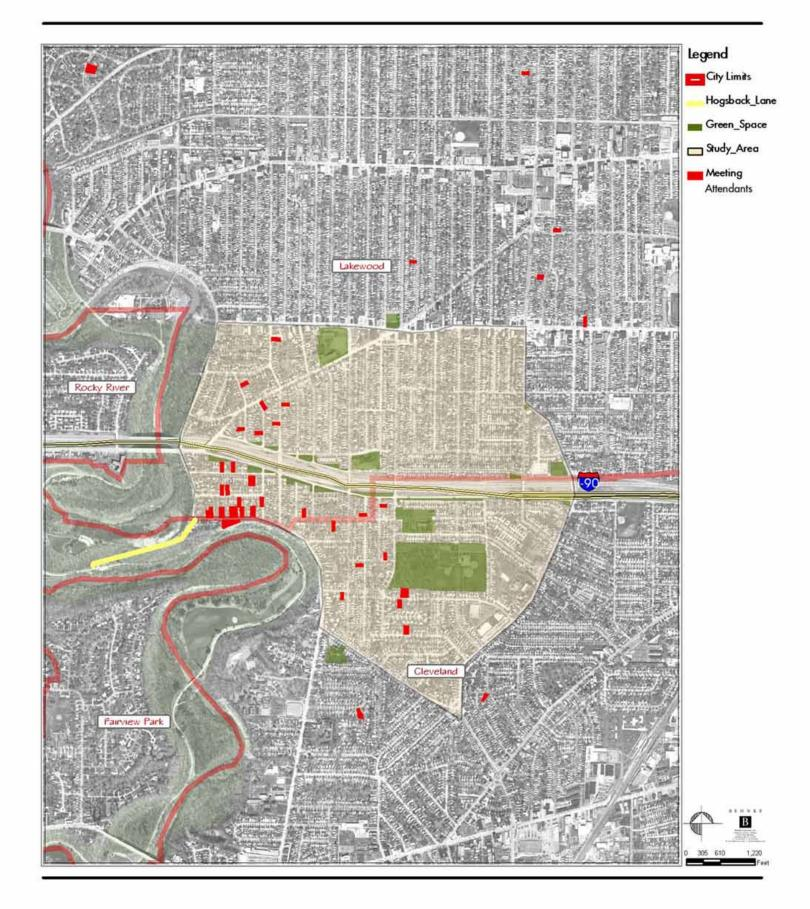
Public's Favorite Destinations



Public's Preferred Routes to Hogsback

<u>Preference</u>	<u>Option</u>
0 VOTES	1. Leave it alone.
15 VOTES	2. Upgrade roadway, widen, and add bike lane.
12 VOTES	3. Upgrade roadway and add all-purpose trail
1 VOTE	4. Upgrade roadway and ban cars.
1 VOTE	5. Upgrade roadway, allow only one-way traffic downhill, and add all-purpose trail.
0 VOTES	6. Upgrade roadway and only allow car access to Stinchcomb monument.

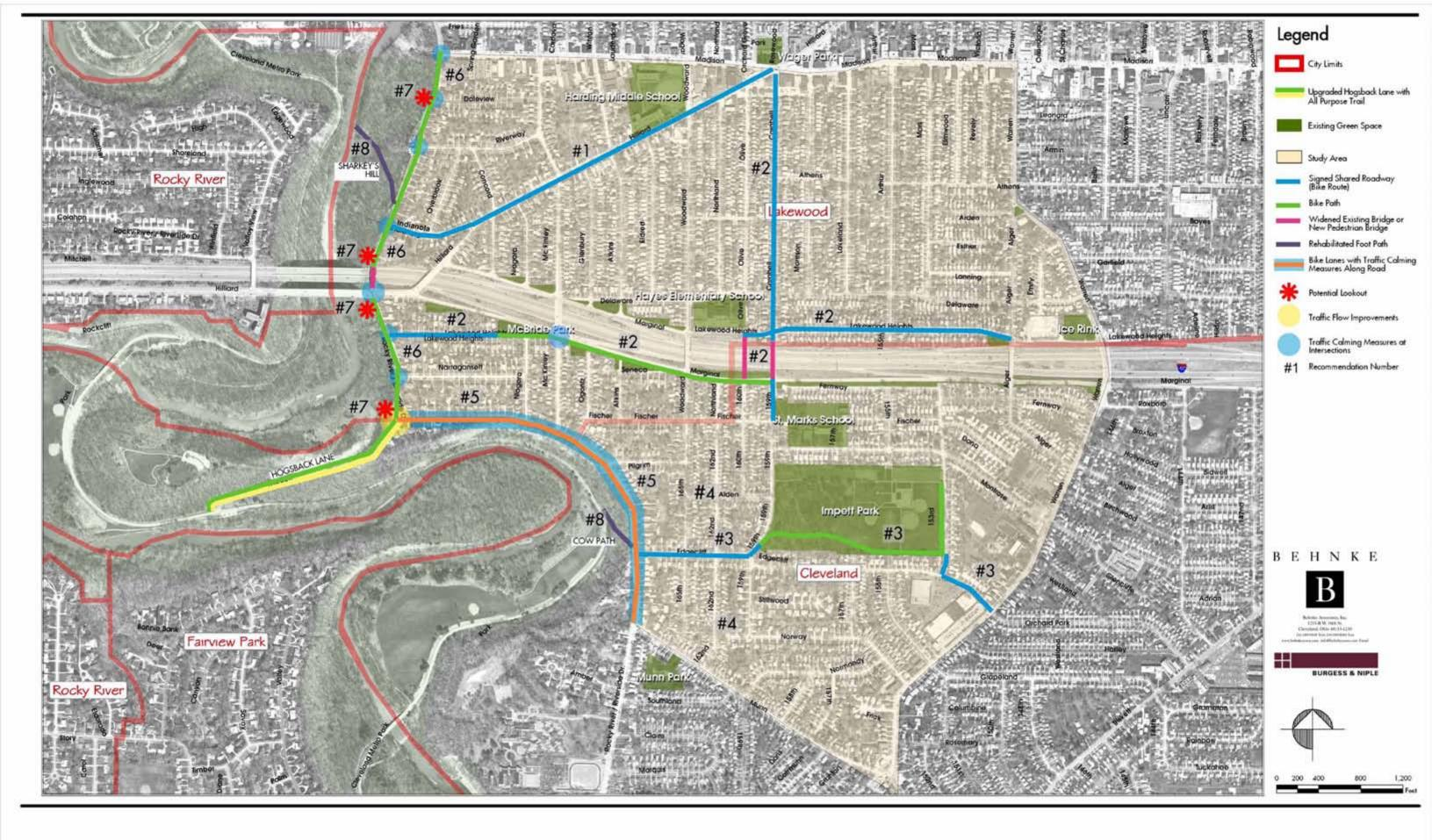
Public's Preference for Hogsback Lane Improvements



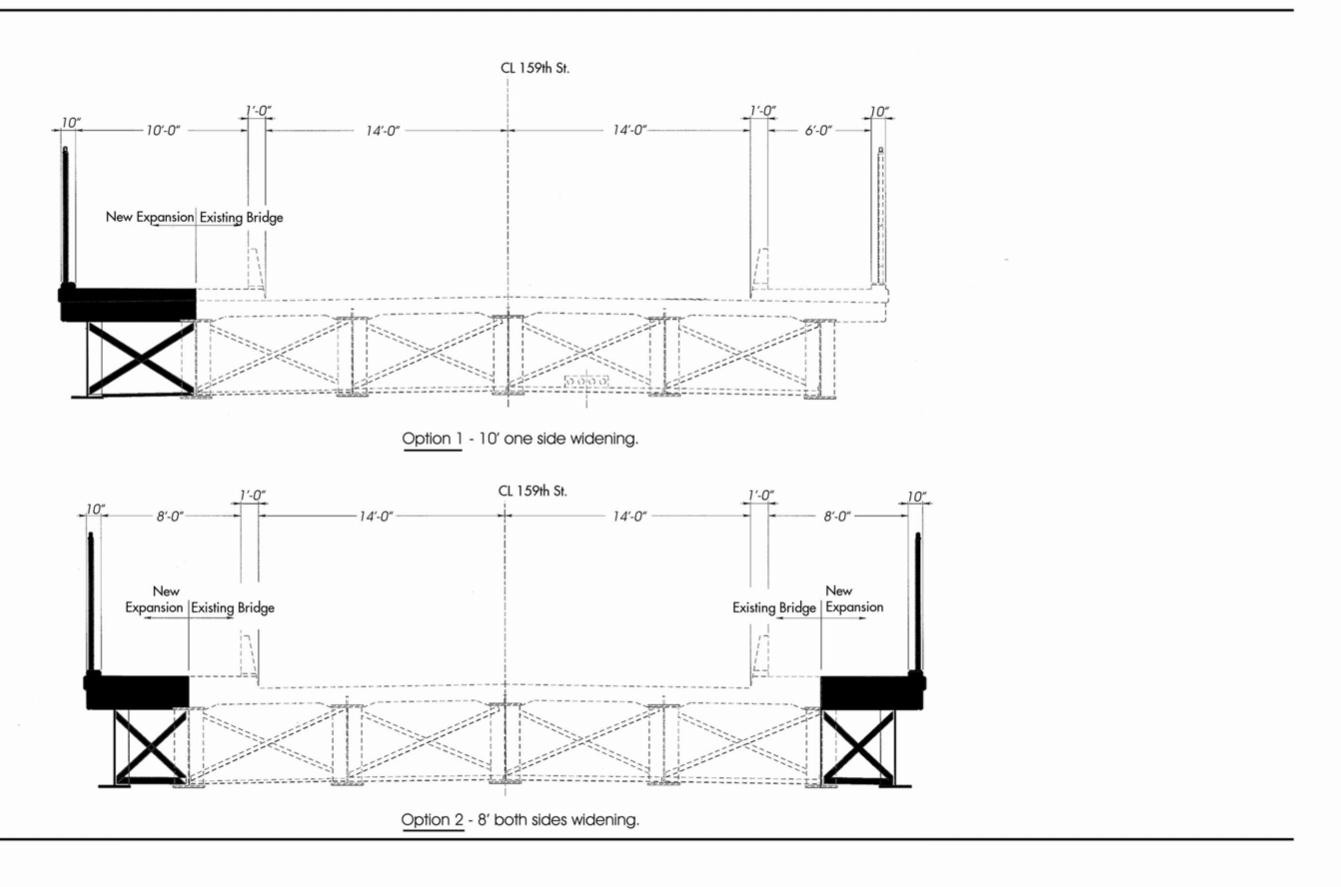
Geographic Distribution of all Public Meeting Participants

#	# Recommendation	Estimated Costs	Costs				
-	1 Signed bike route along Hilliard	1,000	1,000	1.000	1.000	1.000	1.00
2	2 Signed bike routes on Carabel and Lakewood Heights to Riverside	1,000	1,000	1.000	1.000	1.000	1.000
2a		530,000			530.000		
R	Widened 159th St. bridge, Option #2		830,000			830.000	
20	2c On new multi-user bridge			1,230,000			1.230.000
3	3 Signed bike routes on Edgediff and all-purpose traits in Impett Park	25,000	25,000	25,000	25.000	25.000	L
4	4 Southwest residents take local streets to Riverside	0	0	0	0	0	
5	5 Riverside Drive bike tanes	10,000	10.000	10,000	10.000	10.000	10.00
	Riverside Drive (South of Hogsback) traffic calming	75,000	75.000	75,000	75,000	75 000	75 000
9	6 Riverside Drive all-purpose trail	350,000	350,000	350,000	350.000	350,000	350.000
1	Riverside Drive (North of Hogsback) traffic calming and crosswalks	120,000	120,000	120,000	120,000	120.000	120.000
69	Widened Riverside bridge, Op	700.000	700.000	700.000			
ß	Widened Riverside bridge, Option #2				1.000.000	1 000 000	1 000 000
7	7 (2) Overlooks	50,000	50,000	50.000	50.000	50.000	50.000
8	8 Rehabilitate Sharkey's Hill and Cow Path foot traits	35.000	35,000	35.000	35,000	35.000	35.000
6	9 Hogsback improvements	2,000,000	2.000.000	2.000.000	2.000.000	2 000 000	20
10	10 Hogsback/Riverside intersection improvements	400,000	400,000	400,000	400,000	400,000	
	Totals	otais \$4,297,000 \$4,597,000 \$4,997,000 \$4,597,000 \$4,897,000 \$5,297,00	\$4 597,000	S4 997 000	CA 507 000	C4 807 000	EE 207 001

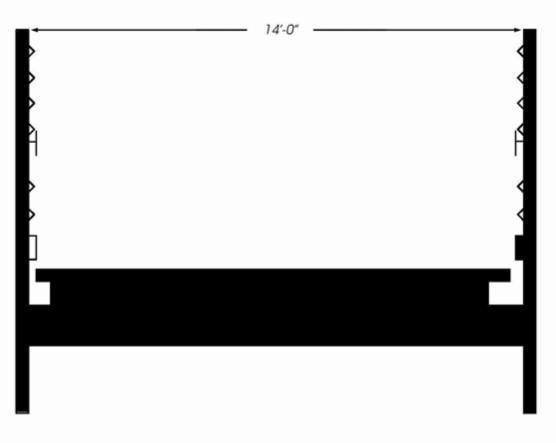
Summary of Recommendations



Hogsback Lane Access Master Plan



W. 159th Street Bridge Widening Options



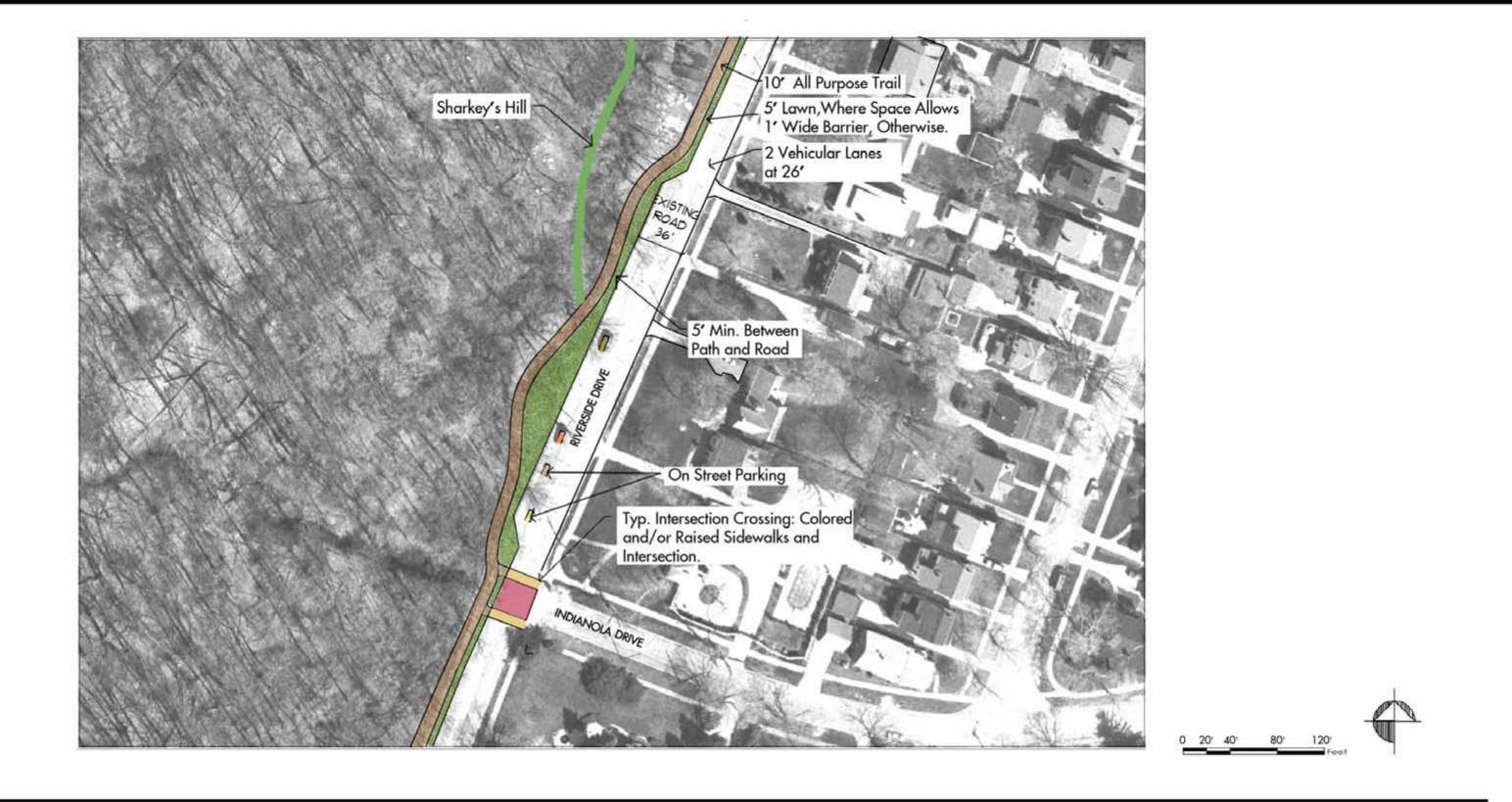
Pre-Engineered Steel Bridge

Figure 21

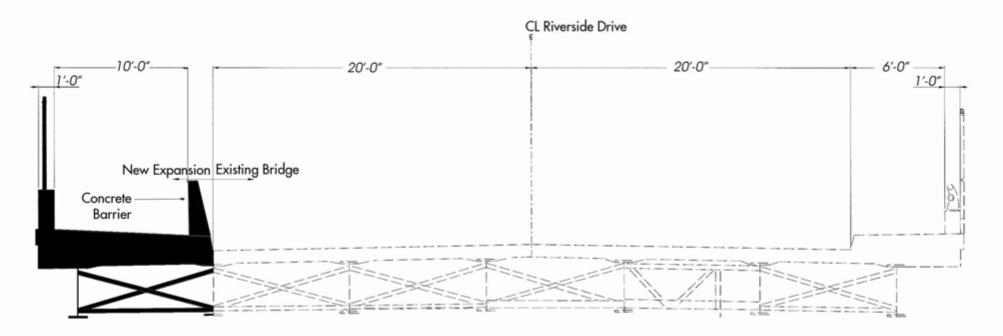
Multi-User Bridge



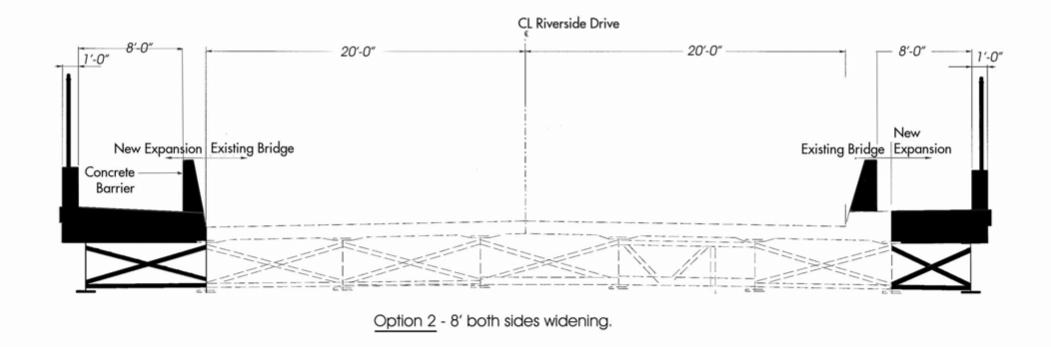
Traffic Calming Examples



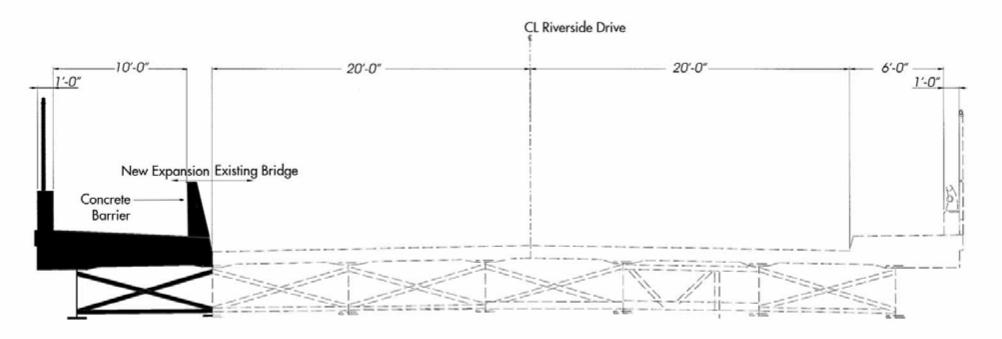
All-Purpose Trail Along Riverside Drive



Option 1 - 10' one side widening.



Riverside Drive Bridge Widening Options



Option 1 - 10' one side widening.

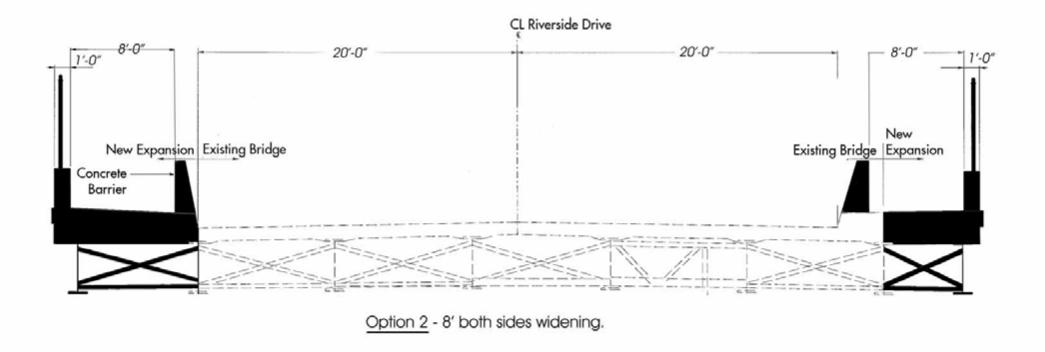


Figure 24

Riverside Drive Bridge Widening Options



Hogsback Lane Improvements, Hogsback Intersection Improvements & Bike Lanes on Riverside Drive