

Friday, March 5, 2021

PLEASE MUTE YOUR MICROPHONE

David Bowen, Commission Chair

Freddy L. Collier Jr., Director

Michael Bosak, Administrator

Preamble

IN COMPLIANCE WITH NOTIFICATION REQUIREMENTS OF OHIO'S OPEN MEETING LAW, UNDER COVID-19 EMERGENCY DECLARATION, NOTICE OF THIS MEETING HAS BEEN PUBLICLY POSTED.

All BOARDS AND COMMISSIONS UNDER THE PURVIEW OF THE CITY PLANNING DEPARTMENT CONDUCTS ITS MEETINGS ACCORDING TO ROBERT'S RULES OF ORDER. ACTIONS DURING THE MEETING WILL BE TAKEN BY VOICE VOTE. ABSTENTIONS FROM ANY VOTE DUE TO A CONFLICT OF INTEREST SHOULD BE STATED FOR THE RECORD PRIOR TO THE TAKING OF ANY VOTE.

IN ORDER TO ENSURE THAT EVERYONE PARTICIPATING IN THE MEETING HAVE THE OPPORTUNITY TO BE HEARD, WE ASK THAT YOU USE THE RAISE HAND FEATURE BEFORE ASKING A QUESTION OR MAKING A COMMENT. THE RAISE HAND FEATURE CAN BE FOUND IN THE PARTICIPANTS PANEL ON THE DESKTOP AND MOBILE VERSION AND ACTIVATED BY CLICKING THE HAND ICON. PLEASE WAIT FOR THE CHAIR OR FACILITATOR TO RECOGNIZE YOU AND BE SURE TO SELECT UNMUTE AND ANNOUNCE YOURSELF BEFORE YOU SPEAK. WHEN FINISHED SPEAKING, PLEASE LOWER YOUR HAND BY CLICKING ON THE RAISE HAND ICON AGAIN AND MUTE YOUR MICROPHONE.

WE WILL ALSO BE UTILIZING THE CHAT FEATURE TO COMMUNICATE WITH PARTICIPANTS. THE CHAT FEATURE CAN BE ACTIVATED BY CLICKING THE CHAT BUTTON LOCATED ON THE BOTTOM OF THE WEBEX SCREEN.



Preamble

ALL MEETING ACTIVITY IS BEING RECORDED VIA THE WEBEX PLATFORM.

THESE PROCEEDINGS ARE ALSO BEING <u>LIVE STREAMED</u> VIA YOUTUBE.

WE HAVE PROVIDED A LINK TO THE MEETING FOR THOSE WHO WISH TO SPEAK ON A PARTICULAR CASE VIA OUR WEBSITE AND EMAIL.

WE HAVE ALSO RECEIVED EMAILS FROM THOSE WHO HAVE PROVIDED WRITTEN COMMENT ON A PARTICULAR MATTER.



Call to Order and Roll Call



Special Presentations – Public Art



Special Presentation

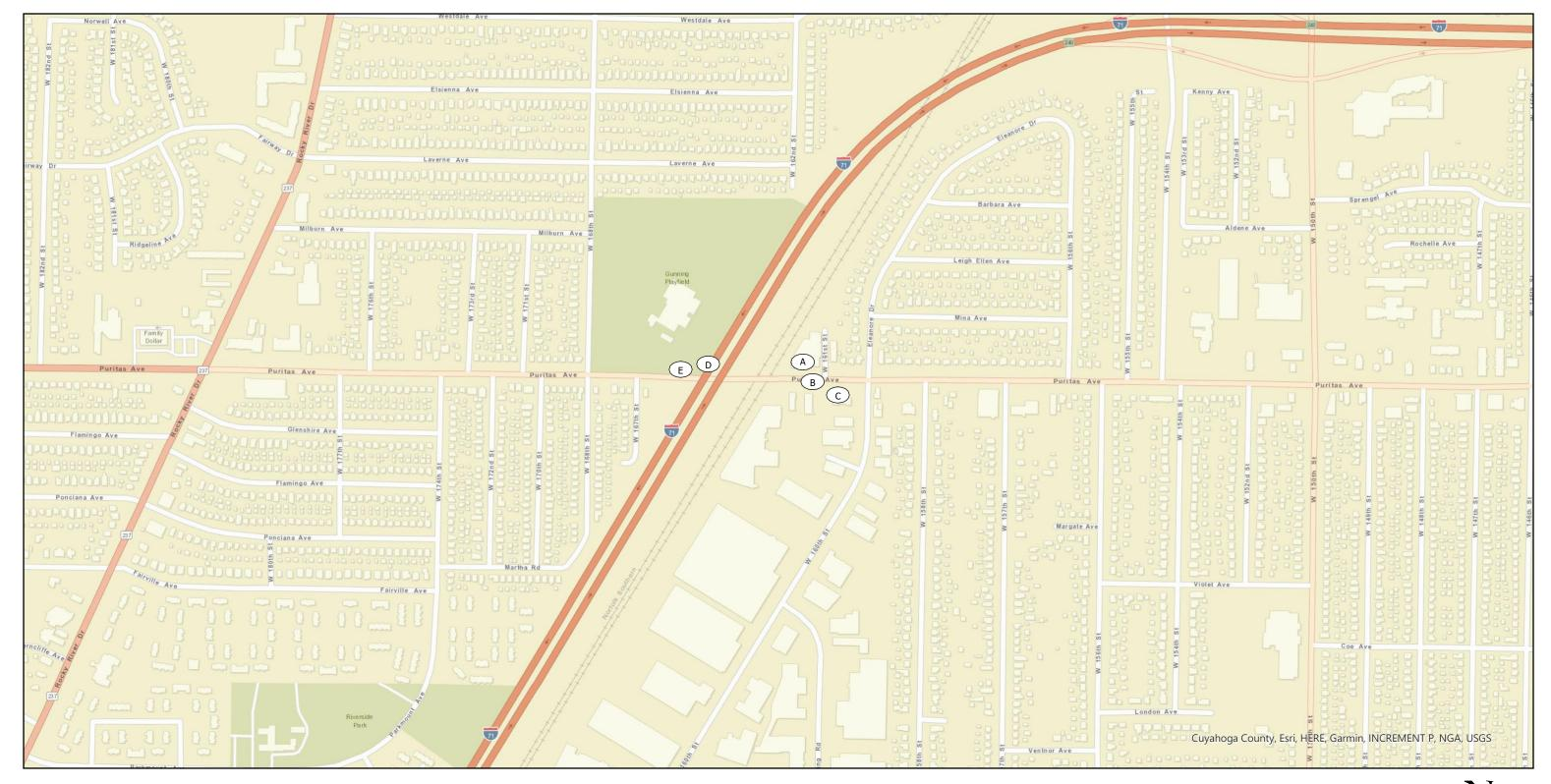
March 5, 2021



More Alike than Different Mural

Location: Retaining wall at north side of Puritas Avenue from W. 161st St. to the bridge

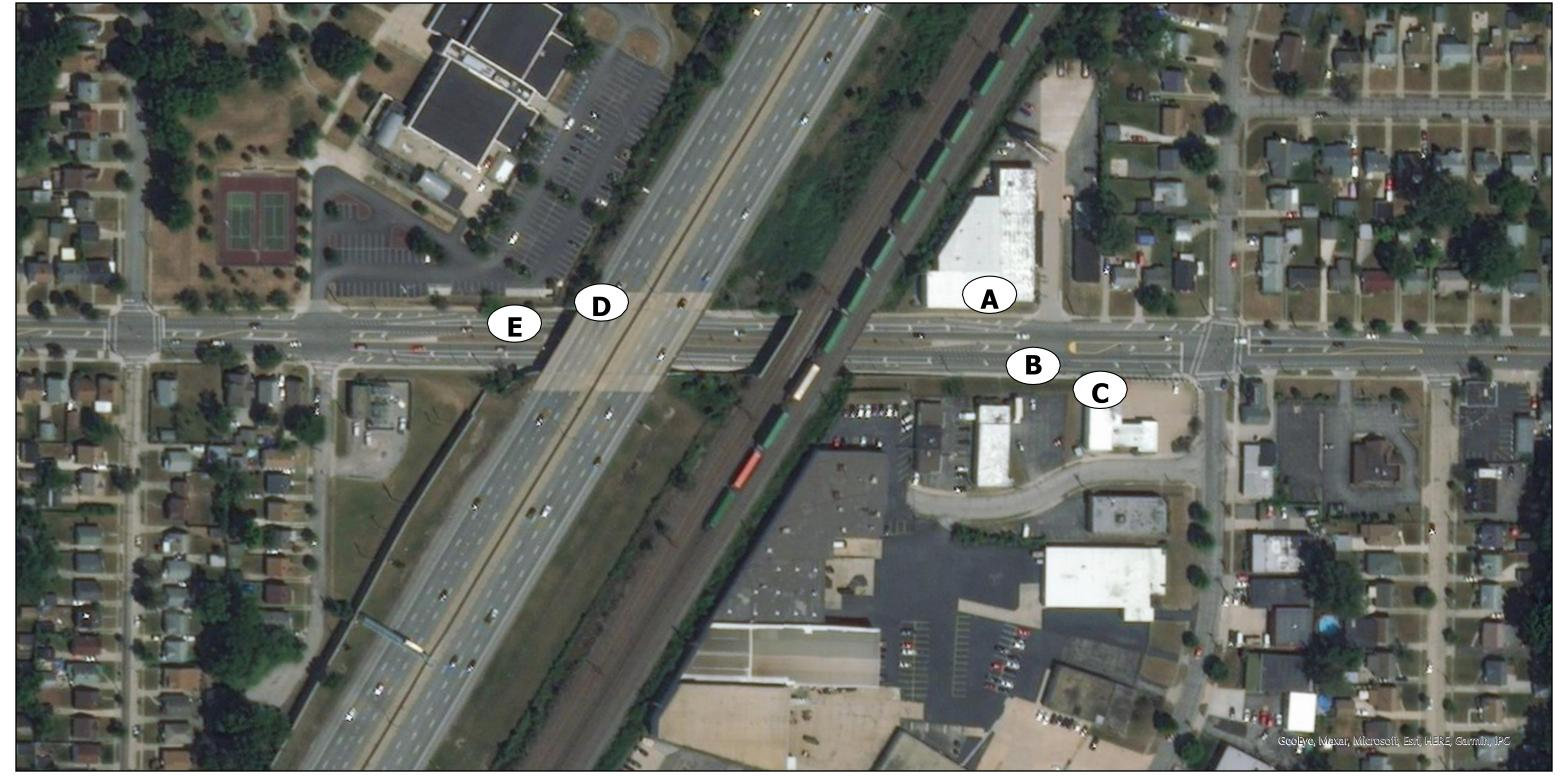
Presenter: Melissa Miller, Bellaire Puritas DC



Puritas Murals Area Map Design Review Submittal Feb 3 2021







Puritas Murals Detail Map Design Review Submittal Feb 3 2021



0 50 100 200 300 400 500 Feet





Puritas Murals - Proposed Location A Design Review Submittal Feb 3 2021





Puritas Murals - Proposed Location A Design Review Submittal Feb 3 2021






Puritas Murals - Proposed Location A Design Review Submittal Feb 3 2021






Puritas Murals - Existing Location B Design Review Submittal Feb 3 2021






Puritas Murals - Existing Location B Design Review Submittal Feb 3 2021





Puritas Murals - Existing Location B Design Review Submittal Feb 3 2021





Puritas Murals - Existing Location C Design Review Submittal Feb 3 2021





Puritas Murals - Existing Location D Design Review Submittal Feb 3 2021





Puritas Murals - Context E Design Review Submittal Feb 3 2021





Proposed Mural – "More Alike Than Different"









Proposed Mural – "More Alike Than Different"





Proposed Mural – "More Alike Than Different"





Garrett Weider – Previous Work









Garrett Weider – Previous Work Design Review Submittal Feb 3 2021



Zoning Map Amendments



Zoning Map Amendments

COLLIER JR. BU

March 5, 2021

Ordinance No. xxx-2021(Ward 12/Councilmember Brancatelli): Changing the Use, Area & Height Districts of parcels of land north and south of Harvard Avenue between slightly west of East 71st Street to Ottawa Road and east and west of East 71st Street between Indiana Avenue and Clement Avenue.



Purpose of Rezoning

- To remove legacy industrial zoning and general retail designations to align more with the Citywide 2020 Plan & other neighborhood plans
 - To consolidate hodgepodge of zoning districts (General & Semi Industry, Retail, Residential)
 - ❖ To ensure that future development is consistent with residential/retail nature of this area of Harvard Avenue and that infill development within the neighborhood core – is considerate of nearby residential uses

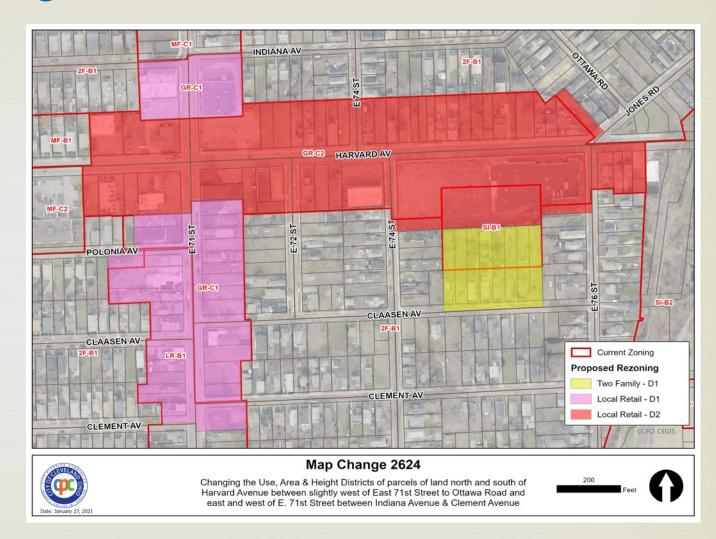
Current Zoning & Permitted Uses

Local Retail Business: Residential uses, food stores, variety stores, shoe stores, drugstores, eating places, professional offices, and other retail uses that serve the neighborhood (§343.01)

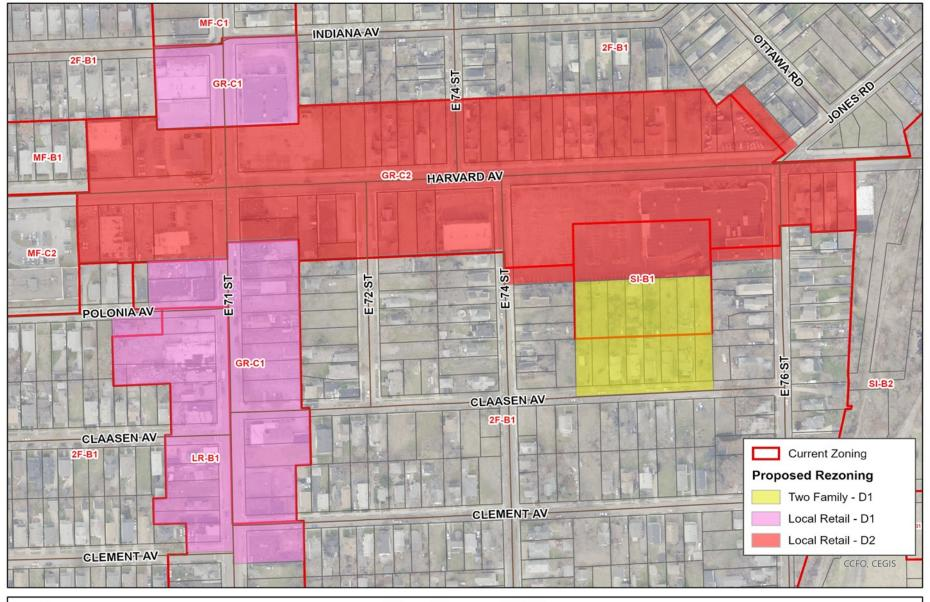
General Retail Business: Residential uses, retail stores, department stores, funeral parlors, new and used car lots, gas stations, office buildings, hotels and motels, banks, gamerooms and other similar uses (§343.11)

General Industry Use Districts: All uses permitted in Semi-Industry district, plus open yard storage of second hand lumber or other used building material, junk, paper, rags, also the operation of wrecking or dismantling motor vehicles, or the storage of motor vehicles.

Accessory uses permitted included asphalt or tar, carbon, coke, coal, gas creosote, oil cloth or linoleum, rubber, etc. manufacturing (§345.04)



Semi-Industry Use Districts: Warehouses, auto repair garages, cold storage plants, garment factories, newspaper plants, trucking terminals, breweries, and other light manufacturing uses (§345.03)






Map Change 2624

Changing the Use, Area & Height Districts of parcels of land north and south of Harvard Avenue between slightly west of East 71st Street to Ottawa Road and east and west of E. 71st Street between Indiana Avenue & Clement Avenue












Two-Family Residential – D1: To align with existing land use, secure property owners' assets and to ensure future development is infill housing.

Local Retail – D1: To align existing uses & businesses with neighborhood plan, while promoting more neighborhood-oriented infill businesses

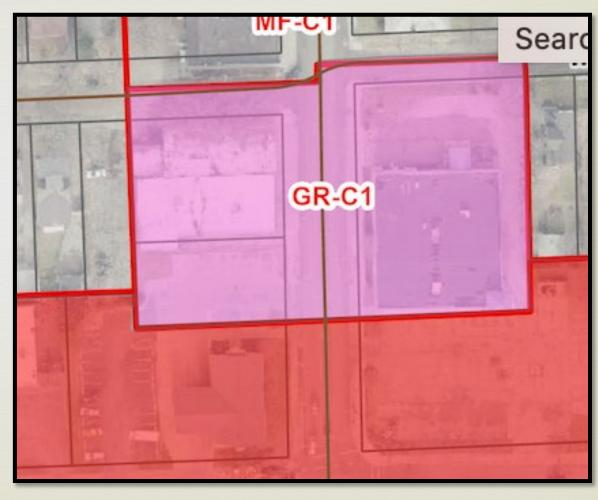






Local Retail – D1: To align existing uses & businesses with neighborhood plan, while promoting more neighborhood-oriented infill businesses







Local Retail – D2: To align the zoning with current structures and land uses and to ensure future development is consistent with neighborhood character.

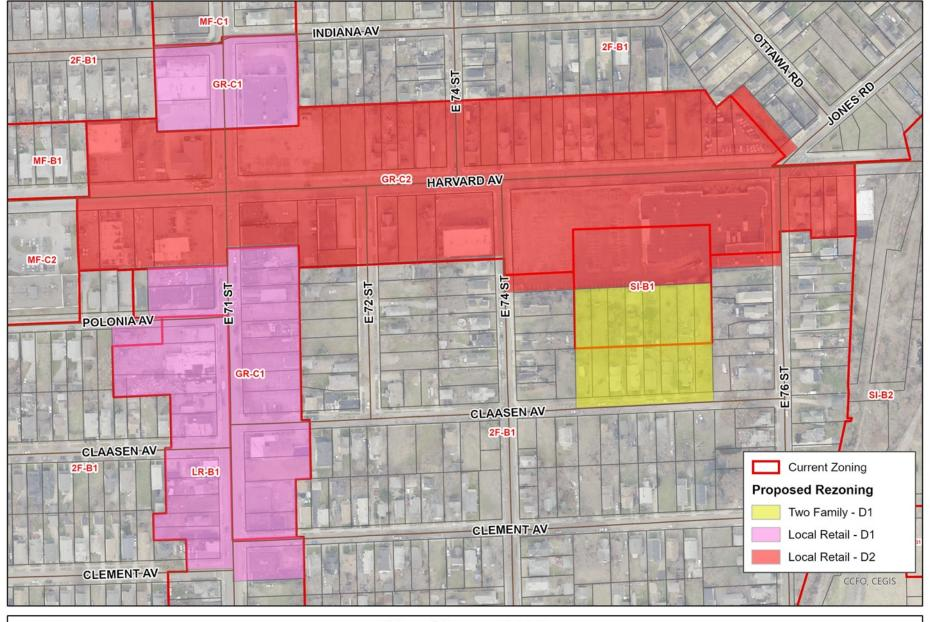


Local Retail – D2: To align the zoning with current structures and land uses and to ensure future development is consistent with neighborhood character.











Map Change 2624

Changing the Use, Area & Height Districts of parcels of land north and south of Harvard Avenue between slightly west of East 71st Street to Ottawa Road and east and west of E. 71st Street between Indiana Avenue & Clement Avenue





Zoning Map Amendments

March 5, 2021

Ordinance No. xxx-2021(Ward 12/Councilmember Brancatelli): Changing the Use, Area and Height Districts of parcels of land west of Pennsylvania Rail Road and north and south of Harvard Avenue between East 76th Street and the Pennsylvania Rail Road.



Purpose of Rezoning

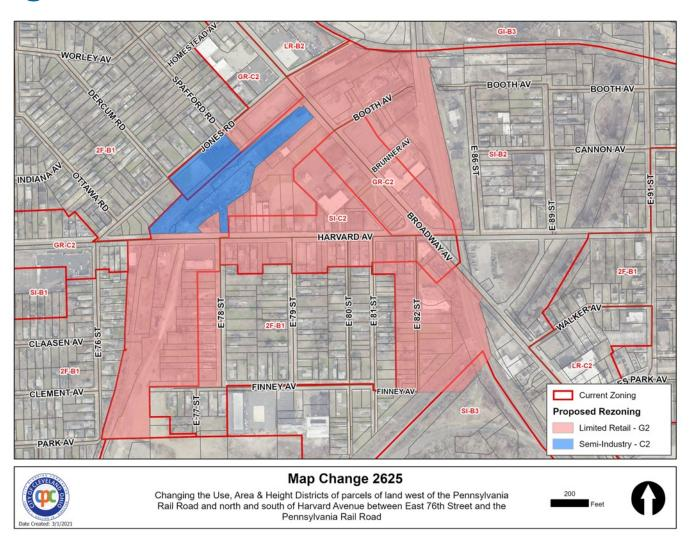
- To remove legacy industrial zoning and general retail designations to align more with the Citywide 2020 Plan & other neighborhood plans
 - To consolidate hodgepodge of zoning districts (General & Semi Industry, Retail, Residential)
 - ❖ To ensure that future development is consistent with residential/retail nature of this area of Harvard Avenue and that infill development within the neighborhood core – is considerate of nearby residential uses

Current Zoning & Permitted Uses

General Retail Business: Residential uses, retail stores, department stores, funeral parlors, new and used car lots, gas stations, office buildings, hotels and motels, banks, game-rooms and other similar uses (§343.11)

General Industry Use Districts: All uses permitted in Semi-Industry district, plus open yard storage of second-hand lumber or other used building material, junk, paper, rags, also the operation of wrecking or dismantling motor vehicles, or the storage of motor vehicles.

Accessory uses permitted included asphalt or tar, carbon, coke, coal, gas creosote, oil cloth or linoleum, rubber, etc. manufacturing (§345.04)



Semi-Industry Use Districts: Warehouses, auto repair garages, cold storage plants, garment factories, newspaper plants, trucking terminals, breweries, and other light manufacturing uses (§345.03)










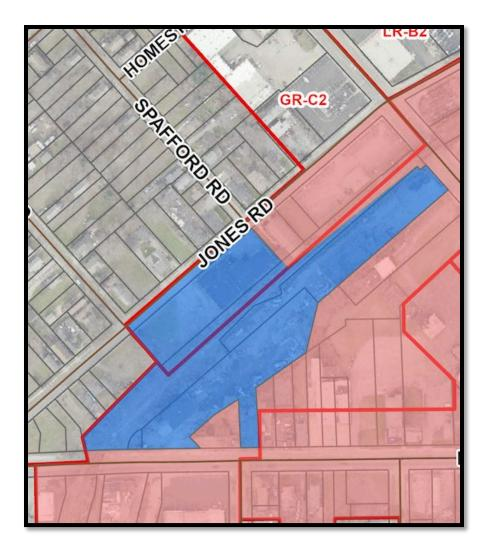
Limited Retail Business – G2: To align legacy Industrial Zoning with future land use, and to allow for the existing business to continue as usual, while preparing for the future to potentially be adapted into a neighborhood makers space








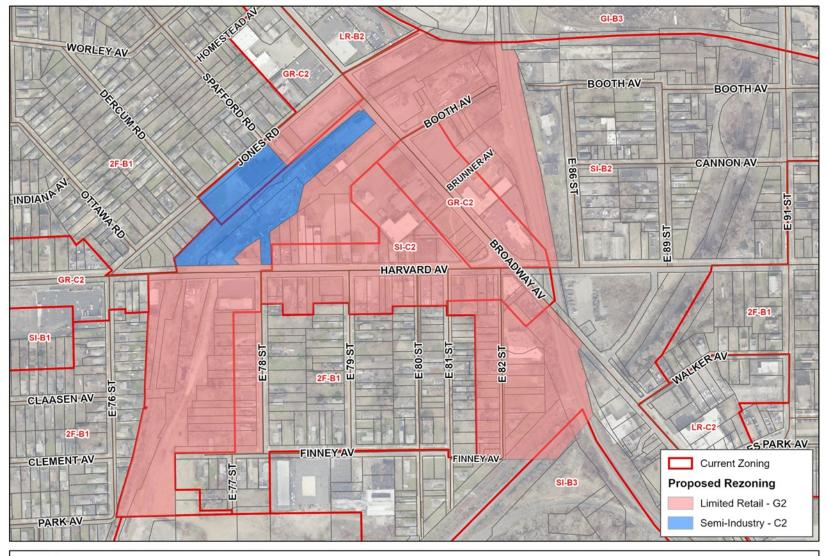
Limited Retail Business – G2: To align legacy Industrial Zoning with future land use, and to allow for the existing business to continue as usual, while preparing for the future to potentially be adapted into a neighborhood makers space







Semi-Industry – C2: To align legacy industrial use to allow for the existing business to continue as usual, while ensuring future development meets the neighborhood needs





Map Change 2625

Changing the Use, Area & Height Districts of parcels of land west of the Pennsylvania Rail Road and north and south of Harvard Avenue between East 76th Street and the Pennsylvania Rail Road





Zoning Map Amendments

1

March 5, 2021

Ordinance No. xxx-2021(Ward 7/Councilmember B. Jones): Establishing a 7 Foot Specific Mapped Setback along the west side of East 90th Street from Chester Avenue extending north to the southern property line of Permanent Parcel Number 119-09-036.



Establishing a seven (7) foot Specific Mapped Setback along west side of East 90th Street from Chester Avenue extending north to the southern property line of PPN 119-09-036.

<u>Purpose</u>

To ensure that the LDA/Inspiron multi-family housing project that has been approved by CPC previously can move forward to offer new, diverse housing typologies within our community.



Residential Setbacks

Residential Yard (Setback) Requirements

Side & Rear Setbacks for Detached Accessory Buildings Rear Yard Setback Setback between Main **Building and Detached** Accessory use Side Yard Setback Side Yard Setback ____ **Property Line** Front Yard Setback -

Front Yard Req = 15 % of Avg Depth of Lot

Front, Rear & Side
Yard Setbacks
Required for all
Main Buildings in
Residential
Districts



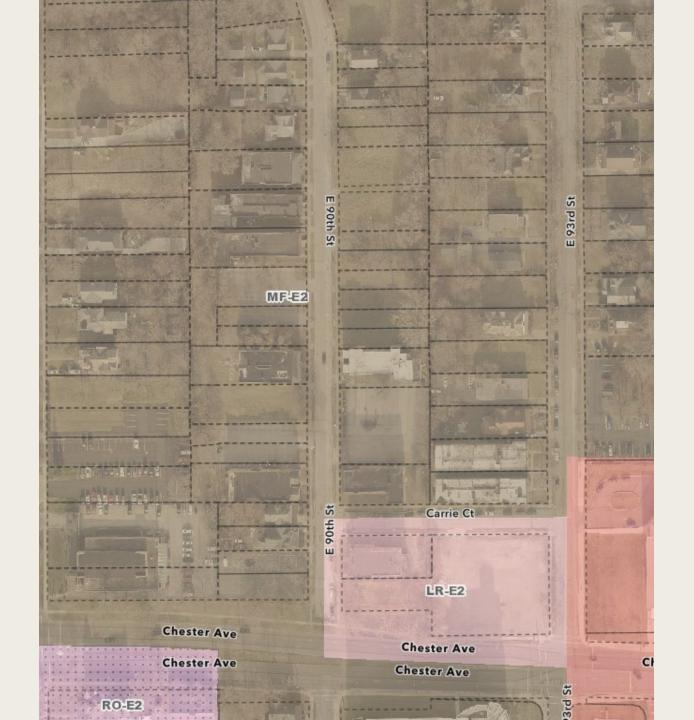
Mapped Setbacks

A required front yard space in which no structures may be located, except where specifically allowed by Cleveland Zoning Code

Indicated on
Building Zone Maps
of the City as from
either the property
line or the street
centerline

Take precedence over all other setback regulations Can only be changed with legislation



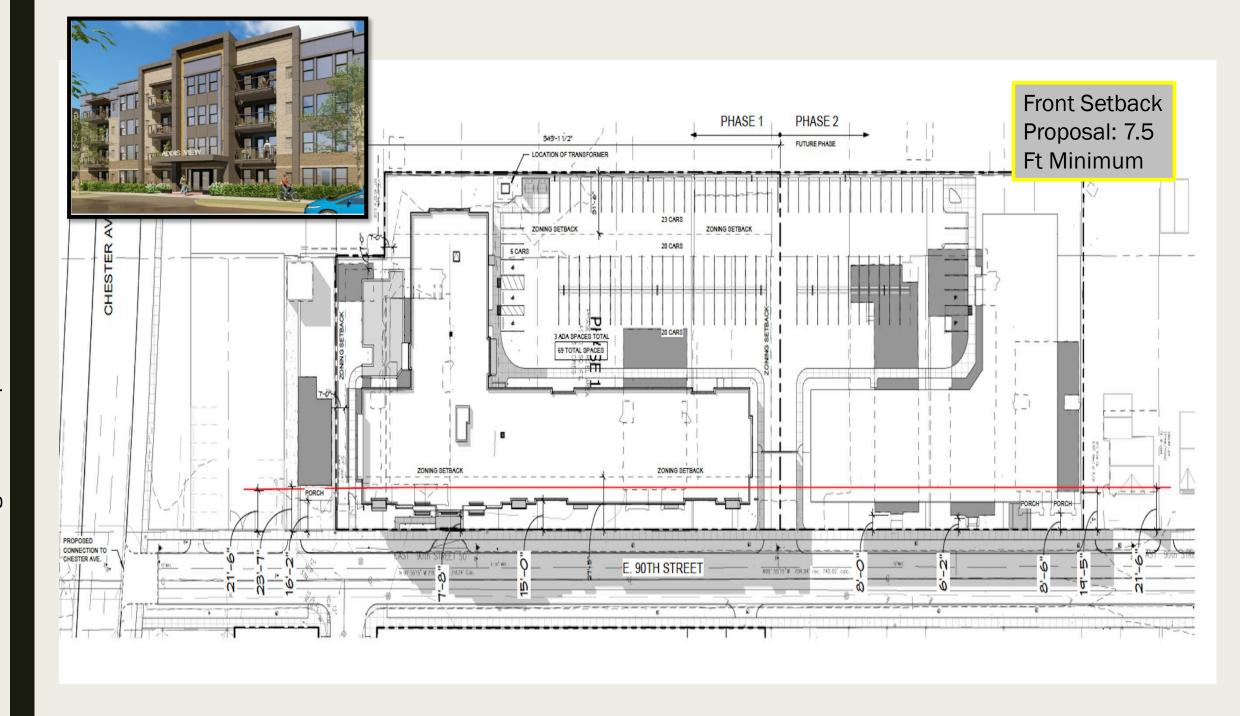







Establishing a 7 Foot Specific Mapped Setback along the West Side of East 90th Street from Chester Avenue extending north to the southern property line of Permanent Parcel Number 119-09-036











Parcel Depth = 181.5 ft 15% = 27.5 ft required Average Front Yard Setback = 22.6 ft to 34.2 ft







Establishing a 7 Foot Specific Mapped Setback along the West Side of East 90th Street from Chester Avenue extending north to the southern property line of Permanent Parcel Number 119-09-036



Cleveland City Planning Commission

Appeal of a Decision by the Planning Commission



Appeal of a Decision by the Planning Commission

EVELANDO OF A STATE OF THE STAT

March 5, 2021

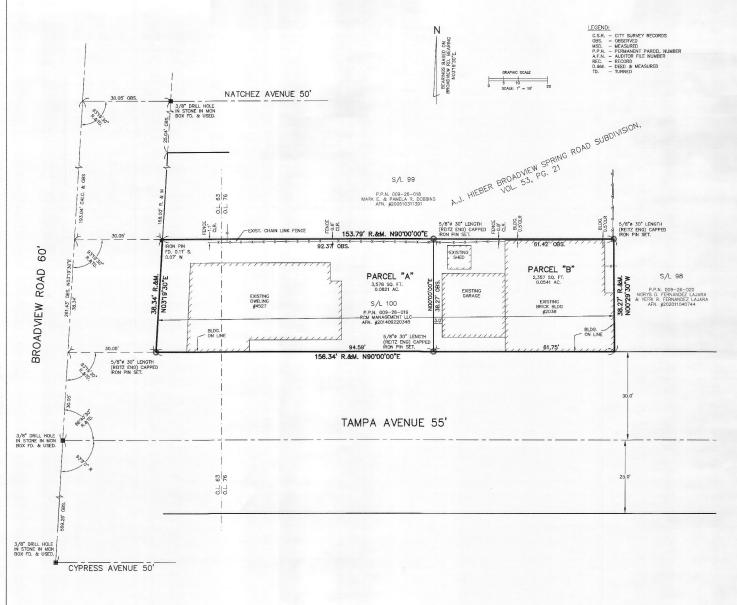
Proposed Lot Split for PPN# 009-26-019

Project Address: 4527 Broadview Road

Presenter: Anthony Brancatelli, Councilmember, Ward 12

Proposed Lot Split for PPN# 009-26-019 4527 Broadview Road

CPC February 19, 2021



4527 BROADVIEW ROAD LOT SPLIT

BEING ALL OF SUBLOT NO. 100, IN A.J. HIEBER BROADWEW SPRING ROAD SUBDIVISION, AS SHOWN BY THE PLAT RECORDED IN VOL. 53, PG. 21 (CCMR), ALL PART OF ORIGINAL BROOKLYN TOWNSHIP LOT NO, 63 & 76, NOW IN THE CITY OF CLEVELAND, COUNTY OF CUYAHOCA AND STATE OF OHIO. DIMENSIONS SHOWN HEREON ARE EXPRESSED IN FEET AND DECIMAL PARTS THEREOF, PERMANENT MOUNENTS WERE FOUND OR 5/5° 20° LENGTH CAPPED (RETLE ENG) IRON PINS SET AT ALL POINTS INDICATED, BEARINGS ARE BASED ON BROADVIEW BEARING MOST BOOKED, AND ARE USED TO DENOTE ANGLES ONLY, ALL OF WHICH WE CERTIFY TO BE

THE HENRY G. REITZ ENGINEERING COMPANY 4214 ROCKY RIVER DRIVE, CLEVELAND, OH. 44135 PH: (216) 251-3033 EMAIL REITZGREITZENG.COM

CERTIFICATE
THIS PLAT WAS PREPARED FROM A FIELD SURVEY DONE UNDER MY DIRECTION AND
COMPORMS TO THE MINIMUM STANDARDS FOR BOUNDARY SURVEYS IN THE STATE
OF CHIO (OAC 4733—37). ALL IRON PINS SET BEAR CAPS NISCHBED (REITZ ENG)
BEARMONS SHOWN HEREON ARE TO AN ASSULED MERIOUN AND ARE INTENDED
TO BENOTE ANGLES ONLY. DISTANCES ARE GYON IN FEET AND DECIMAL PARTS
THEREOF. ALL OF WHICH I ADNOWLEDGE TO BE COMPRECT.

STUART W. SAYLER, REG. SURVEYON NO. 5-8028 DATE 02/04/21

FREDDY COLLIER, PLANNING COMMISSIONER

CONSOLIDATION OF THE	SAME.		
RCM MANAGEMENT	, LLC.	PRINT NAME	PRINT TITL
NOTARY: STATE OF OHIO COUNTY OF CUYAHOGA			
NAMED OWNER WHO AC OWN FREE ACT AND DE	EKNOWLEDGED 1	O FOR SAID COUNTY AND STATE HAT HE DID SIGN THE FOREGOIN	IG INSTRUMENT AND THAT IT W.
		TO SET MY HAND AND OFFICIAL HO THIS DAY OF	
NOTARY PUBLIC		MA THE PROPERTY AND ASSESSMENT OF THE PROPERTY ASSESSMENT OF THE PROPERT	
MY COMMISSION EXPIR	ES		
APPROVALS: THIS PLAT AND CONSOL CITY OF CLEVELAND, OR	JDATION IS ACI	CEPTED AND APPROVED BY THE	PLATTING COMMISSIONER OF TH
THIS DAY OF _	2	0	
RICHARD SWITALSKI.	DI LETTING COL		



Cuyahoga County GIS Viewer





Date Created: 2/3/2021

Legend

■ Municipalities

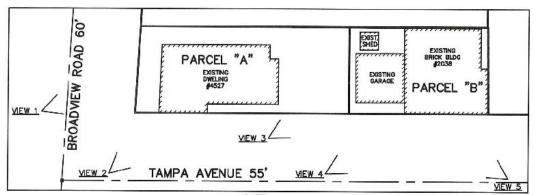
100 0 50 100 Feet

WGS_1984_Web_Mercator_Auxiliary_Sphere

This map is a user generated static output from an Internet mapping site and is for reference only. Data layers that appear on this map may or may not be accurate, current, or otherwise reliable.

THIS MAP IS NOT TO BE USED FOR NAVIGATION





SITE




VIEW 1



VIEW 2

SHEET 1 OF 2 #4527 BROADVIEW RD.







Cleveland City Planning Commission

Planned Unit Development





NOTHING SCHEDULED TODAY

Cleveland City Planning Commission

Telecommunication Towers



March 5, 2021



NOTHING SCHEDULED TODAY

Cleveland City Planning Commission

New Townhouse Development In a 2-Family District



March 5, 2021

NOTHING SCHEDULED TODAY

Cleveland City Planning Commission

Lot Consolidation / Splits



Lot Consolidation / Split

March 5, 2021



For PPN#s 007-07-155


Project Address: 3525 Siam Avenue

Project Representative: Byron Buonamici, Cleveland Bricks

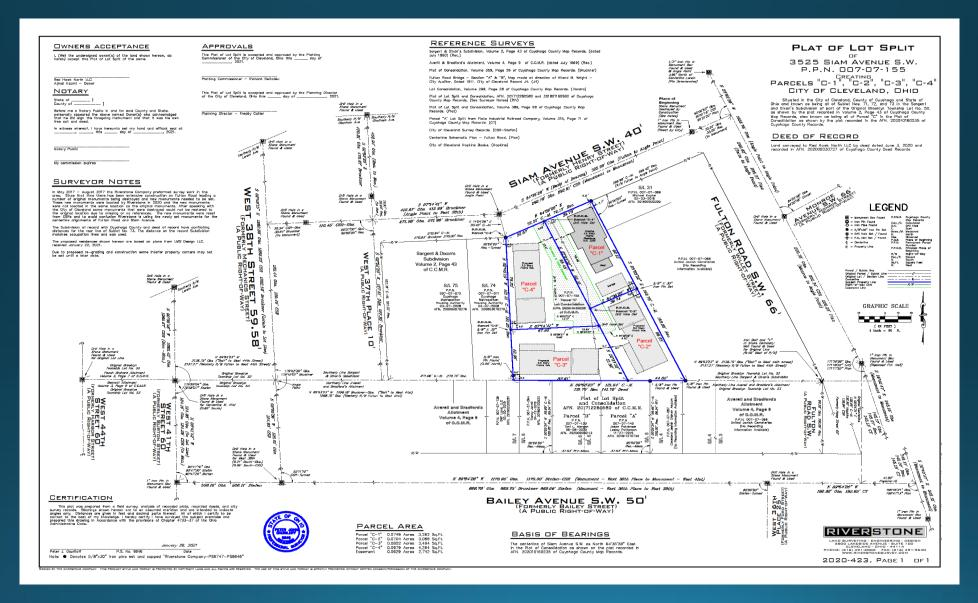
Note: this project was Tabled by the Planning Commission on February 19, 2021.

4 Parcel Subdivision

3525 Siam Avenue

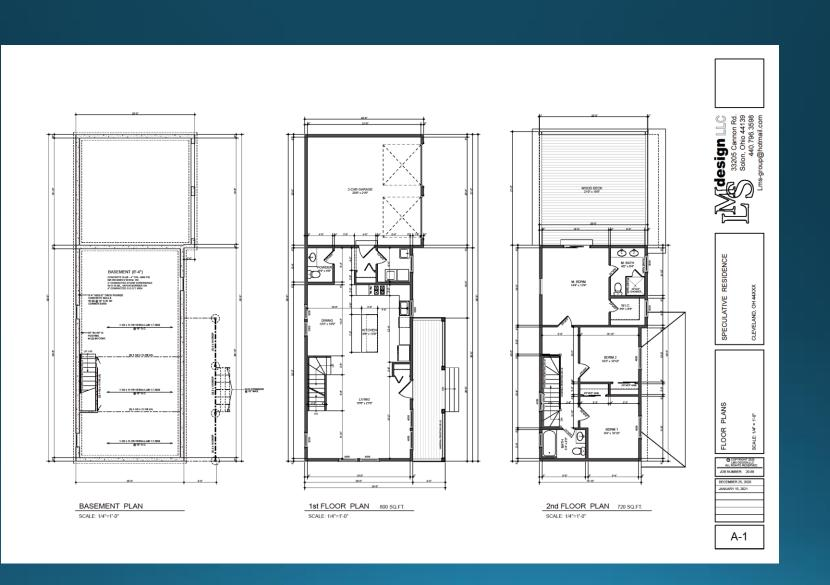


Site Plan

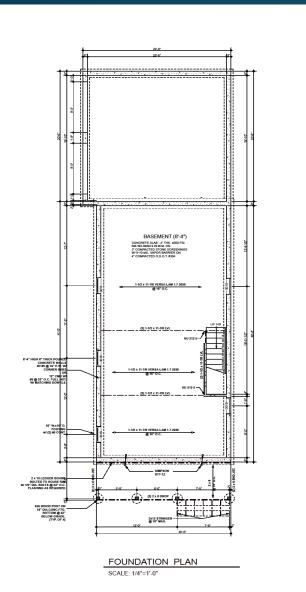


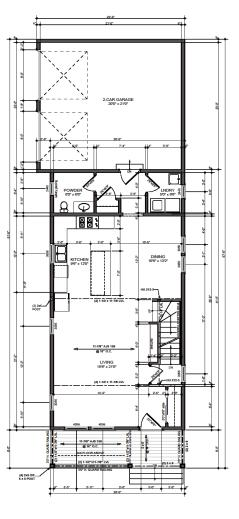
Floor Plans and Elevations





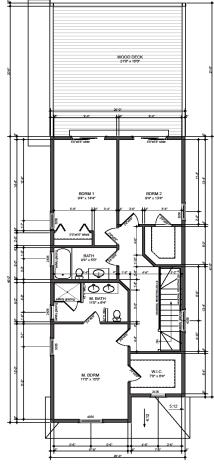






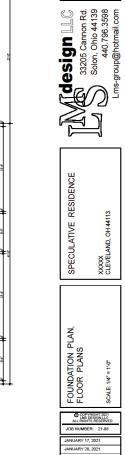
1st FLOOR PLAN 820 SQ.FT.


SCALE: 1/4"=1'-0"



2nd FLOOR PLAN 820 SQ.FT.

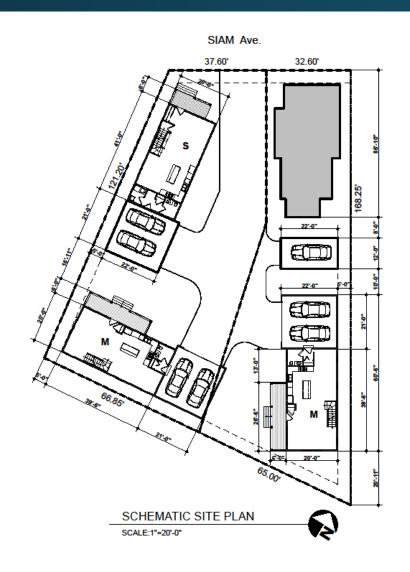
SCALE: 1/4"=1'-0"





Existing Conditions and Context

















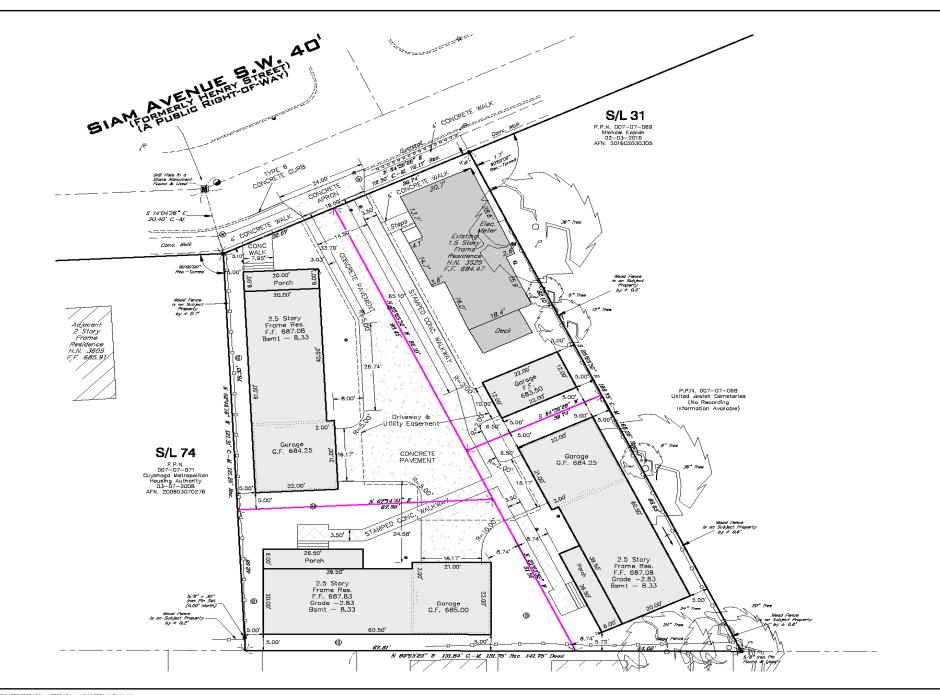














TONE

RIVER

2020-424

LEGEND

- Spot ⊡evation Tag

A = Hydrant
⊗ = Water Service Valve
|| = Water Valve

w = Water Meter | W = Water Meter
| Redu cor |
| Starm Manhale |
| Santtary Manhale |
| Cuth Inlet |
| Catch Bosin |
| Property Line |
| Centerline |

—R/W—

PROPOSED

Invert
Limitat Dommon Area
Limitat Dommon Area
Limitat Development
Membrold
Membrold
Proge
Proge
Proge
Properat
Membrold

Exiating

Inv L.C.A. L.F. Meos./M. MH Obs. Pg. P.P.N.

Prop Rec./R. R/W San. S.F. S./L Skm. T.B.M. TBR T/C Tele T.F. T.T. TW Vol.

GRAPHIC SCALE

(IN FEET) 1 inch - 10 ft

| Mill = Monument Box Found | 0 | Iron Pin or Pips Found | - 5/2* Iron Pin Sat and | - 5/2* Iron

Ez. Parcel line
Original Sublot Line
Original Lot Line
Centerline
Property Line
Right-of-way Line
Easement Line
Railroad Tracks

Electric Line Gae Line Sanitary/Combination

Storm Sever
Waterline
Fance Line (Wooden)
Fence Line (Choin-Link)
Guardrail

Ac. Adj. A.F.N. Asp. B.F. BW Colc./C. CB C.C.M.R

C.L.F. Cir. C.O. Comb. Conc. Conr. U.H. D.I.W.M.

Elec Elev Encr. Ex. F.F. GUT

Acres of the Number Asphalt Angles of the Number Angles of th

PLAN REVISIONS

PAGE REVISIONS:

ISSUED FOR: 2/16/2021

NOT FOR CONSTRUCTION

S

TOWNHOM

SIAM

CLEVELAND,

SITE PLAN





Lot Consolidation / Split

March 5, 2021

For PPN# 007-01-071

Project Address: 4210 Orchard Avenue

Project Representative: Jeff Snacki, Property Owner



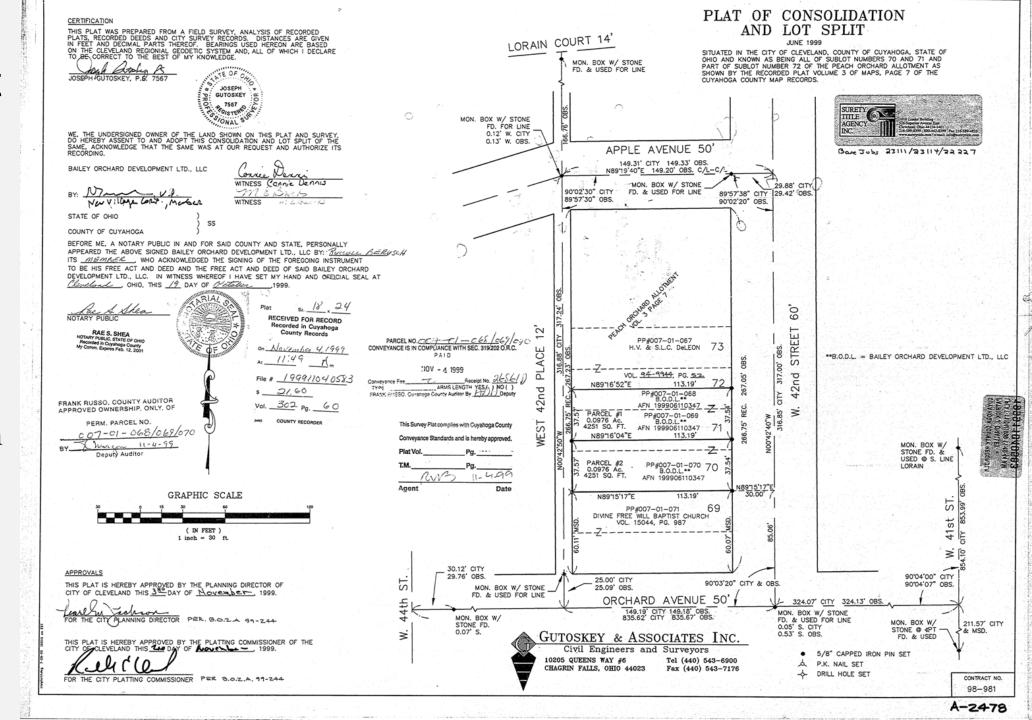
REASONS FOR THE REQUESTED PARCEL SPLIT

4210 ORCHARD AVENUE CLEVELAND, OHIO 44113

- I purchased this property in 2015 with the intention of restoring both the house and the church.
- While in the process of fixing up the house I have been unsuccessful in obtaining funding for repairing the structurally damaged church.
- The church had been structurally damaged during the building of Orchard School and the parishioners moved out at this point.
- The church is a beautiful building that needs the right team and funding to complete the job. If allowed, I have decided to split the parcel in order to save the church but keep my house.
- I have found a buyer/ developer for the church that is very interested in saving the building and turning it into 4 residential units. I see this as an exciting opportunity to save a venerable structure in need of immediate structural repair and turn it into a place that will enrich the neighborhood.

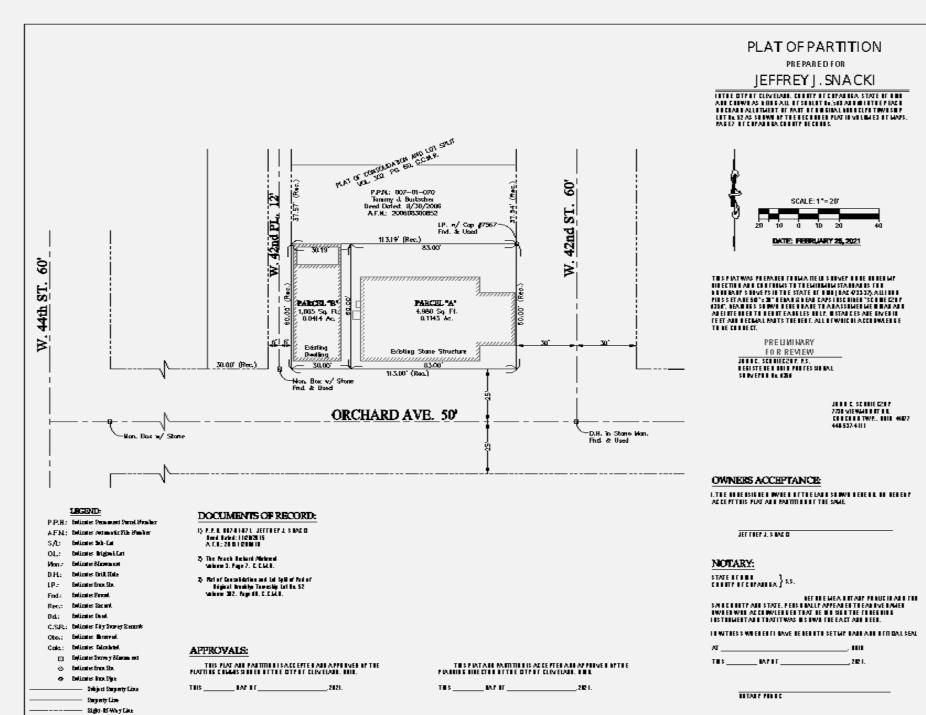
Current Plat approved 1999

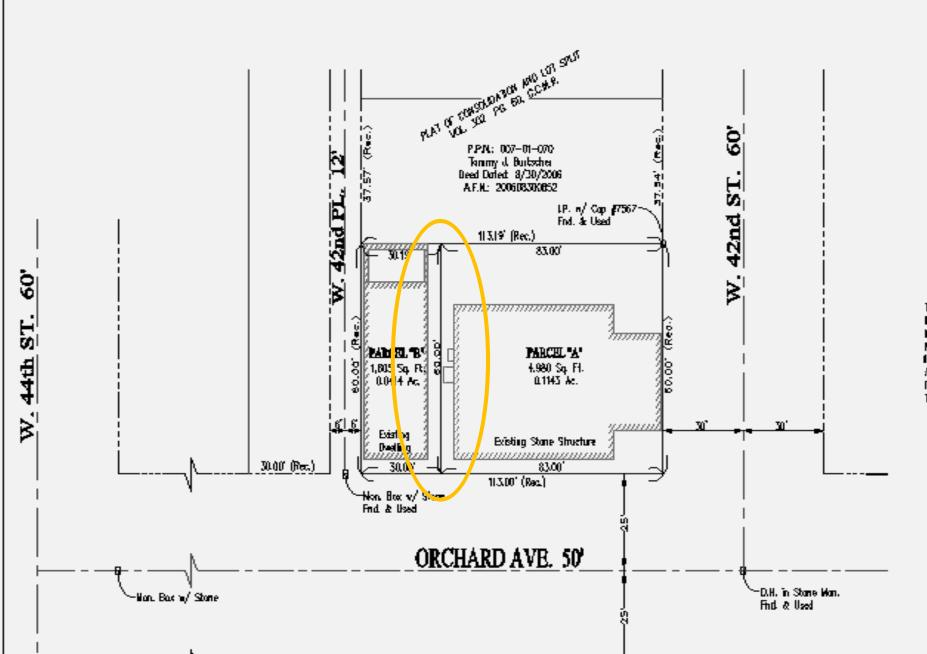
The current parcel is divided into two sub-lots that divide the church building in half.



Plat of Partition currently under consideration for lot split (2021)

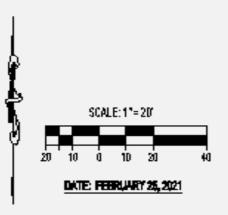
The new proposed line will be between the house and church.





JEFFREY J. SNACKI

TOTHE OTHER CLEVELAGE, COUNTY OF CHANGES STATE OF BUILD AND CHIWO AS DISHES ALL OF SUBLIT 16,349 AND CHIRD THE PEACH OF CHANGES ALL OTHER FOR SHALL DISHES CHIRD TOWNS OF LOTTIL 52 AS SOUND OF THE DECENTION PART IN VIOLANCE OF MAYS. PAGE 7 OF CHANGES OF MAY CHIRD FOR CHIRD.



TO SPIAT WAS PREMATED FORMATHEUR SOLVER OF BEIDE MAP DIDECTION AND CONTRINAS TO THE MINIMUM STATISATIOS FOR DIDECTION SOLVERS IN THE STATE OF BRIDGING COSTAT, ALLIEUT PIDSS ETABLES OF STATE BANGED AND THE CONTRIBUTION OF EZOP COST. DEADLES SOLWED BEIDE DIALETT ANALYSIMED MEDITALA AND AUGI THE OFFICE TO DEDITE AND LESS OF LY. DISTANCES AND SWEED TO FEET AND DECIMAL PAUTS THE BEDT. ALL OF WORD IN ACCOUNTED BE TO BE CONTRECT.

> PRELIMINARY FOR REVIEW

JEGOSTE DE LI DOLLES SEL BAL Se en ser en la la propes se bal Se en ser en la 1264

> JOHN C SCHOLETZOP 7700 VIEWAND OT DE CONCORD TWY, DOIN 4407 440 527 400

Church Aerial with downtown Cleveland view




Sideview of church from Orchard Avenue




Sideview from the Orchard School of Science yard, showing the house and church to be sub-divided.



Front views of the church from West 42nd St.






This is the current view of the shared driveway between the church and the house.

Attached to the house, there is an original one car garage that is very small, it is currently used as storage because most modern cars will not fit in it.

If allowed, the shared driveway will be part of the subdivided property belonging to the church. I am open to an easement of the driveway if necessary.





Church and Orchard School

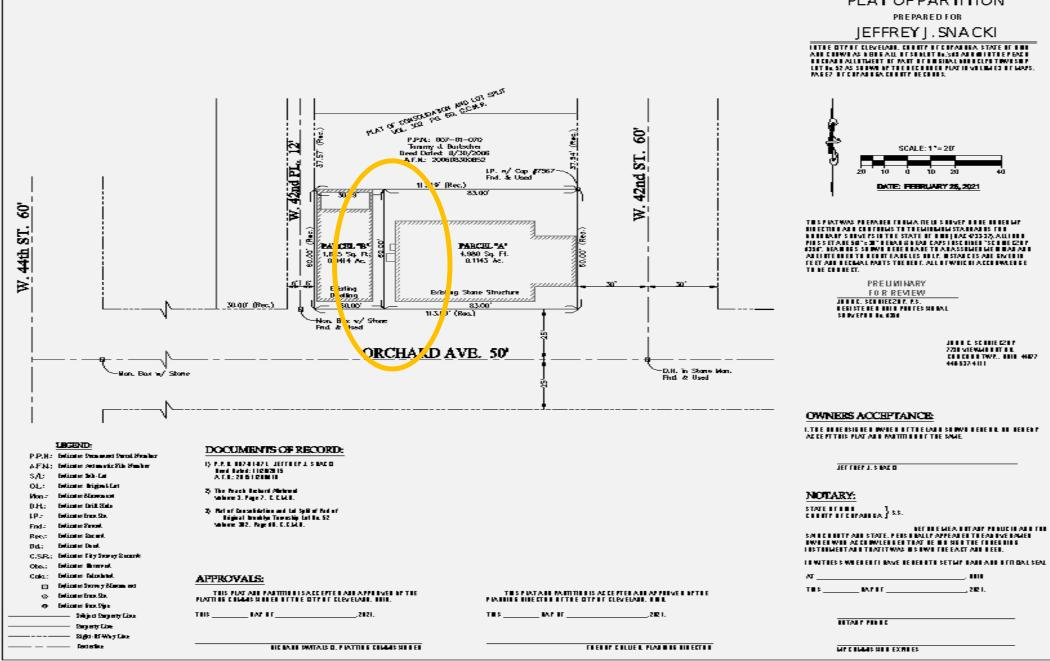


Church and Orchard School

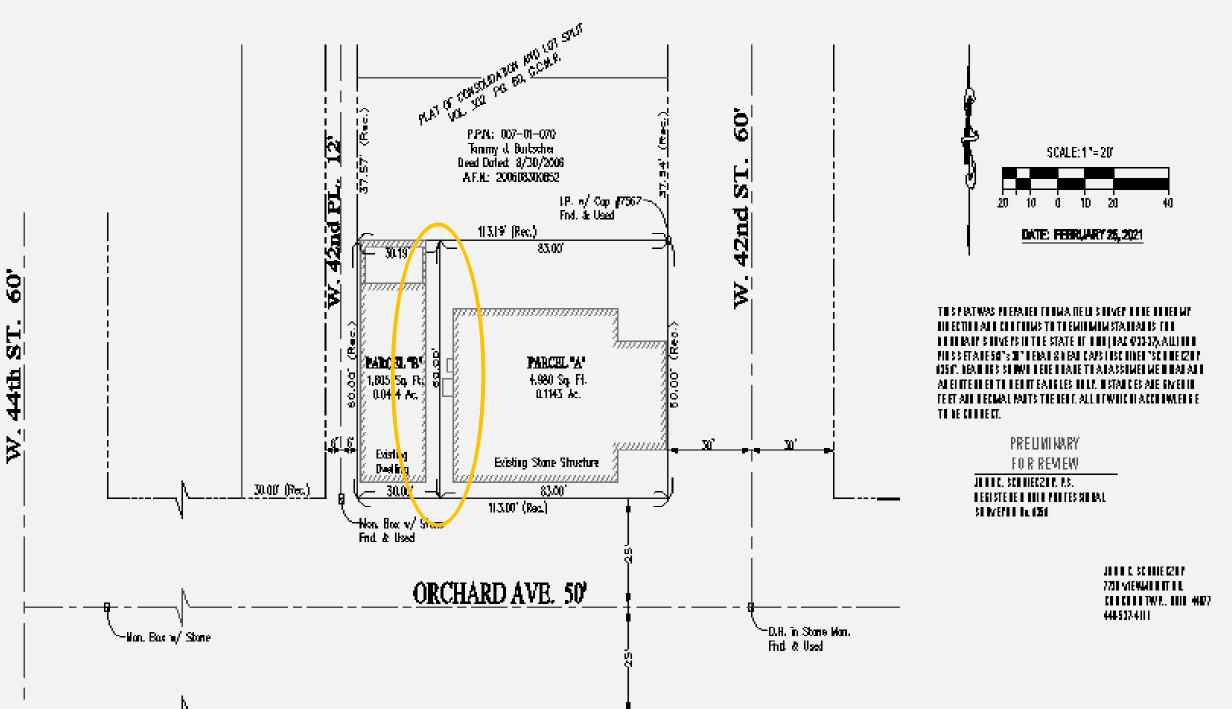


Plat of Partition currently under consideration for lot split (2021)

The new proposed line will be between the house and church.



PLAT OF PARTITION



FOR FURTHER QUESTIONS AND INFORMATION

Please contact Jeff Snacki (216)632-0395 jeffsnacki@yahoo.com

Cleveland City Planning Commission

Conditional Use Permit





NOTHING SCHEDULED TODAY

Cleveland City Planning Commission

Mandatory Referrals



Mandatory Referrals

THE VELL OF STREET

March 5, 2021

Ordinance No. 72-2021(Citywide; Introduced by Councilmembers Brancatelli and McCormack): To supplement the Codified Ordinances of Cleveland, Ohio, 1976, by amending Sections 215.01, 215.03, 215.04, 215.06, 215.07, 325.51, 325.72, 327.02, 337.02 and 337.251, as amended by various ordinances, related to transient residential buildings, lodging houses and limited lodging in residence districts.

Cleveland City Planning Commission

Administrative Approvals



Administrative Approvals

March 5, 2021

Ordinance No. 100-2021(Ward 1/Councilmember J. Jones): Designating certain property situated in both the City of Cleveland and the City of Warrensville Heights as a joint economic development zone; authorizing the Mayor of the City of Cleveland to sign a Joint Economic Development Agreement with the City of Warrensville Heights; and authorizing the Directors of Economic Development, Public Works, and Capital Projects to execute any necessary documents.

Cleveland City Planning Commission

Design Review Cases



Southeast Design Review Case

EVELAND OF STATE OF S

March 5, 2021

SE2020-020 – Benedictine Atrium New Construction: Seeking Final Approval

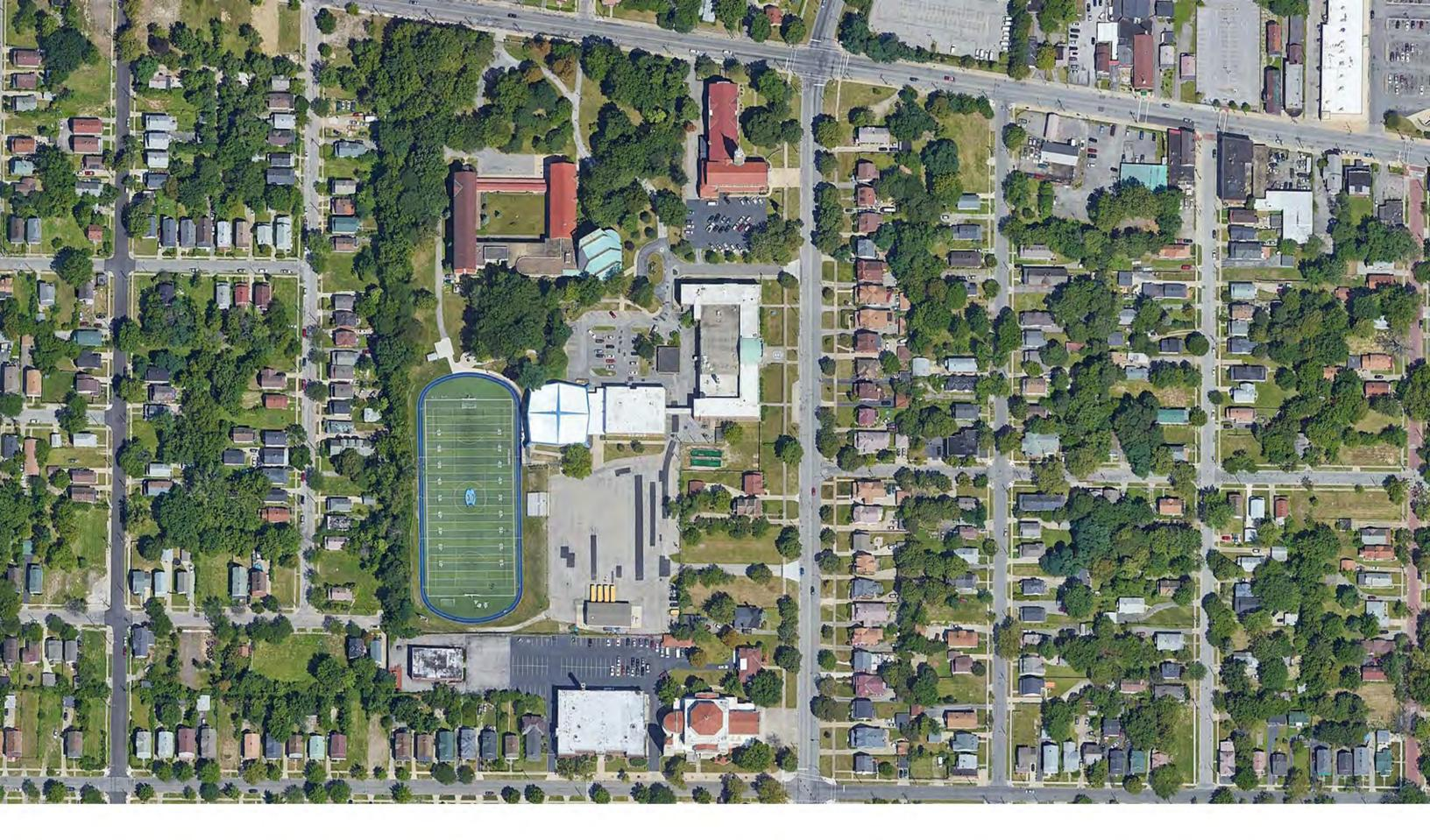
Project Address: 2900 East Boulevard

Project Representative: Westleigh Harper, Horton Harper Architects

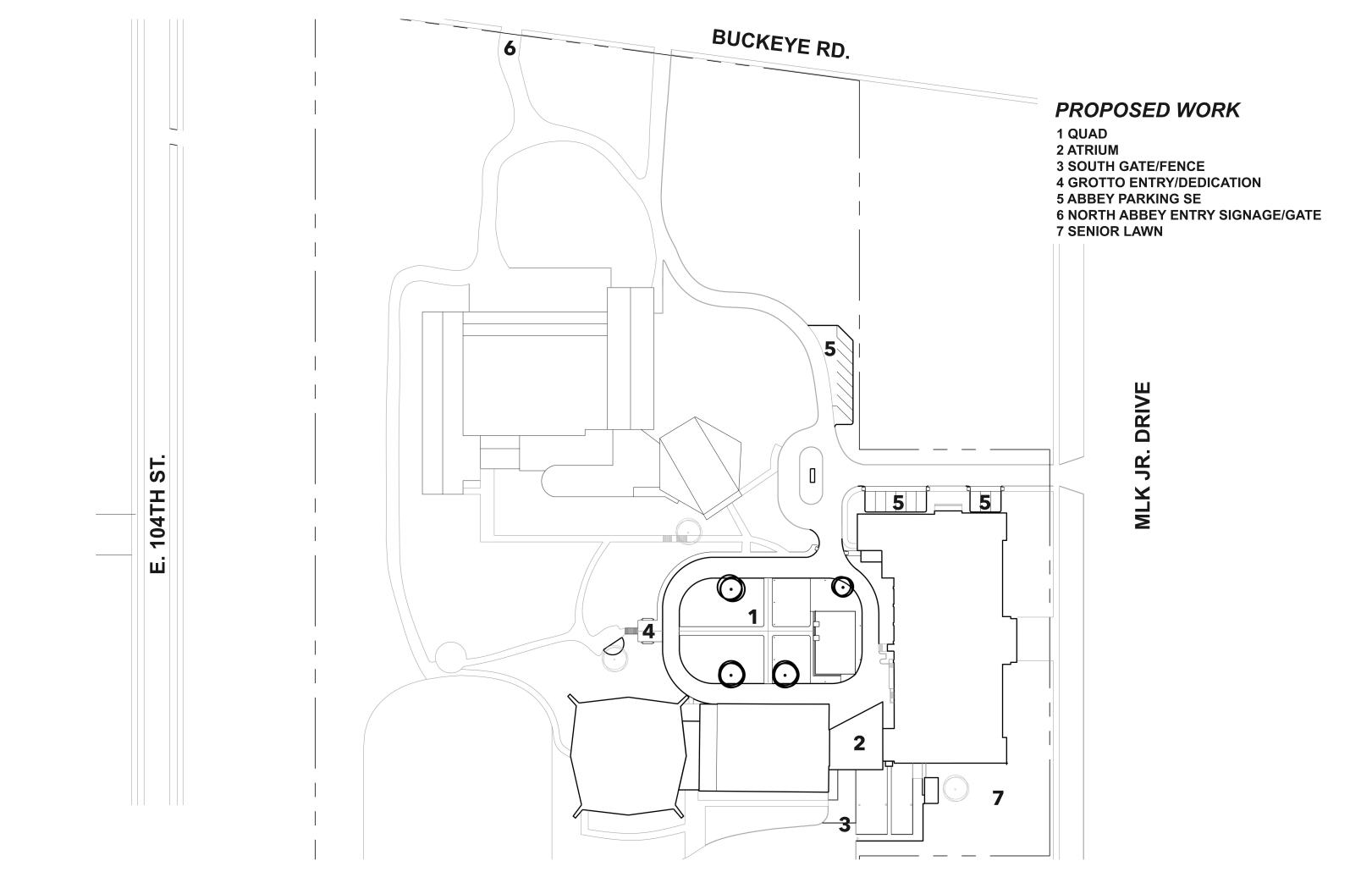



Atrium Design Package February 23, 2021





SITE AERIAL







CONTEXT








CONTEXT





CONTEXT





CONTEXT






CONTEXT



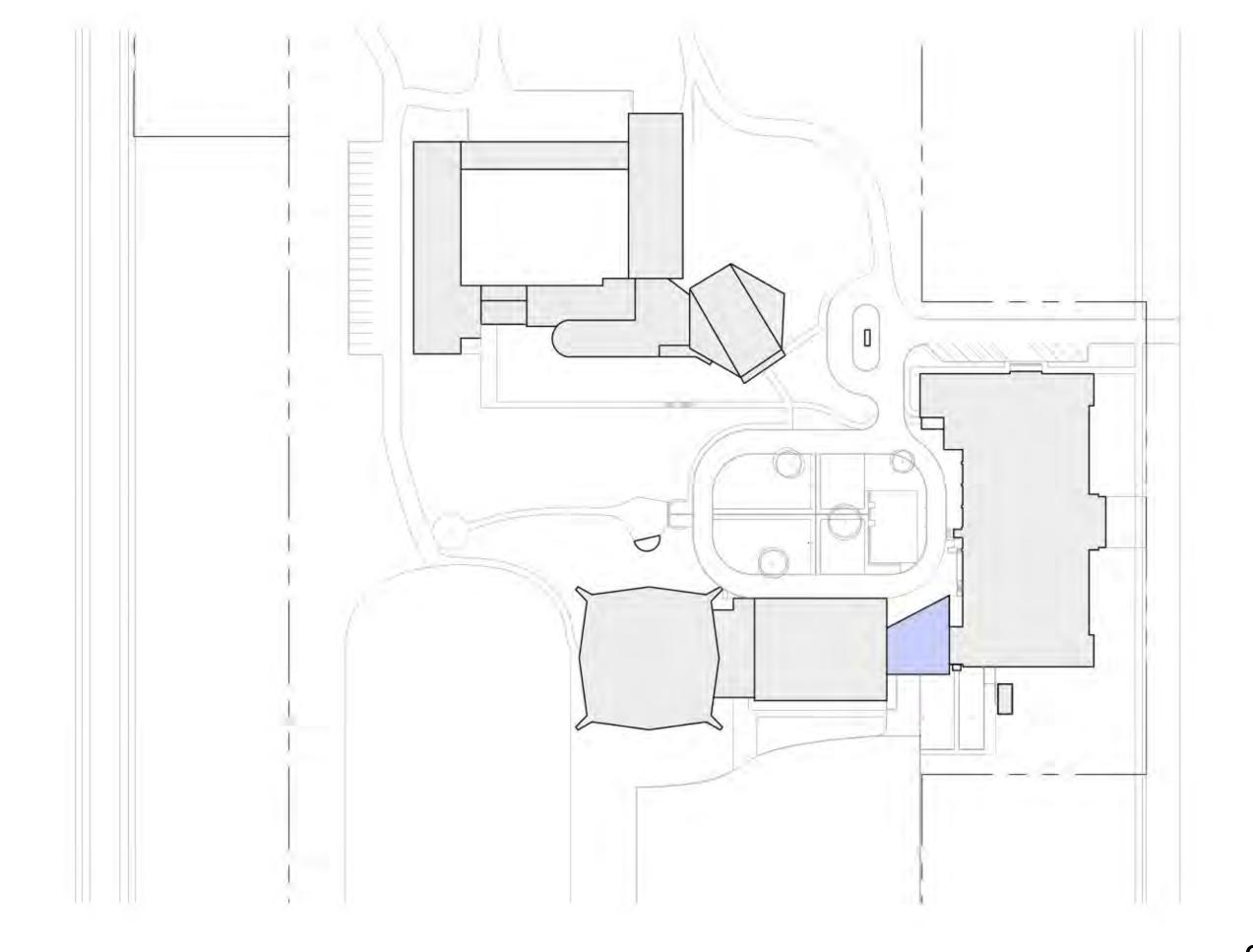


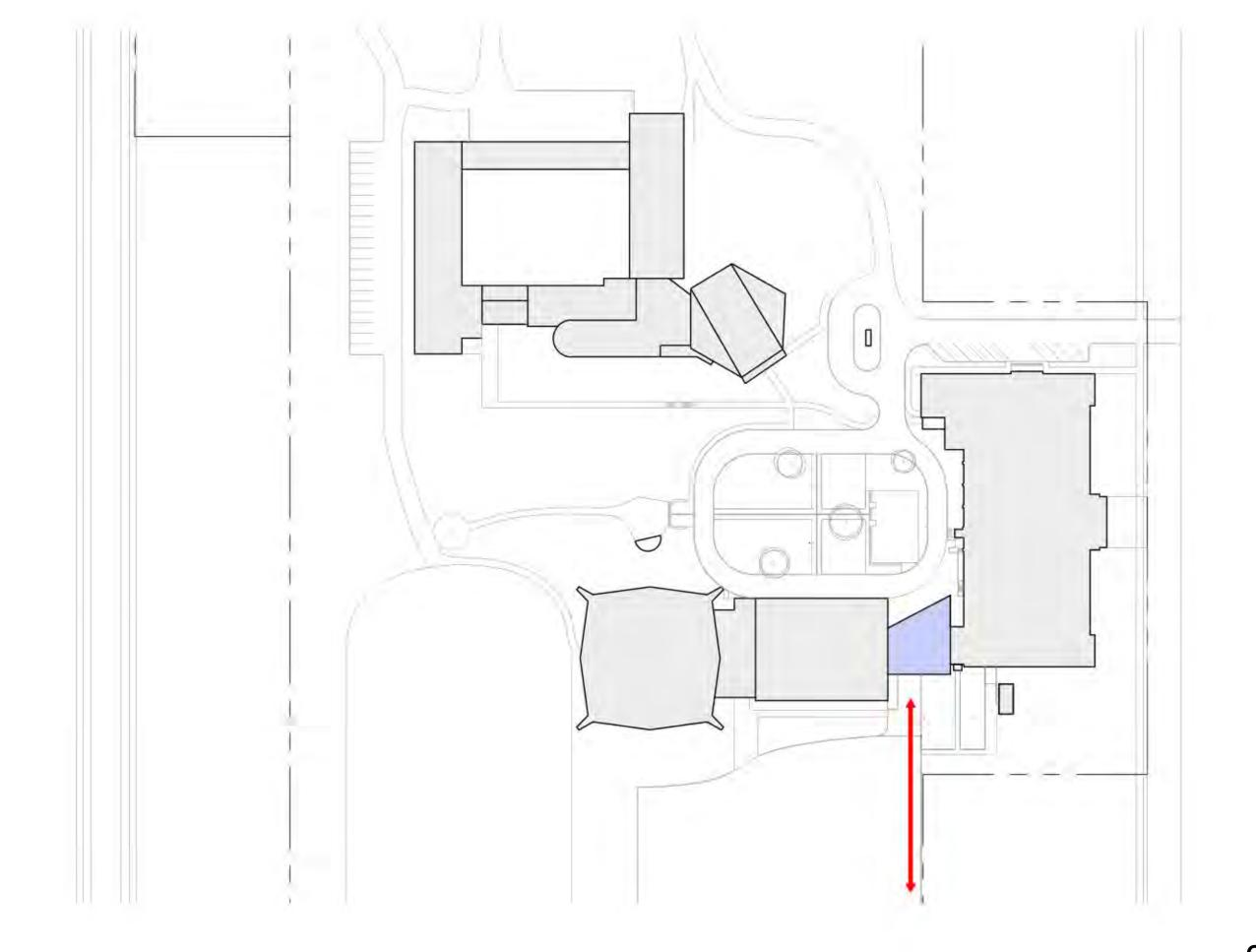


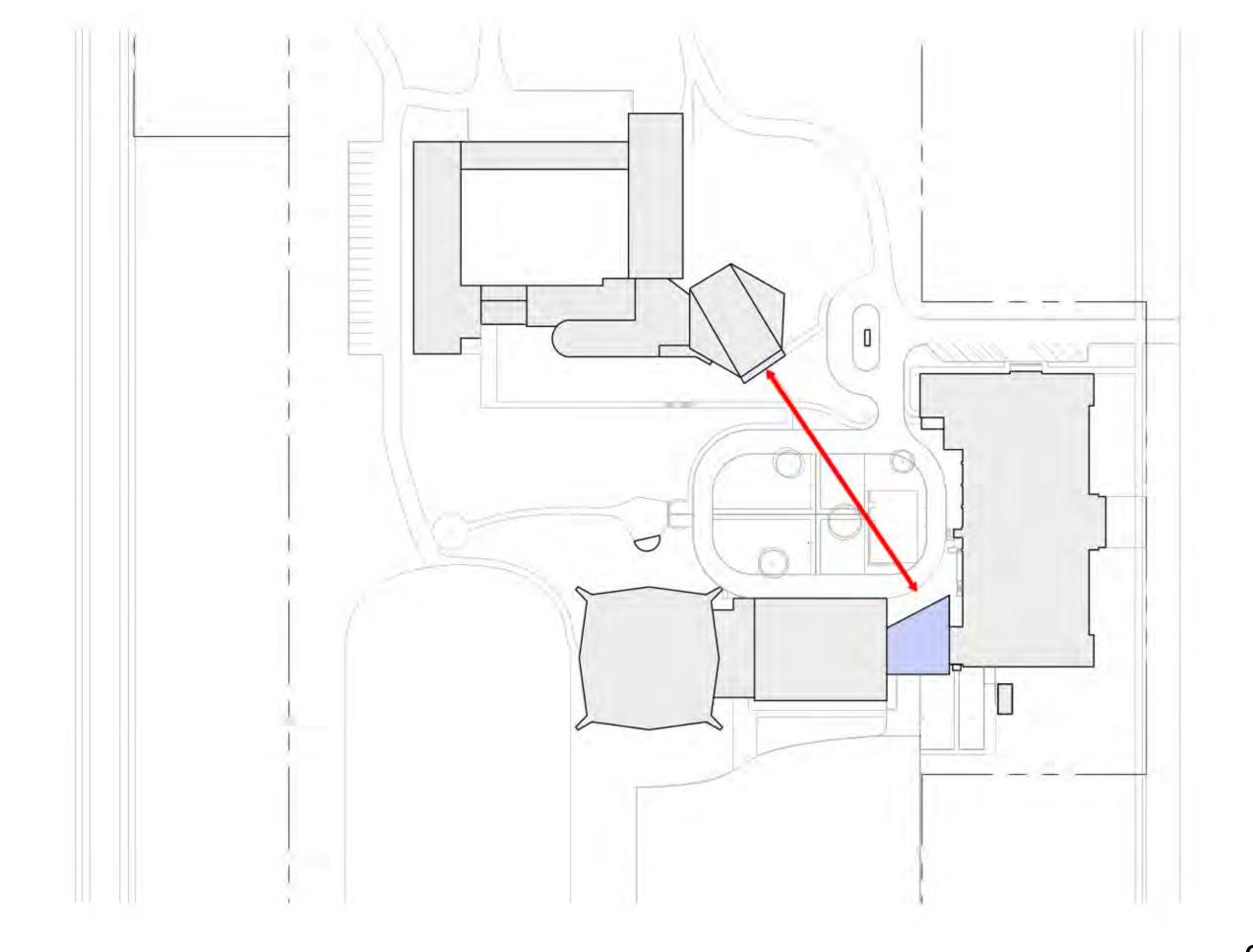
CONTEXT



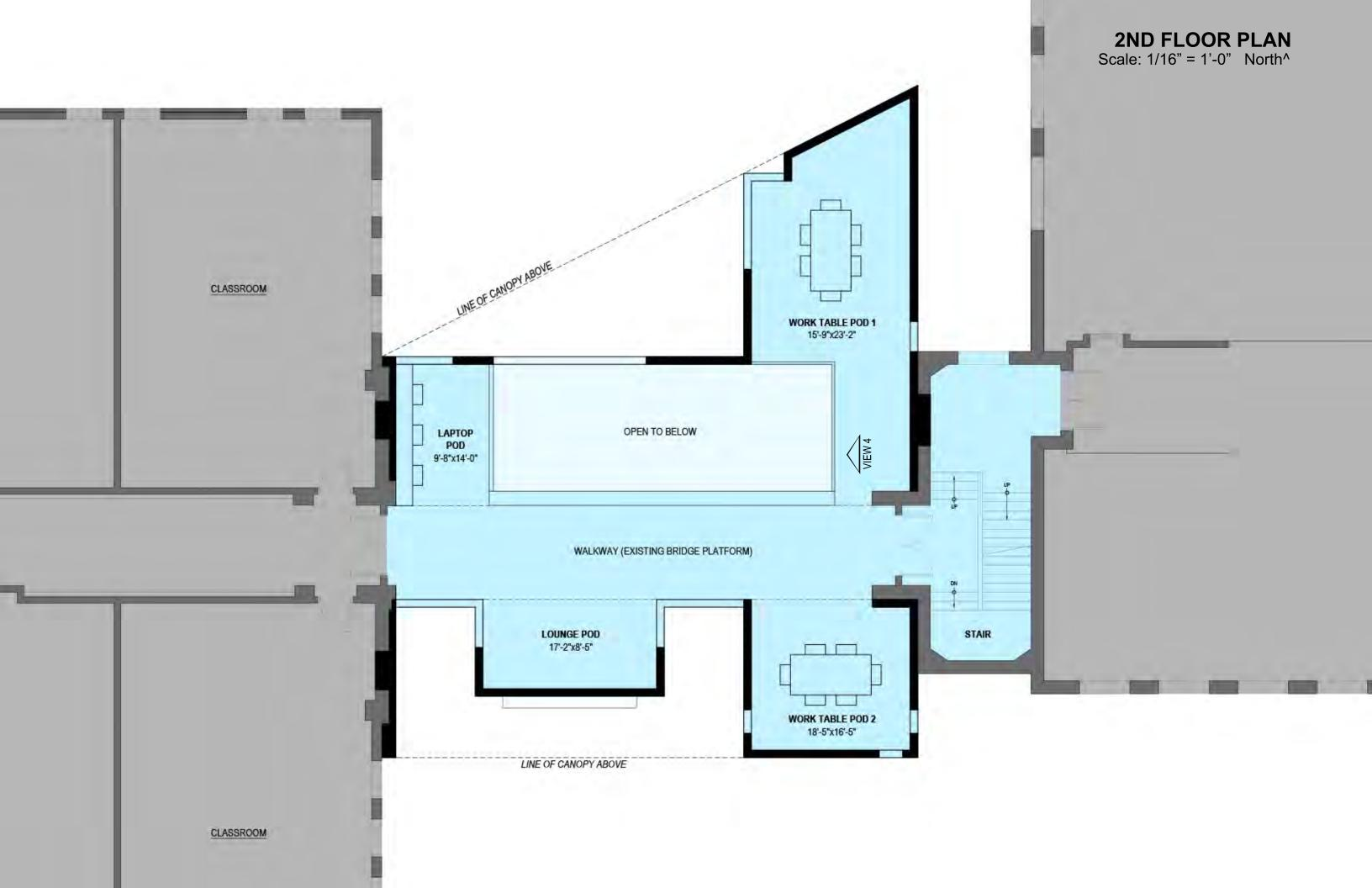
CONTEXT


























MATERIAL PALETTE, LANDSCAPE & HARDSCAPE





EUROPEAN HORNBEAM



WEEPING CHERRY TREE



LADY FERN



BOXWOOD



BLACK BASALT DECORATIVE GRAVEL

LEGEND

- PROPOSED LAWN
 PROPOSED PAVED WALKWAY
 PROPOSED PLANTED AREA- BOXWOODS AND FERNS
- 4. PROPOSED ORNAMENTAL GRAVEL
- 5. PROPOSED UPLIGHTING
- A. WEEPING CHERRY TREE
- B. EUROPEAN HORNBEAM TREE

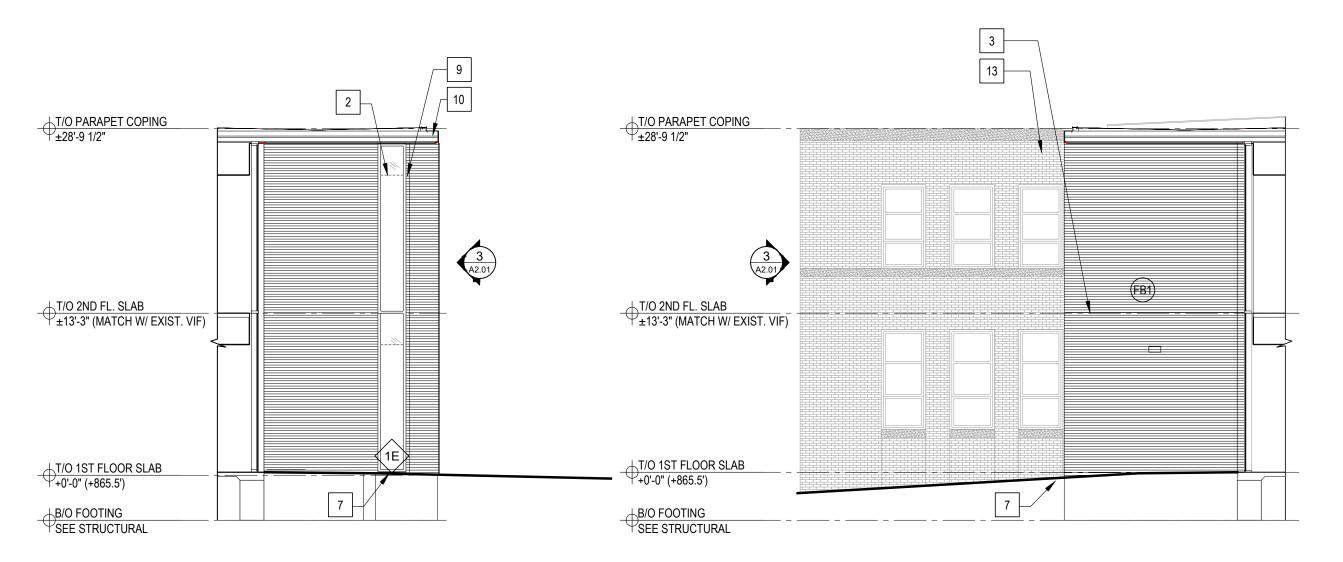
LANDSCAPE PLAN Scale: 1/16" = 1'-0" North^

ELEVATIONS GENERAL NOTES

- 1. NEW T/O 2ND FLOOR SLAB ELEV. MUST MATCH W/ EXISTING T/O 2ND FLOOR SLAB ELEV. CONTRACTOR TO VERIFY EXISTING HTS. IN FIELD AND ADJUST ANY AFFECTED DIMENSIONS AS NEEDED, INCLUDING BUT NOT LIMITED TO WINDOWS, WALLS, MASONRY COURSING, ETC.
- 2. NEW T/O ROOF COPING MUST MATCH W/ EXISTING SCIENCE WING T/O ROOF COPING. CONTRACTOR TO VERIFY EXISTING HTS. IN FIELD AND ADJUST ANY AFFECTED DIMENSIONS AS NEEDED, INCLUDING BUT NOT LIMITED TO WINDOWS, WALLS, MASONRY
- 3. REFER TO A5.01 FOR DOOR AND WINDOW INFORMATION

ELEVATIONS KEYED NOTES

- 1 ROOF CANOPY OVERHANG, SEE PLANS
- 2 LINE OF FASCIA BEYOND (INTERIOR) (TYP)
- 3 MASONRY CONTROL JOINT/MASONRY COURSING HORIZONTAL REFERENCE STARTING POINT DATUM LINE, SEE WALL SECTIONS (TYP)
- 4 VERTICAL SEAM OF XXX MATERIAL ROOF CANOPY OVERHANG FASCIA/COPING/DRIP EDGE, LOCATE/ALIGN AS INDICATED (TYP)
- 5 VERTICAL SEAM OF XXX MATERIAL FASCIA/COPING DRIP EDGE, LOCATE/ALIGN AS INDICATED (TYP)
- 6 NEW ENTRY IN EXISTING MAIN HIGH SCHOOL BUILDING STAIRWAY VESTIBULE, SEE PLANS
- 7 LINE OF NEW GRADE, SEE CIVIL AND ARCHITECTURAL LANDSCAPE PLANS
- 8 | FILL IN OPENING IN EXISTING EXTERIOR WALL TO MATCH EXISTING SURROUNDING WALL MATERIALS AND ASSEMBLY, SEE PLANS
- 9 VERTICAL WYTHE OFFB1 MATERIAL STACKED HEADERS @ MASONRY JAMB OPENING, SEE PLANS, PLAN DETAILS
- 10 FASCIA/COPING/DRIP EDGE, SEE WALL SECTIONS
- 11 NEW SOUTH ENTRY WING WALL, SEE PLANS
- 12 EXISTING MAIN BUILDING
- 13 EXISTING SCIENCE WING BUILDING
- 14 EXISTING MAIN BUILDING BEYOND
- 15 CORNER GLAZING
- 16 EXISTING DOOR: CONTRACTOR TO VERIFY MIN. 90 MINUTE DOOR AND DOOR FRAME RATING. CONTRACTOR TO VERIFY EXISTING FUNCTIONAL XXXX HARDWARE. IF EXISTING DOOR DOES NOT COMPLY W/ CODE MIN. FIRE RESISTANCE REQS., CONTRACTOR TO PROVIDE. CONTRACTOR TO COORD. W/ ARCHITECT FOR NEW DOOR AND/OR DOOR HARDWARE SPECIFICATION/SELECTION
- 17 APPROX. LOCATION OF NEW BACKLIT CNC CUT SIGNAGE TBD
- 18 HORIZONTAL MASONRY EXPANSION JOINT ALONG COURSE UNDER LINTEL FOR OPENING THIS AREA ONLY
- 19 VERTICAL MASONRY EXPANSION JOINT
- 20 EMERGENCY ENTRY WALL SCONCE LIGHT FIXTURE, REFER TO ELECTRICAL DWGS.



4 - Partial Elevation
SCALE: 1/8" = 1'

3 - Partial Elevation
SCALE: 1/8" = 1'

MANU- FACTURERS/ FABRI- CATORS	GLEN-GERY 12637 HARRISON ST SUMMERVILLE, PA 15864 800 854-4753 www.glen-gery.com	N/A	"AMERI® AD QUALITY METALCRAFTS" 21925 INDUSTRIAL BLVD. ROGERS, MN 55374 www.americlad.com	"AMERICLAD QUALITY METALCRAFTS" 21925 INDUSTRIAL BLVD. ROGERS, MN 55374 www.americlad.com	"CLEVELAND BLACK OXIDE" 836 BROADWAY AVE CLEVELAND, OH 44115 www.clevelandblackoxide.com 216 861 4431	N/A AS PROVIDED, NATURAL BLACK BASALT IS DARK GREY
SUGGESTED DEALER	THE THOMAS BRICK COMPANY	N/A		866 260 4047 INQUIRE WITH PRODCUT REP.	INQUIRE WITH PRODCUT REP.	N/A
COLOR/ FINISH	ASPEN WHITE S804	N/A	TBD BY ARCHITECT FLUROPON, KYNAR 500 OR HYLAR 5000 FINISH, TO MATCH SM2	TBD BY ARCHITECT FLUROPON, KYNAR 500 OR HYLAR 5000 FINISH, TO MATCH SM1	BLACKENED STEEL	
FASTENERS	MORTAR TYPE AND COLOR TBD BY ARCHITECT	N/A	AS PER MANUFACTURER'S REQUIREMENTS	AS PER MANUFACTURER'S REQUIREMENTS	AS PER ARCH. DWGS., SEE SECTION AND PLAN DETAILS	N/A
FASTENER PATTERN	N/A	N/A	CONCEALED FASTENERS AS PER MANUFACTURER'S REQUIREMENTS	CONCEALED FASTENERS AS PER MANUFACTURER'S REQUIREMENTS	CONCEALED FASTENERS AS PER MANUFACTURER'S REQUIREMENTS	N/A
REMARKS	ALIGN COURSES W/ DOOR AND WINDOW HEADS NOTE CONTROL AND EXPANSION JOINTS ON ELEVATIONS TOLERANCES TO BE AS PER OBC MINIMUMS, ALL VISIBLE BRICK TO BE FREE FROM CHIPS OR CRACKS, BRICK WALLS TO HAVE A CLEAN AND UNIFORM APPEARANCE W/ NO VISIBLE FACETING	REFER TO FOUNDATION PLANS REFER TO STRUCTURAL SPECIFICATIONS	ACCESSORIES AND TRIM FROM MANUFACTRER REFER TO ARCHITECTURAL DETAIL DRAWINGS IN SECTIONS AND PLAN DETAILS FOR PROFILE, TRIM, TERMINATIONS, AND DIMENSIONS. MANUFACTURER HAS BEEN SPECIFIED DUE TO CAPABILITIES AND AVAILABLE OPTIONS. OTHER APPROVED BY ARCHITECT MANUFACTURERS MAY BE UTILIZED.	ALL FLASHING AND OTHER TRIM PROFILES TO BE BRAKE BENT W/ COIL STOCK OF SAME GUAGE AND FINISH; COIL STOCK TO BE PROVIDED BY MANUFACTURER,	REFER TO ARCHITECTURAL DETAIL DRAWINGS IN SECTIONS AND PLAN DETAILS FOR PROFILE, TRIM, TERMINATIONS, AND DIMENSIONS. MANUFACTURER HAS BEEN SPECIFIED DUE TO CAPABILITIES AND AVAILABLE OPTIONS. OTHER APPROVED BY ARCHITECT MANUFACTURERS MAY BE UTILIZED.	REFER TO ARCHITECTUR LANDSCAPE SHEETS

EXTERIOR MATERIALS LEGEND

MATERIAL

BRICK MASONRY VENEER

MODULAR SIZE

EXTRUDED LINE

SMOOTH FINISH

RUNNING BOND

C1

POURED IN PLACE

CONCRETE WITH SMOOTH

FACE EXPOSURE

SM1

BRAKEMETAL

FASCIA/COPING DRIP EDGE

.040" ALUMINUM

SM2

"AC-6000" CONCEALED

FASTENER FLUSH PANEL

WIDTH


.040" ALUMINUM, 16" OR 20"

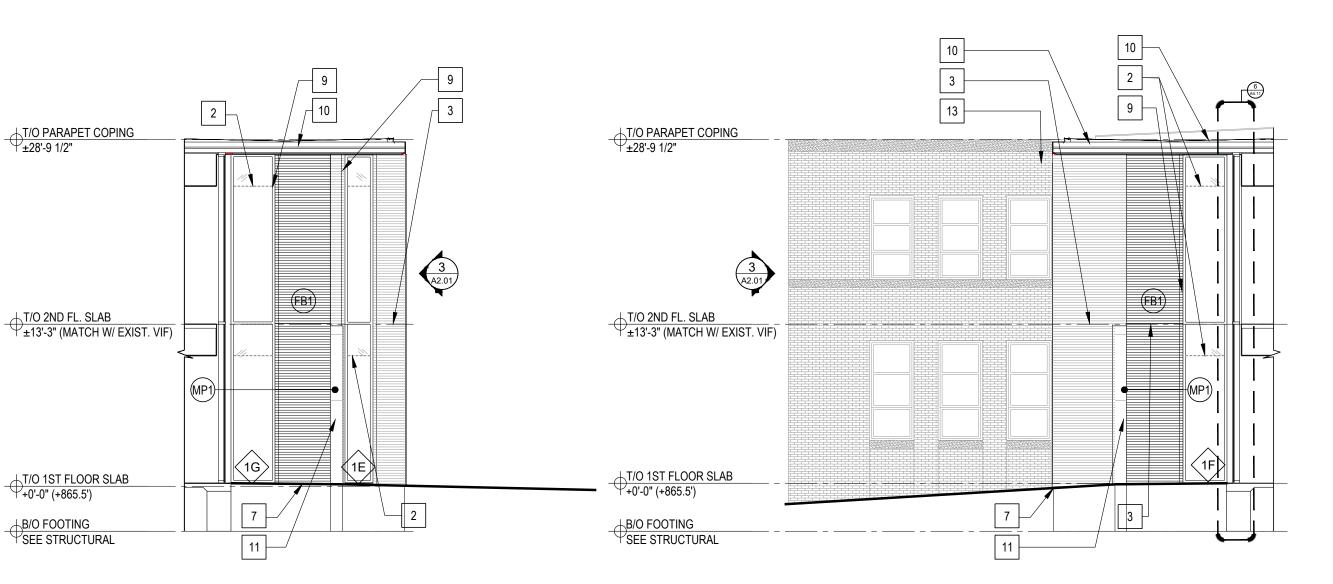
MP1

1 THICK BLACKENED COLD

ROLLED STEEL PLATE

RAINSCREEN CLADDING





2 - Partial Elevation
SCALE: 1/8" = 1'

1 - Partial Elevation
SCALE: 1/8" = 1'

07/14/2020
Progress
Design Review
Design Development
Planning
Zoning
50% Client Review
85% Client Review
100% Client Review
Building Permit
Construction
1/29/2021
KVS
WH

20008 Job Number PARTIAL ELEVATIONS **EXTERIOR MATERIALS**

Discipline & Number

LEGEND

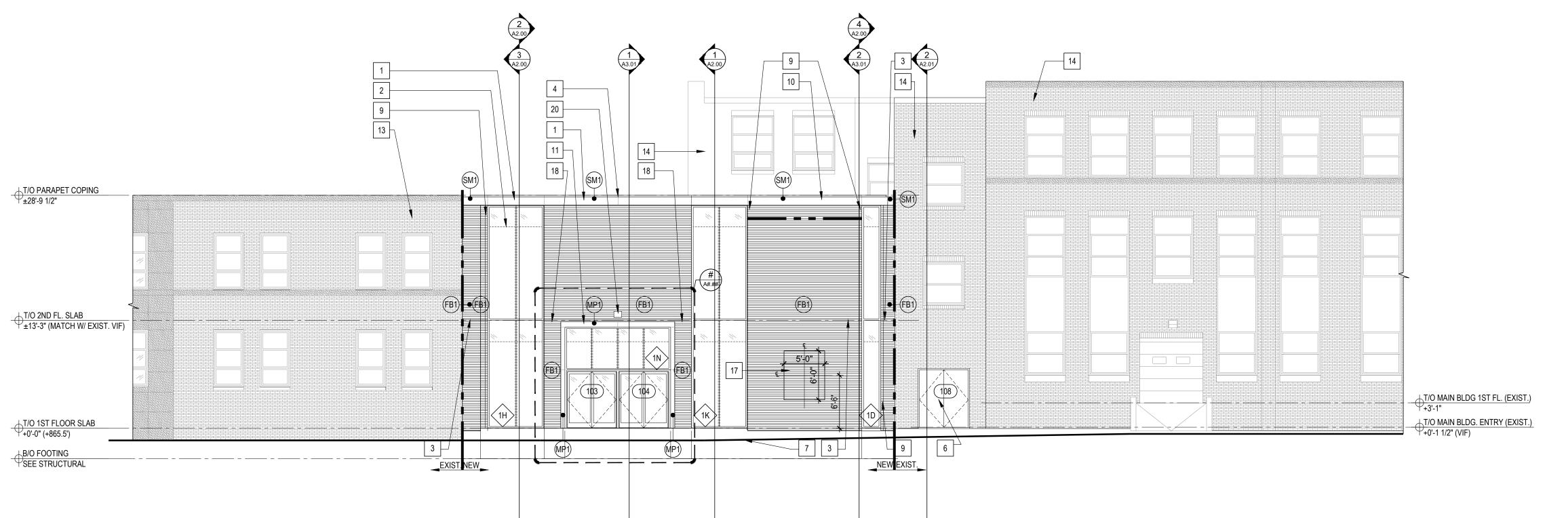
A2.00

ELEVATIONS GENERAL NOTES

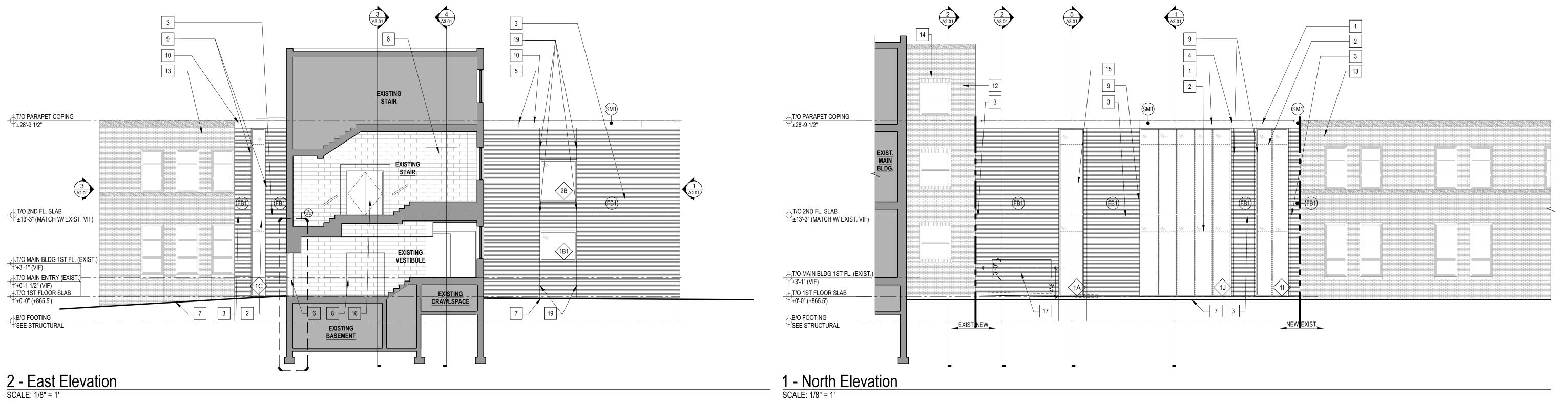
- 1. NEW T/O 2ND FLOOR SLAB ELEV. MUST MATCH W/ EXISTING T/O 2ND FLOOR SLAB ELEV. CONTRACTOR TO VERIFY EXISTING HTS. IN FIELD AND ADJUST ANY AFFECTED DIMENSIONS AS NEEDED, INCLUDING BUT NOT LIMITED TO WINDOWS, WALLS, MASONRY COURSING, ETC.
- 2. NEW T/O ROOF COPING MUST MATCH W/ EXISTING SCIENCE WING T/O ROOF COPING. CONTRACTOR TO VERIFY EXISTING HTS. IN FIELD AND ADJUST ANY AFFECTED DIMENSIONS AS NEEDED, INCLUDING BUT NOT LIMITED TO WINDOWS, WALLS, MASONRY
- 3. REFER TO A5.01 FOR DOOR AND WINDOW INFORMATION

ELEVATIONS KEYED NOTES

- 1 ROOF CANOPY OVERHANG, SEE PLANS
- 2 LINE OF FASCIA BEYOND (INTERIOR) (TYP)
- 3 MASONRY CONTROL JOINT/MASONRY COURSING HORIZONTAL REFERENCE STARTING POINT DATUM LINE, SEE WALL SECTIONS (TYP)
- 4 VERTICAL SEAM OF XXX MATERIAL ROOF CANOPY OVERHANG FASCIA/COPING/DRIP EDGE, LOCATE/ALIGN AS INDICATED (TYP)
- 5 VERTICAL SEAM OF XXX MATERIAL FASCIA/COPING DRIP EDGE, LOCATE/ALIGN AS INDICATED (TYP)
- 6 NEW ENTRY IN EXISTING MAIN HIGH SCHOOL BUILDING STAIRWAY VESTIBULE, SEE PLANS
- 7 LINE OF NEW GRADE, SEE CIVIL AND ARCHITECTURAL LANDSCAPE PLANS
- 8 | FILL IN OPENING IN EXISTING EXTERIOR WALL TO MATCH EXISTING SURROUNDING WALL MATERIALS AND ASSEMBLY, SEE PLANS
- 9 VERTICAL WYTHE OFFB1 MATERIAL STACKED HEADERS @ MASONRY JAMB OPENING, SEE PLANS, PLAN DETAILS
- 10 FASCIA/COPING/DRIP EDGE, SEE WALL SECTIONS
- 11 NEW SOUTH ENTRY WING WALL, SEE PLANS
- 12 EXISTING MAIN BUILDING
- 13 EXISTING SCIENCE WING BUILDING
- 14 EXISTING MAIN BUILDING BEYOND
- 15 CORNER GLAZING
- 16 EXISTING DOOR: CONTRACTOR TO VERIFY MIN. 90 MINUTE DOOR AND DOOR FRAME RATING. CONTRACTOR TO VERIFY EXISTING FUNCTIONAL XXXX HARDWARE. IF EXISTING DOOR DOES NOT COMPLY W/ CODE MIN. FIRE RESISTANCE REQS., CONTRACTOR TO PROVIDE. CONTRACTOR TO COORD. W/ ARCHITECT FOR NEW DOOR AND/OR DOOR HARDWARE SPECIFICATION/SELECTION
- 17 APPROX. LOCATION OF NEW BACKLIT CNC CUT SIGNAGE TBD
- 18 HORIZONTAL MASONRY EXPANSION JOINT ALONG COURSE UNDER LINTEL FOR OPENING THIS AREA ONLY
- 19 VERTICAL MASONRY EXPANSION JOINT
- 20 EMERGENCY ENTRY WALL SCONCE LIGHT FIXTURE, REFER TO ELECTRICAL DWGS.



3 - South Elevation
SCALE: 1/8" = 1'



A2.01

Stamp

Cleveland, Ohio 44115 216.600.9028 hortonharper.com

BENEDICTINE HS ATRIUM

2900 Martin Luther King Jr. Dr. Cleveland, OH 44104

07/14/2020 Original Date Submission

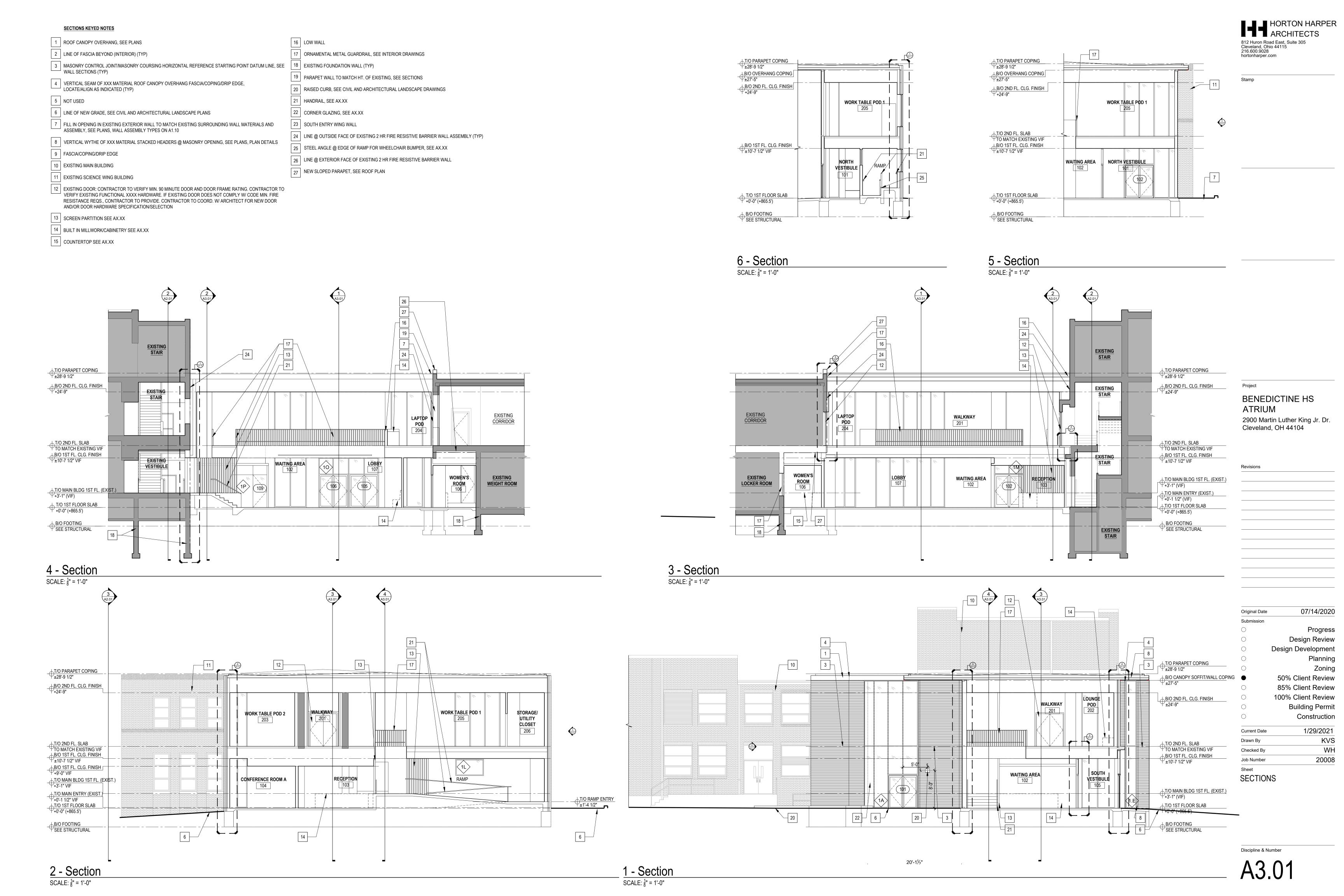
> Progress Design Review Design Development Planning Zoning 50% Client Review 85% Client Review

100% Client Review **Building Permit** Construction 1/29/2021 Current Date

KVS Drawn By WH Checked By 20008 Job Number Sheet

ELEVATIONS

Discipline & Number



Near West Design Review Case


THE PARTY OF THE P

March 5, 2021

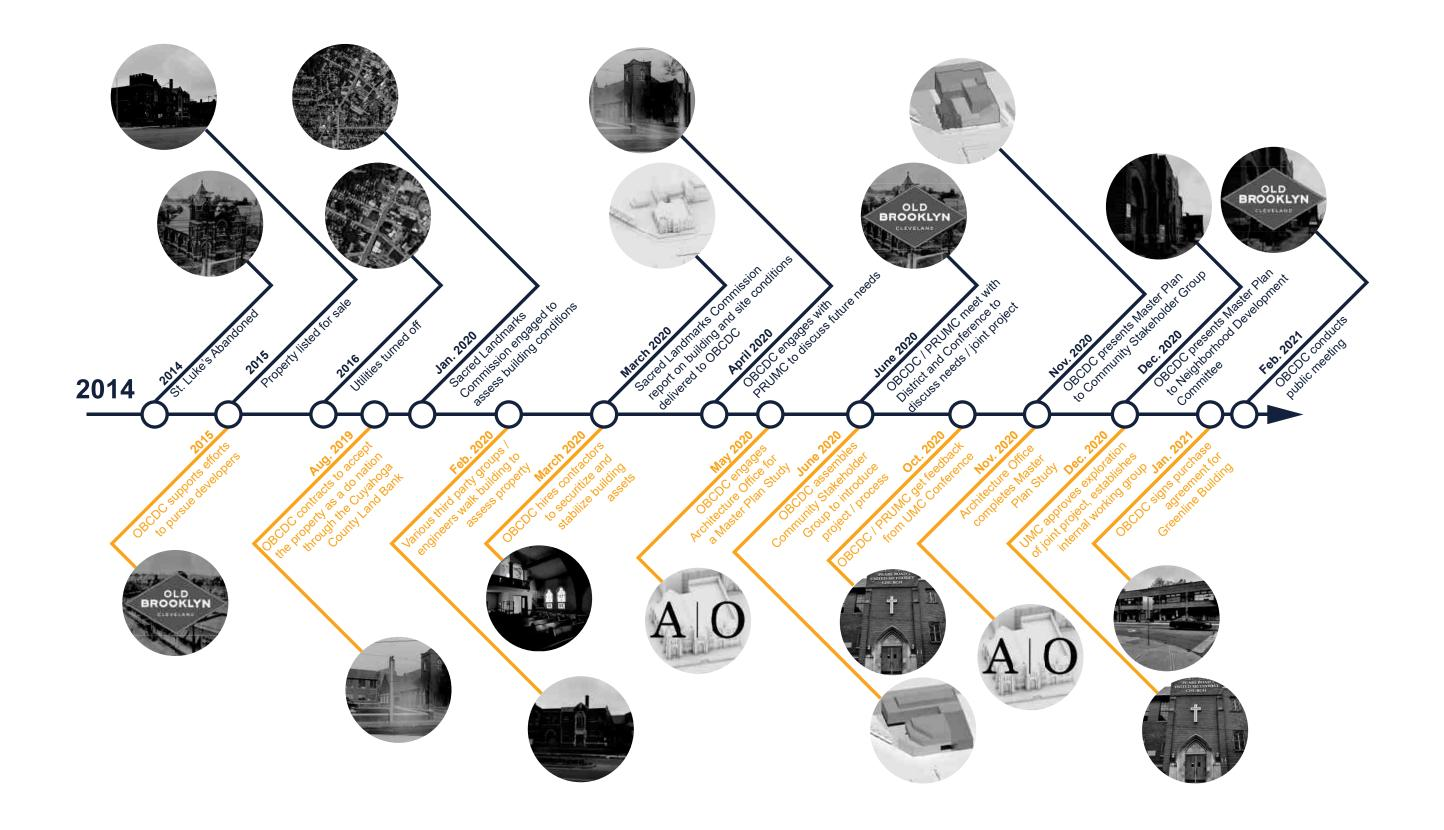
NW2021-003 – St. Luke's Master Plan: Seeking Conceptual Feedback

Project Address: 4216 Pearl Road

Project Representative: Lucas Reeve, Old Brooklyn CDC

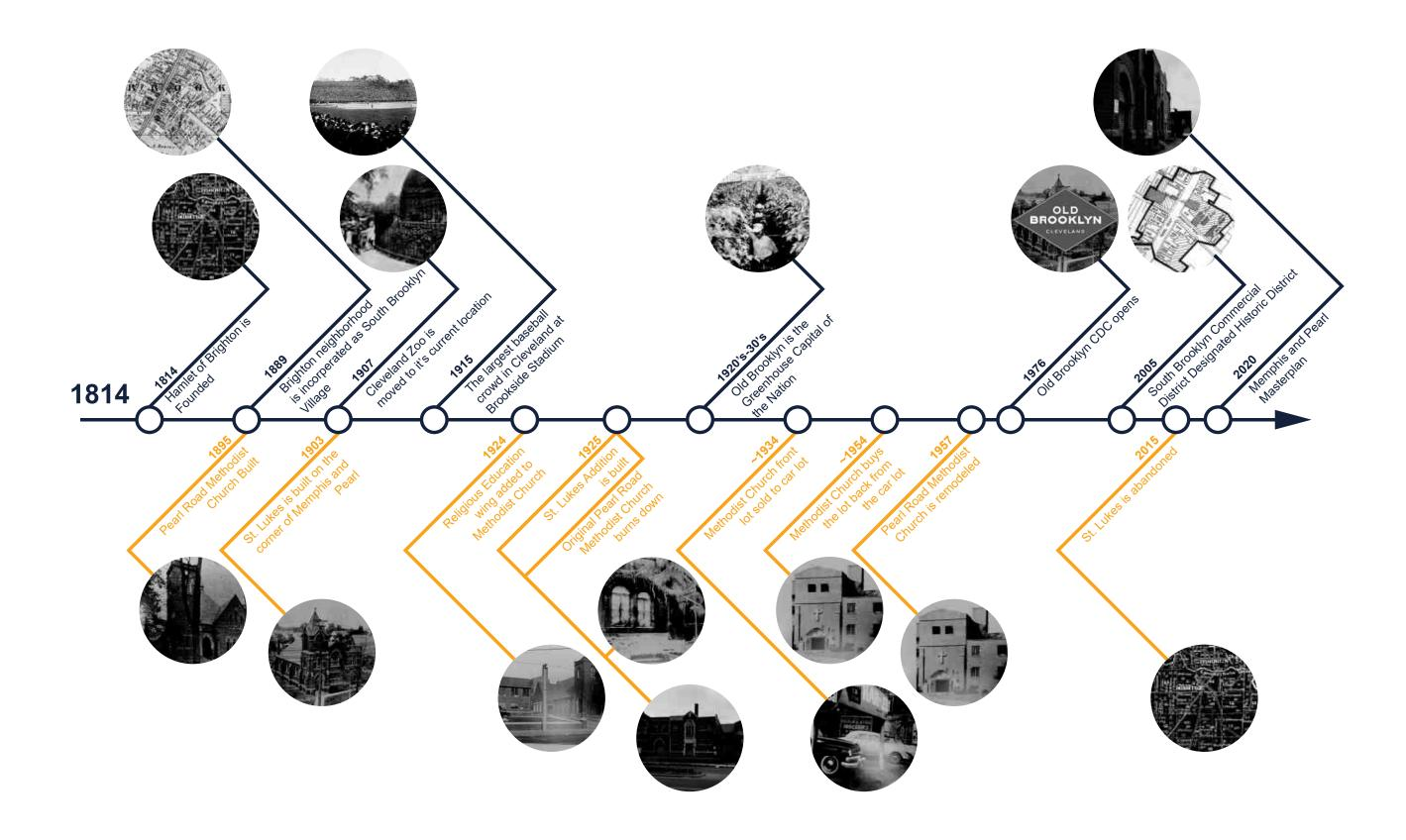


OBCDC + St. Luke's Timeline



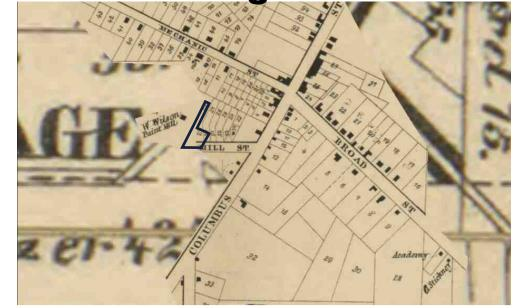
Pearl + Memphis Masterplan

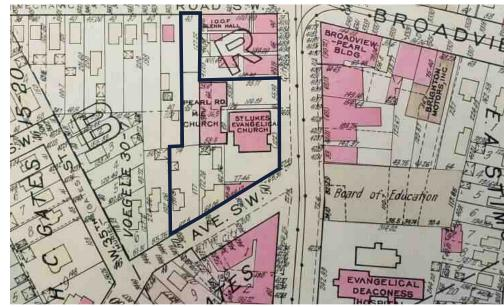
Old Brooklyn Timeline



Pearl + Memphis Masterplan


Historic Images







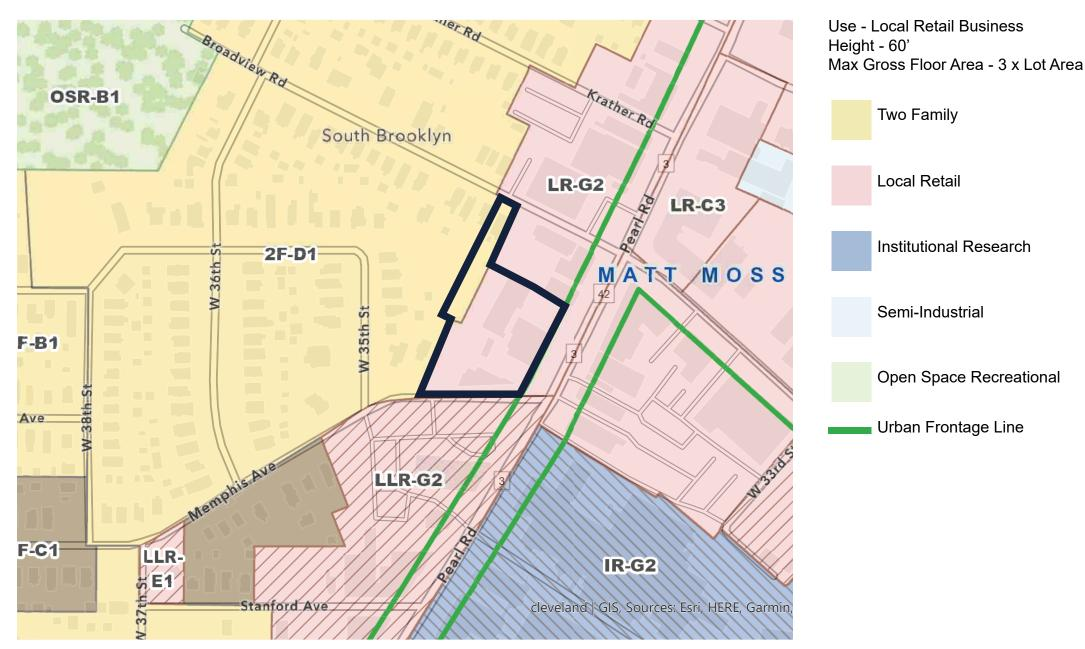




Pearl + Memphis Masterplan

Δ

Zoning Information



Features required on principal frontage:

Porch, terrace or lightwell, forecourt, stoop, shopfront, gallery, arcade

Front Yard Depth (Principal street frontage):

0 ft. min, 8 ft. max

Front Yard Depth (Secondary street frontage):

0 ft. min, 6 ft. max

Interior Side Yard Depth:

0 ft. min

Rear Yard Depth:

3 ft. min

First-story glazing, non-residential; principal and secondary street: 75% min. of the frontage buildout between 3' and 8' above grade (excluding streetscreens) shall be transparent windows and doors

Frontage build-out; principal street frontage: 80% min. of principal street frontage; 20% of this requirement may be met with a streetscreen

Streetscreens shall be masonry and min. 3.5' in height

Floor area ratio:

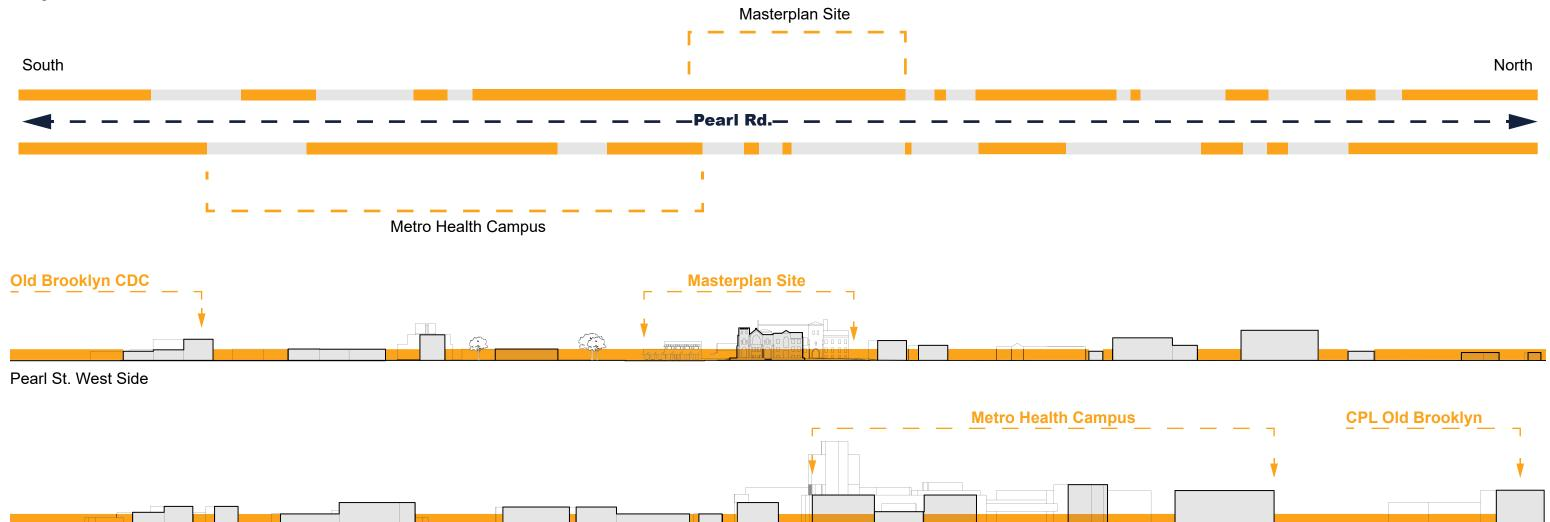
No max

First-story glazing, residential: principal and secondary street: 45% min. of the frontage buildout between 3' and 8' above grade shall be transparent windows and doors.

Pearl + Memphis Masterplan


Urban Fabric

Diagrams represent the walkability of each side of the street. The orange color represents urban gaps, while the gray color represents buildings along the street.



Pearl St. East Side

Context Photos
















Pearl + Memphis Masterplan

St. Luke's Conditions








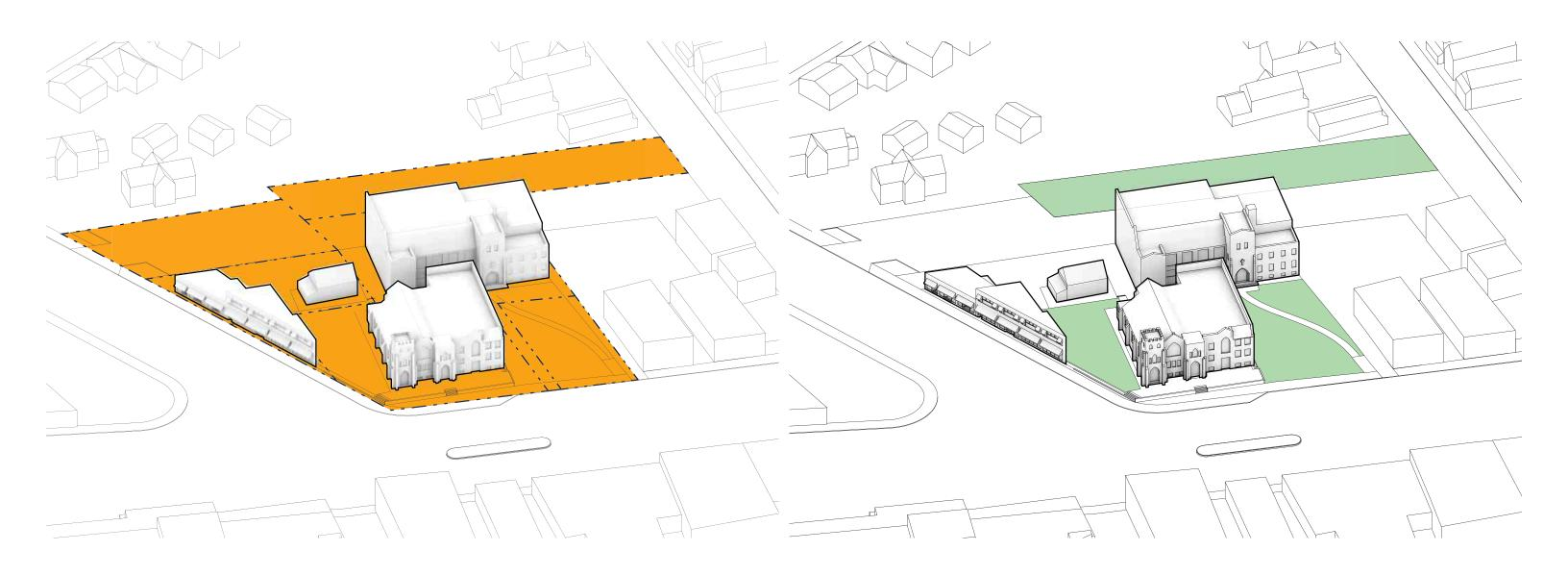




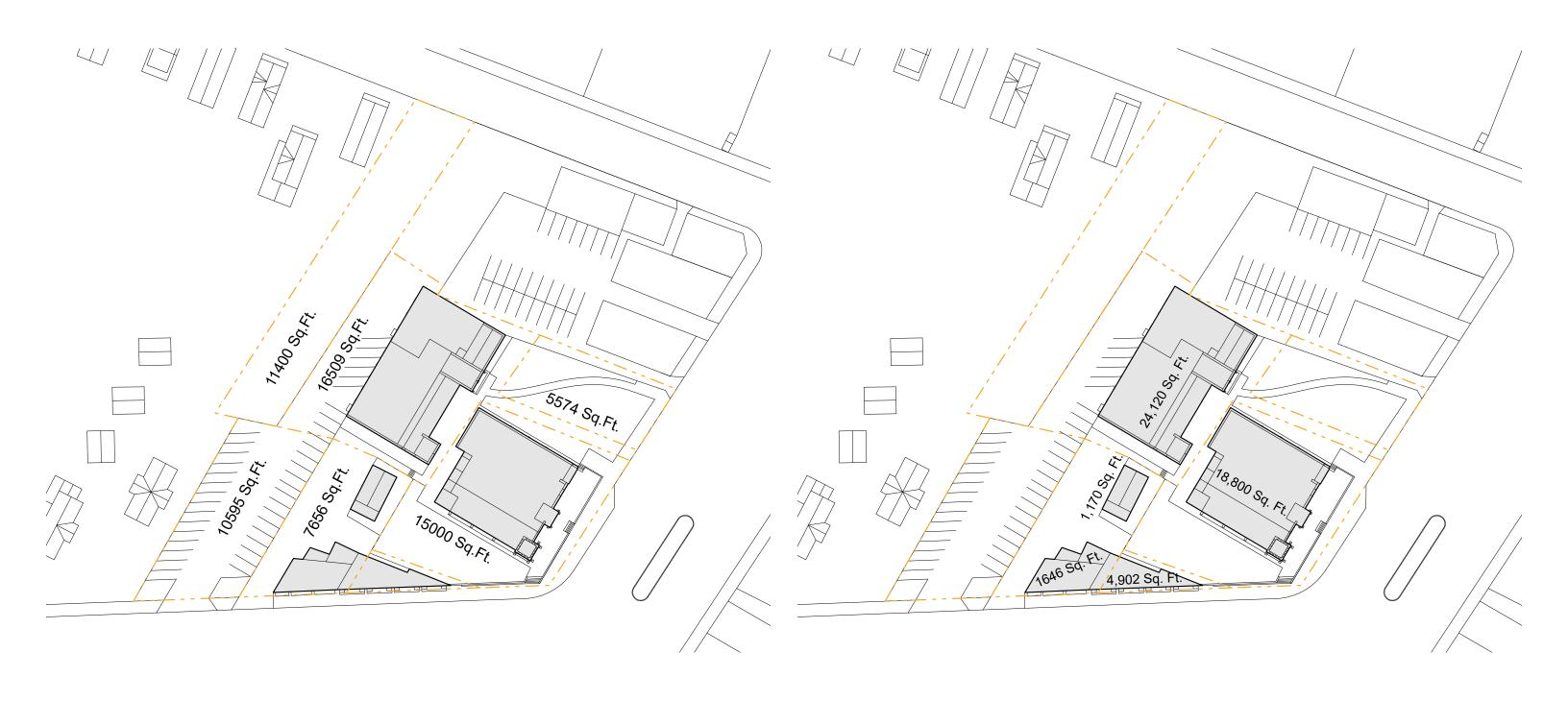




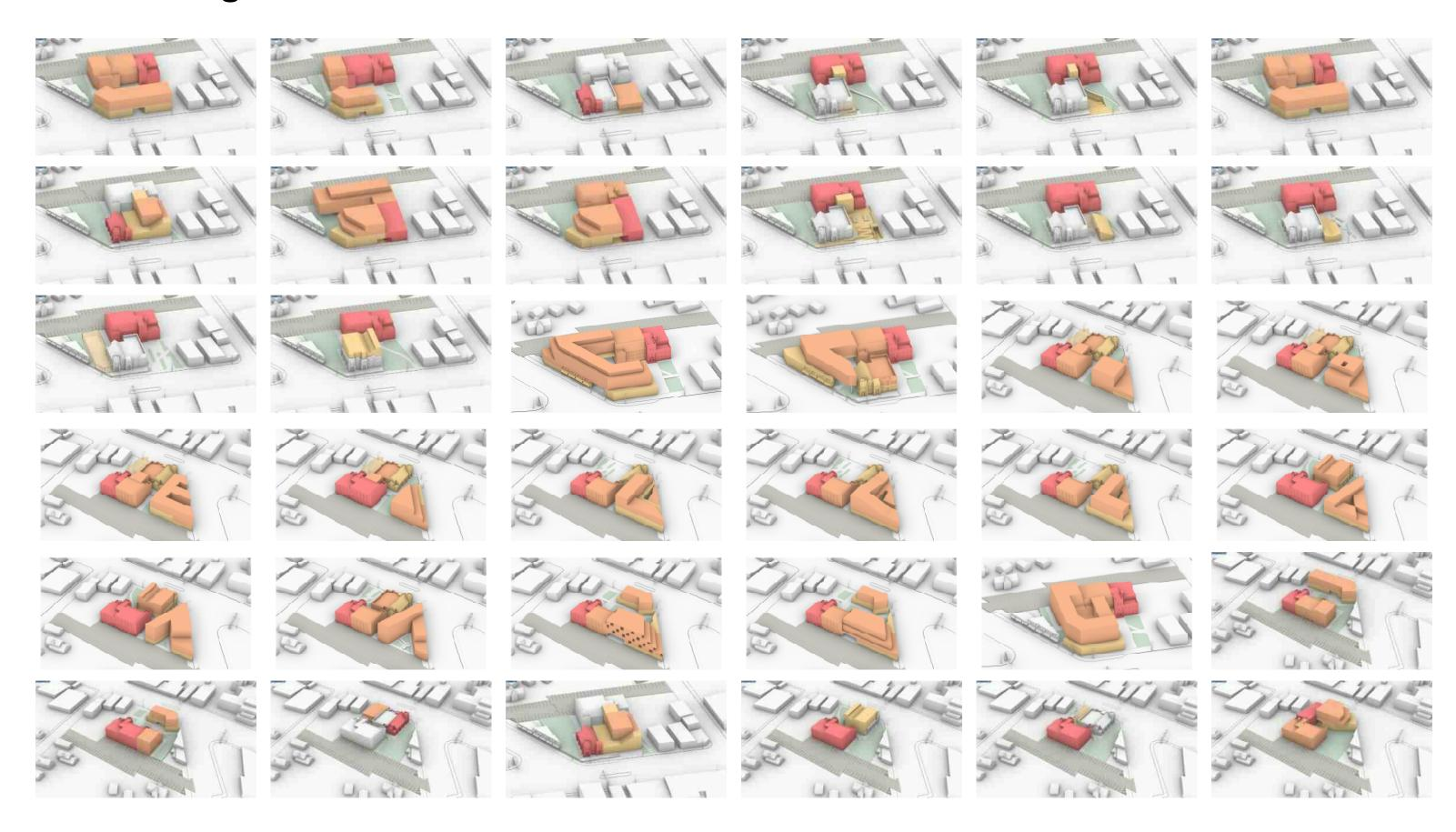
Parcels + Greenspace



Parcel + Building Areas



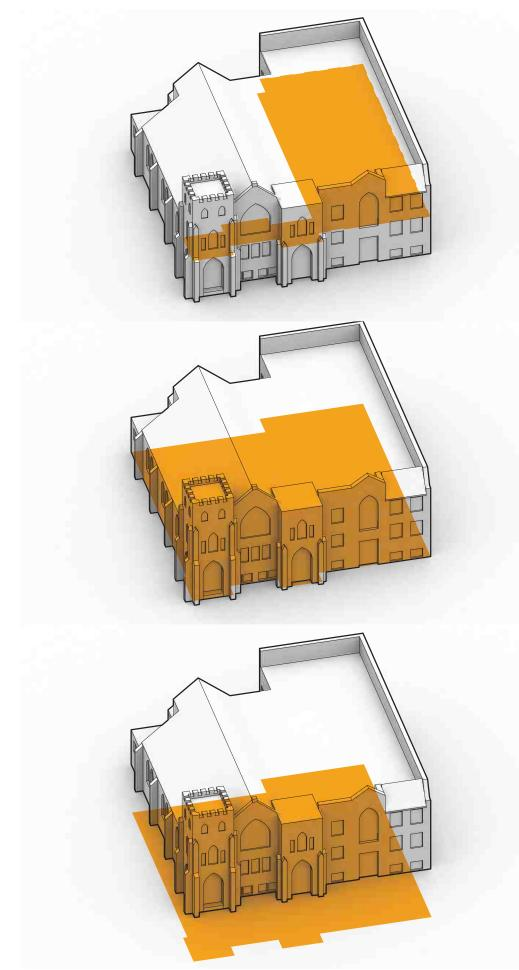
Envisioning a Future



Scenario: Preservation

St. Luke's Floor Areas

- Second floor size and configuration difficult for re-use.
- First floor is challenged by both a drastic slope in the sanctuary and significant elevation changes on the 1925 addition side.
- Basement spaces are subdivided, present accessibility and use issues.

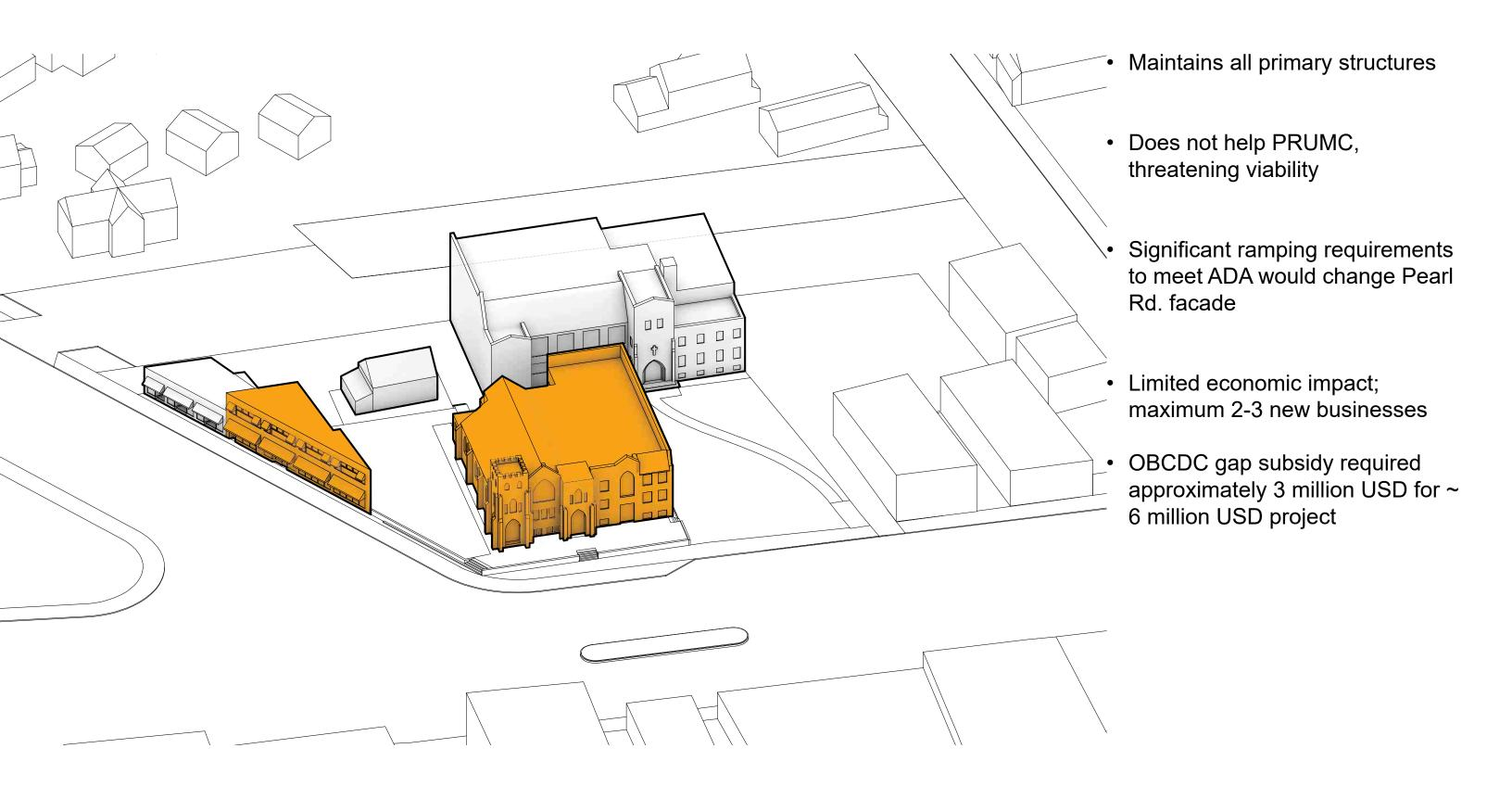


Second Floor & Mezzanine: 4000 sq.ft.

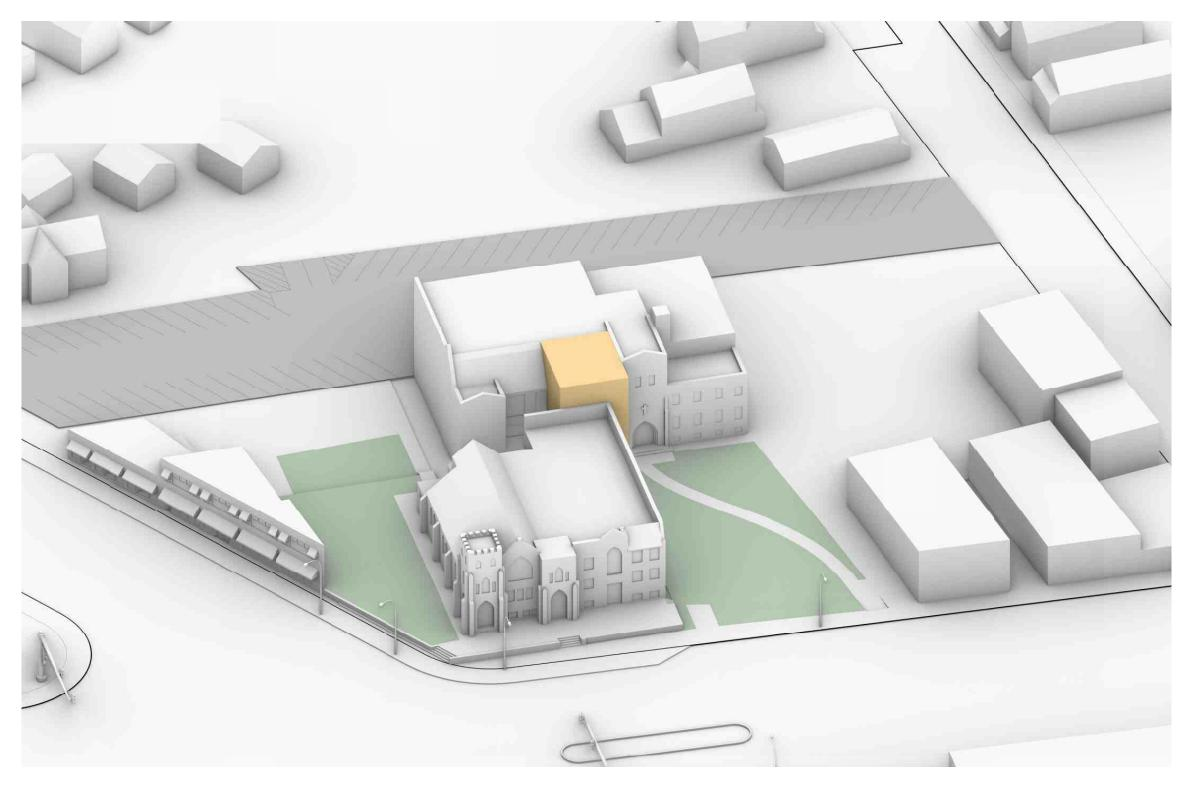
First Floor: 7400 sq.ft.

Basement: 7400 sq.ft.

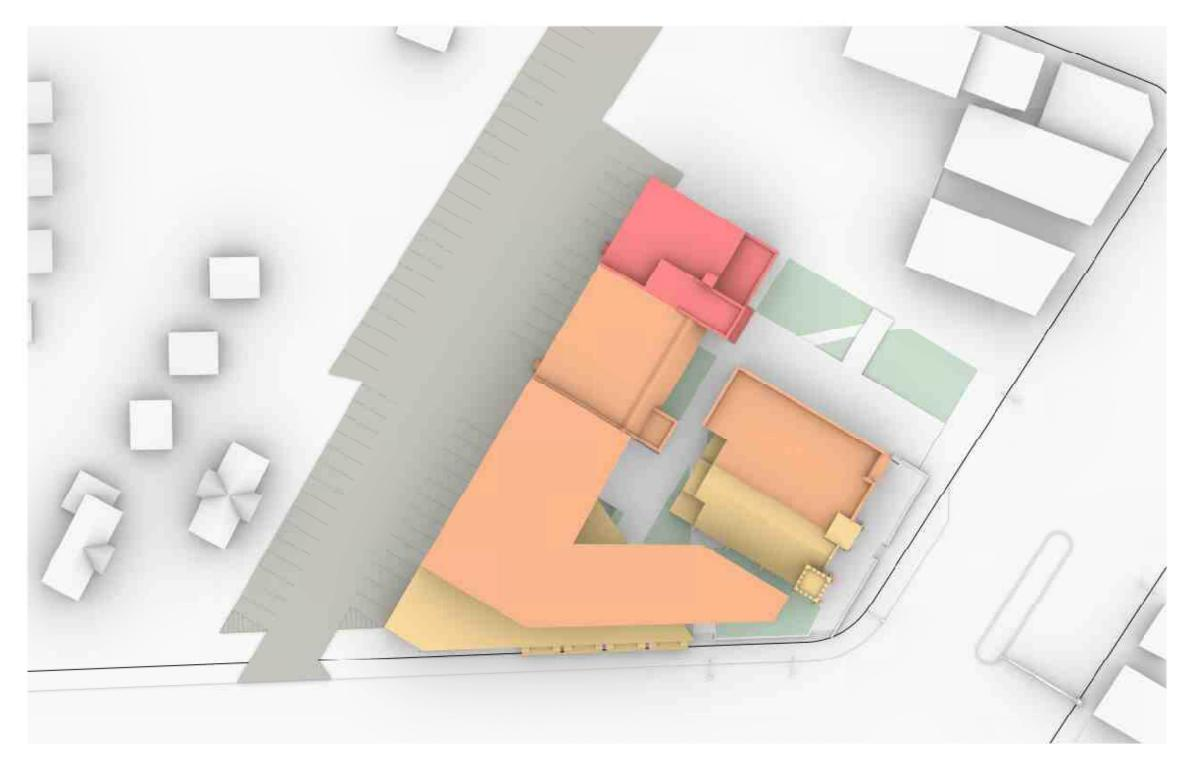
Scenario: Preservation



Scenario: Preservation + PRUMC Linkage



- Maintains all primary structures
- Establishes a pathway forward for PRUMC existing; financial burden remains
- Significant ramping requirements to meet ADA would change Pearl Rd. facade
- Limited economic impact; maximum 2-3 new businesses.
- OBCDC subsidy required between 2 & 3 million USD for ~ 5 Million USD project.



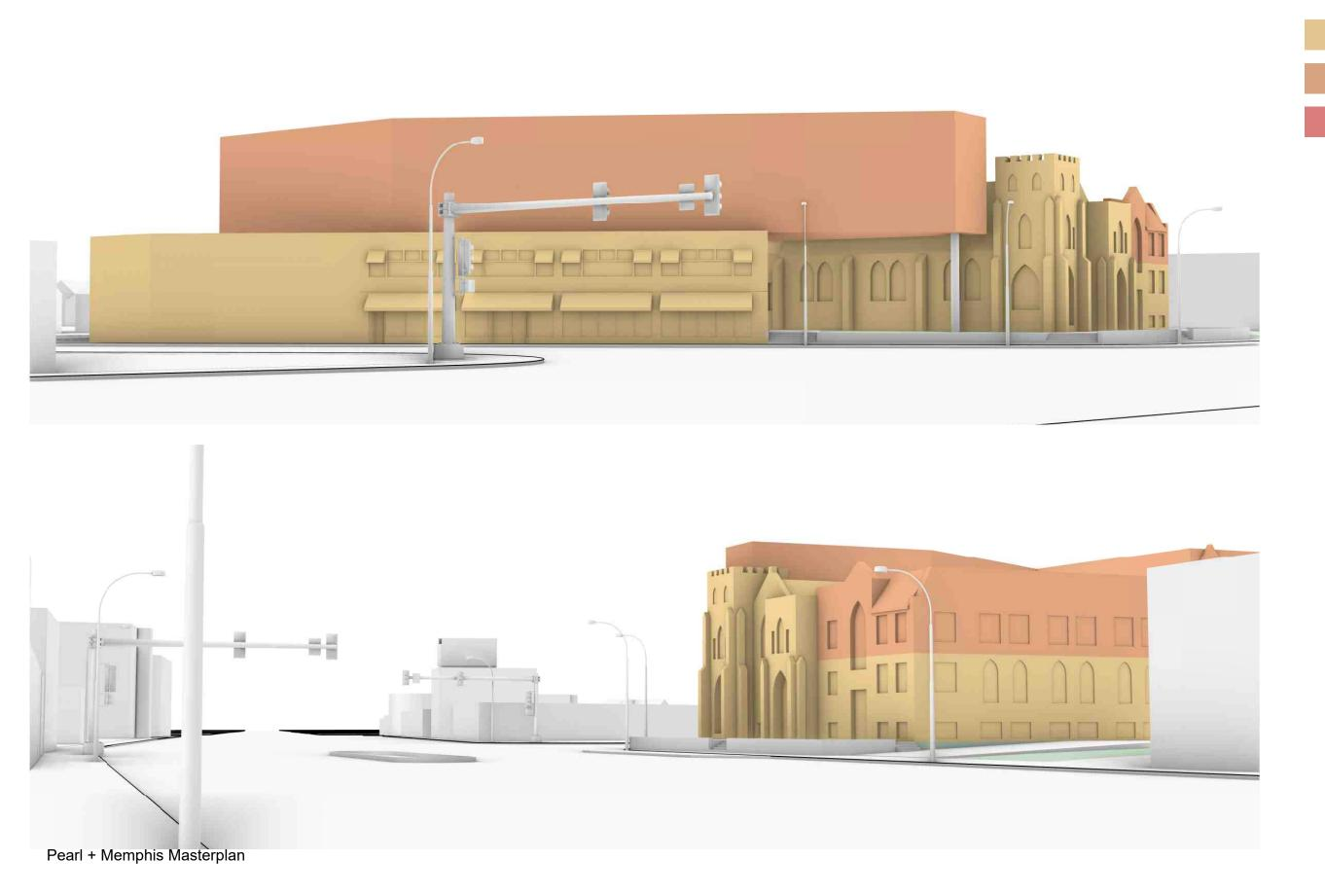
- Maintains all primary structures.
- Best scenario for PRUMC operations, visibility & long-term viability.
- Significant ramping requirements to meet ADA would change Pearl Rd. facade.
- Significant economic impact;
 2-3 new businesses & 35-50 apartments.
- OBCDC subsidy required estimated at 3 million USD for a ~ 25 million USD project.



Pearl + Memphis Masterplan 16

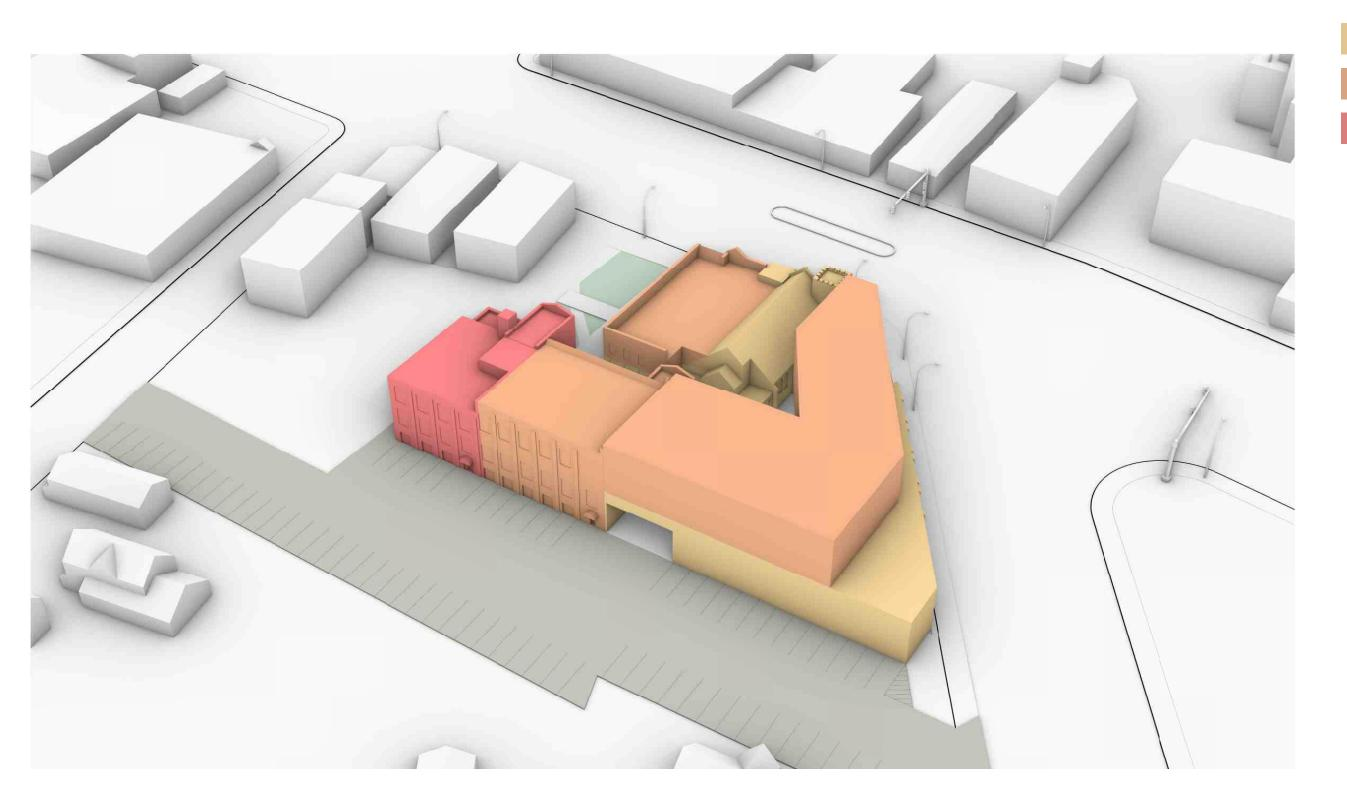
Retail

Residential



Retail

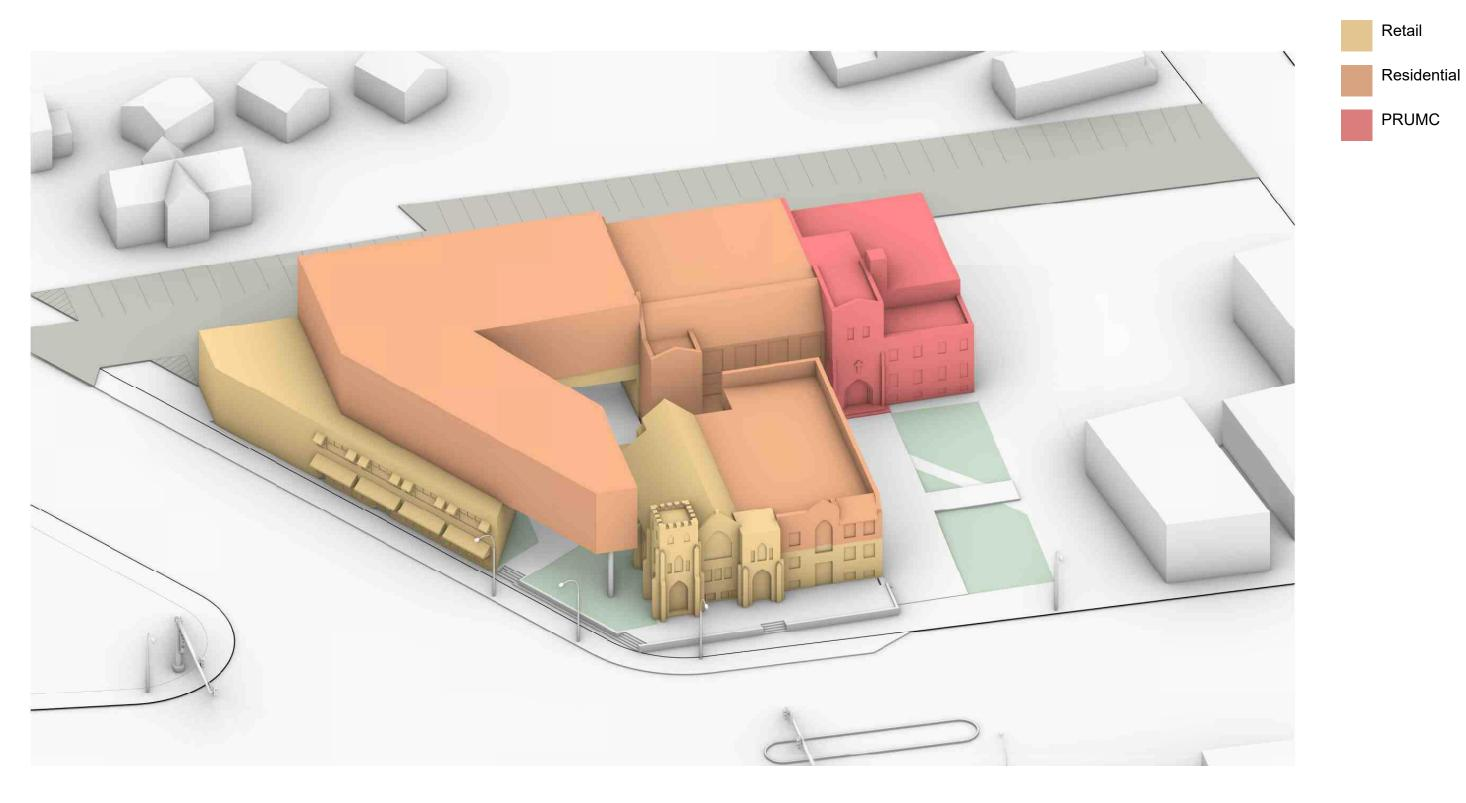
Residential

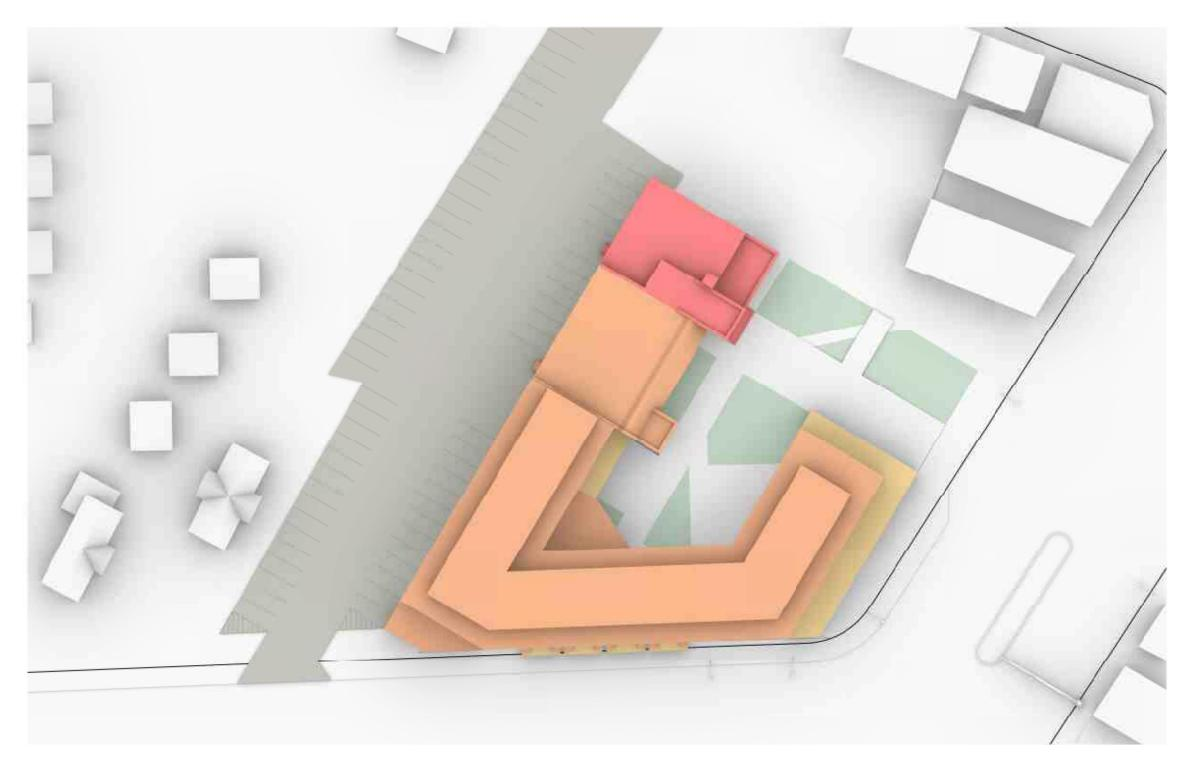


Pearl + Memphis Masterplan 18

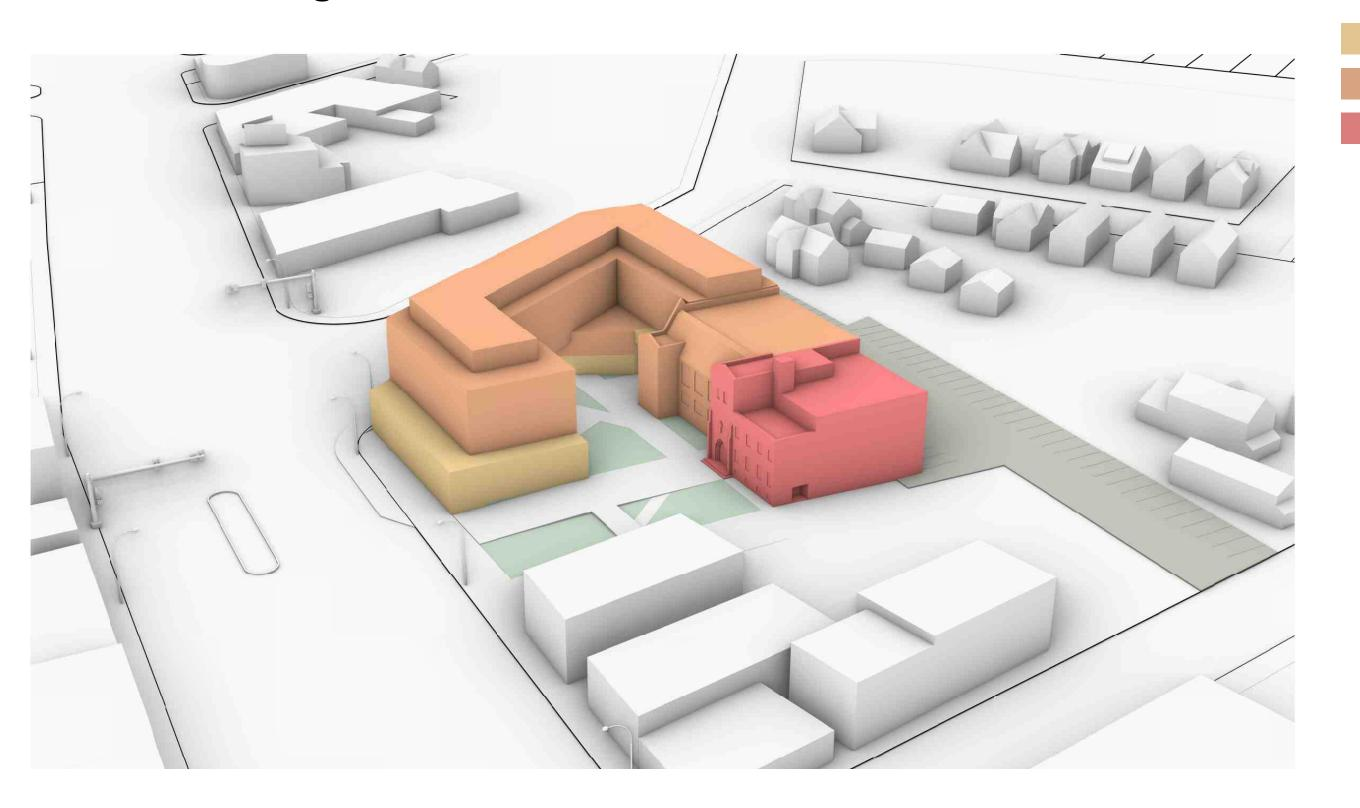
Retail

Residential





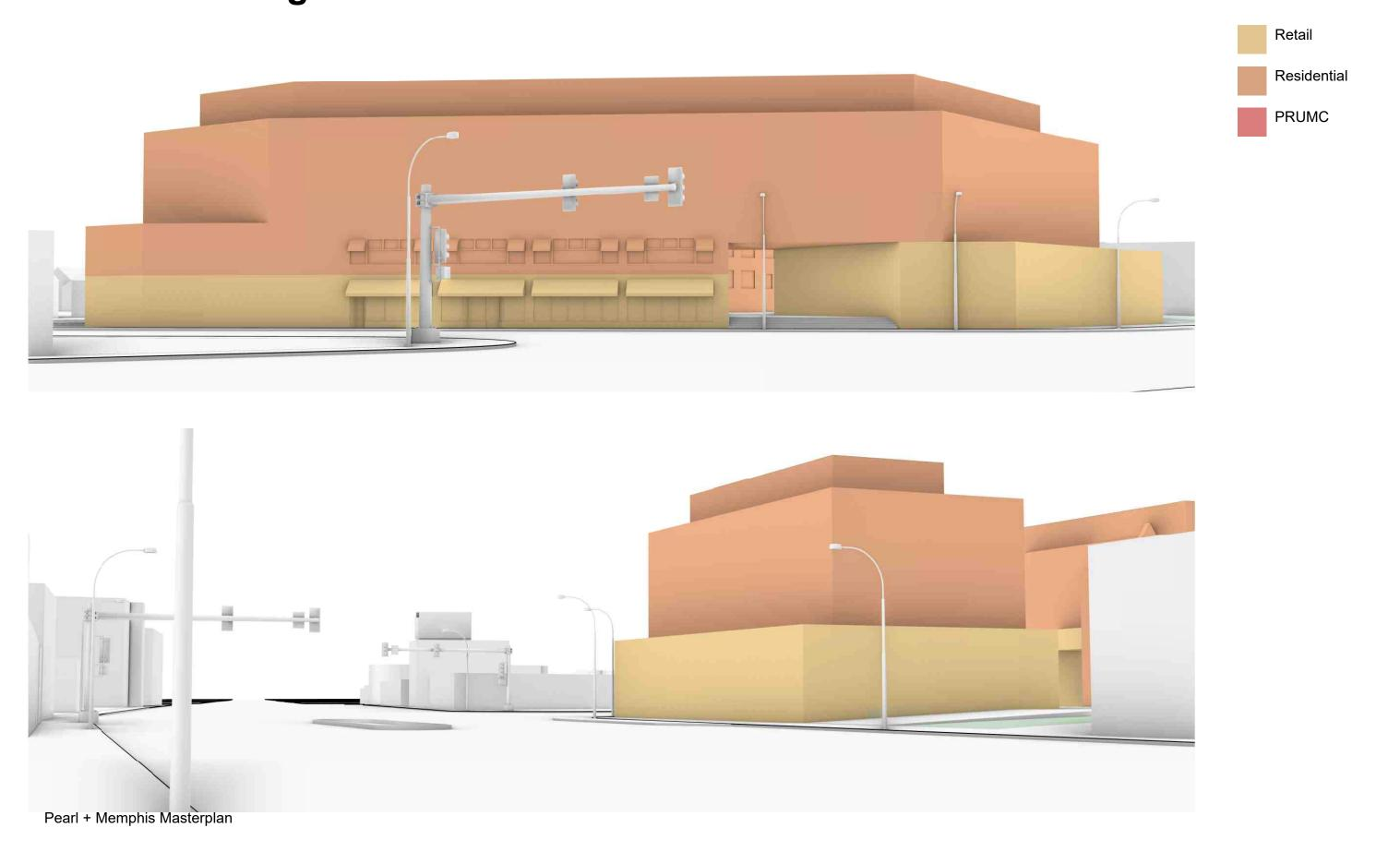
- Lose St. Luke's structure
- Best scenario for PRUMC operations, visibility & long-term viability.
- Transformation of the community gathering space.
- Significant economic impact; 4-6 new businesses & 55-70 apartments.
- Limited or no OBCDC subsidy needed for a ~ 25 million USD project.

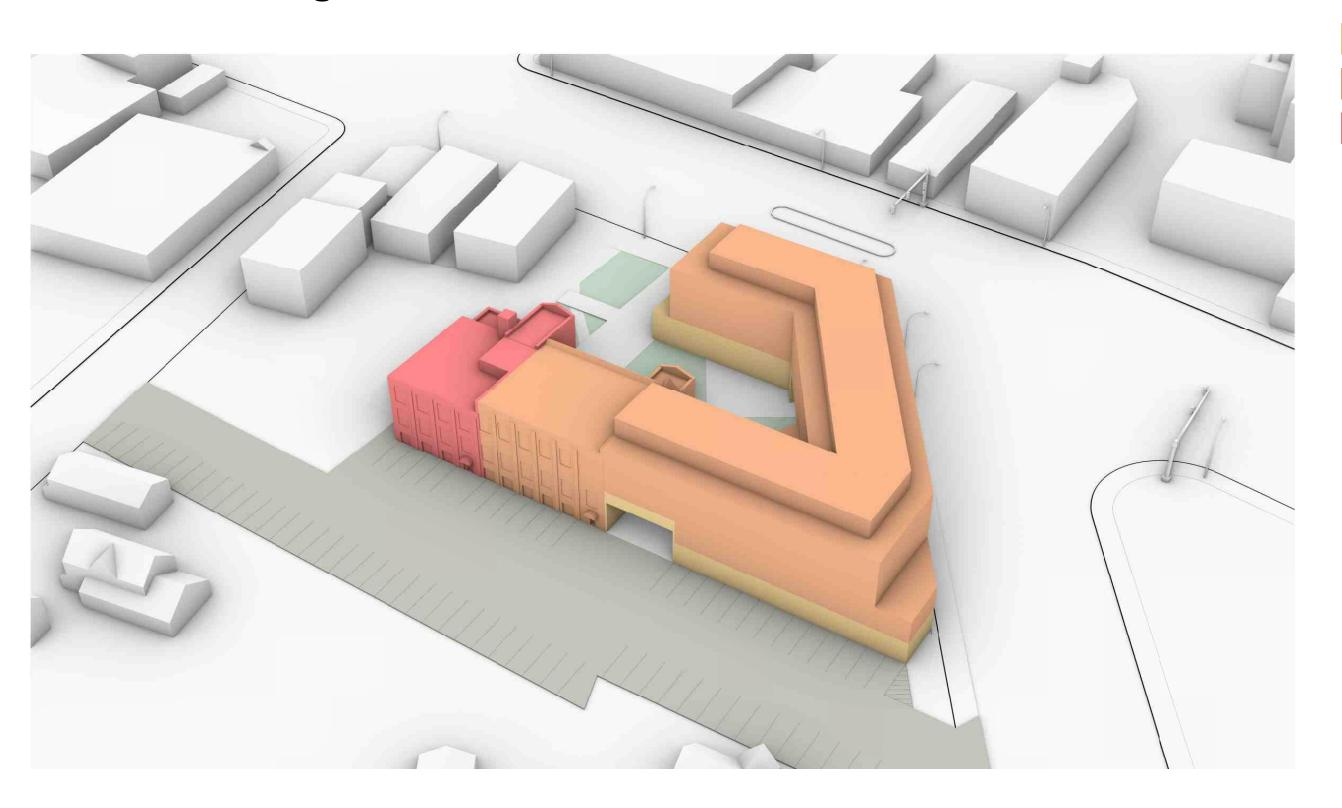


Pearl + Memphis Masterplan 21

Retail

Residential

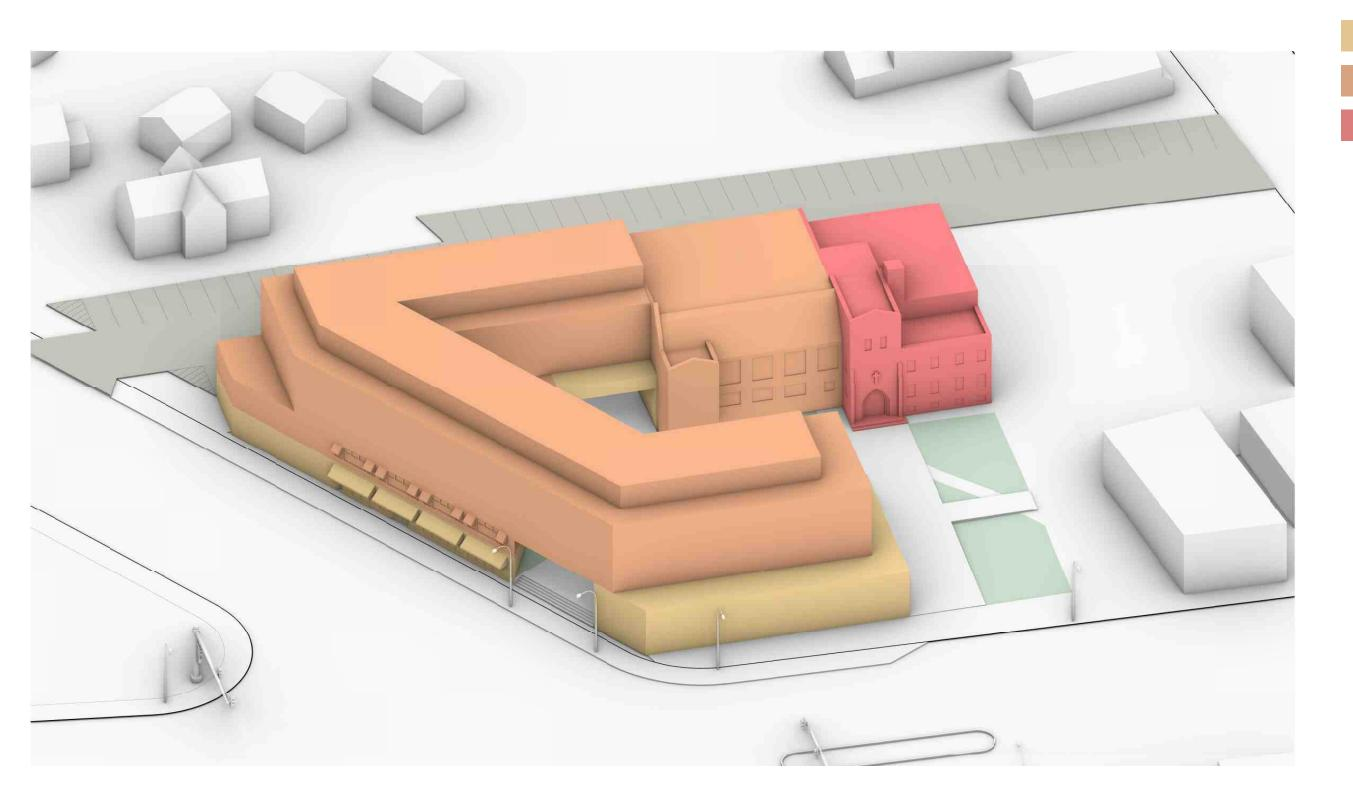




Pearl + Memphis Masterplan 23

Retail

Residential

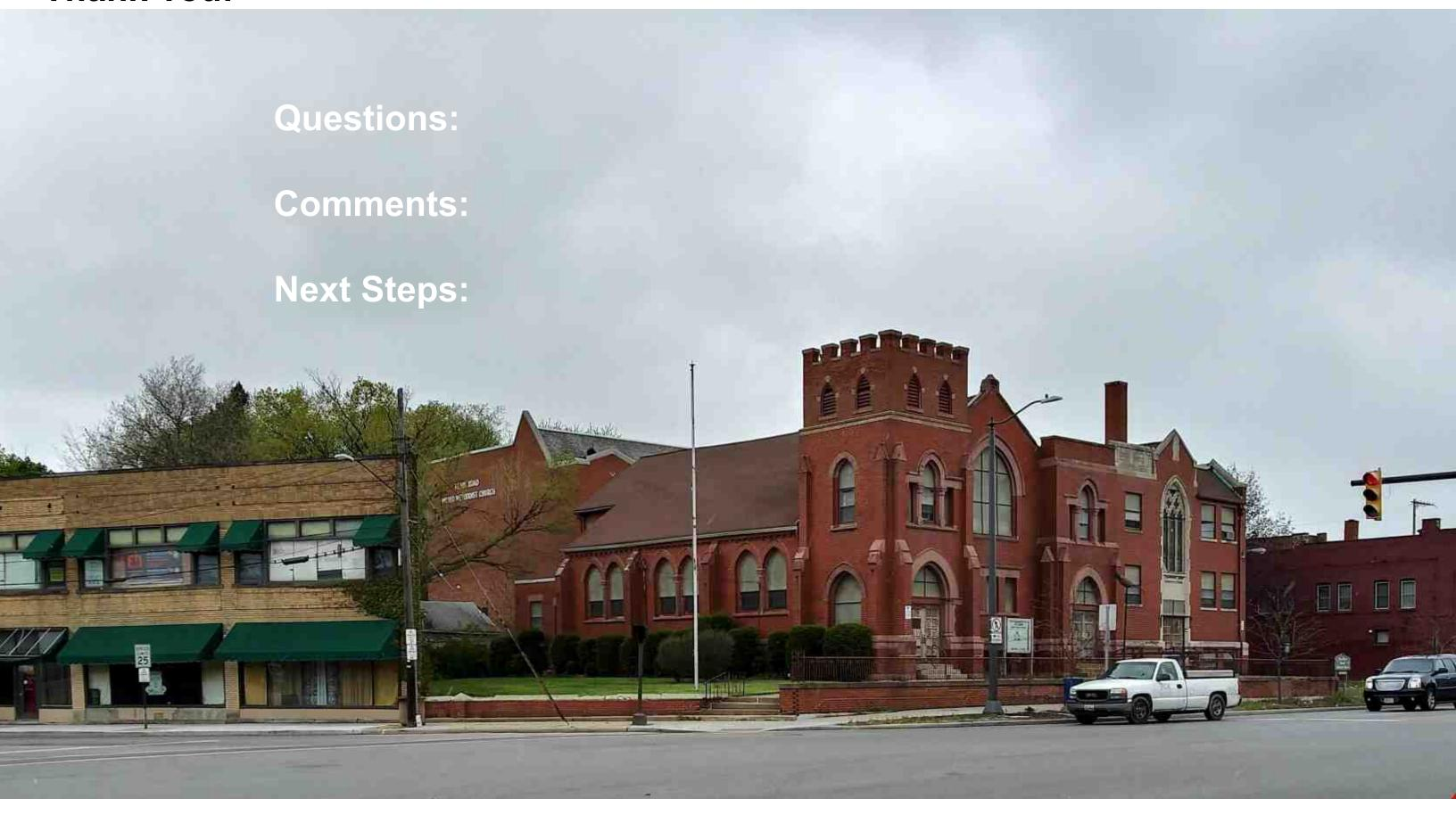


Pearl + Memphis Masterplan 24

Retail

Residential

Thank You!



Near West Design Review Case

EVELAND OF STREET OF STREE

March 5, 2021

NW2021-004 – Emerson Townhomes New Construction: Seeking Final Approval

Project Address: 1500 Starkweather Avenue

Project Representative: Westleigh Harper, Horton Harper Architects

EMERSON TOWNHOMES


STARKWEATHER AVENUE & WEST 15TH STREET TREMONT

Yakira Development Corp






Vicinity Map



View of Site from Southeast



Context on North side of Starkweather, East of Site



View East towards W15th Street & Pilgrim Church



View North on W15th Street

Context



Existing Parcel Plan Scale: 1" - 25'-0" N>

Scale: 1" - 25'-0" N>



Sunrise View from Starkweather



View from W15th & Starkweather



W15th Street Units



W15th Street View



Aerial



Starkweather Units




Starkweather Unit Living Room



Starkweather Unit Kitchen




Starkweather Unit Master Bedroom




Starkweather Unit Master Bathroom



Starkweather Unit Roof Deck



West 15th Street Unit Living Room



West 15th Street Unit Master Bedroom



Smooth Finished Concrete



Fiberglass Windows

Facade Uplighting



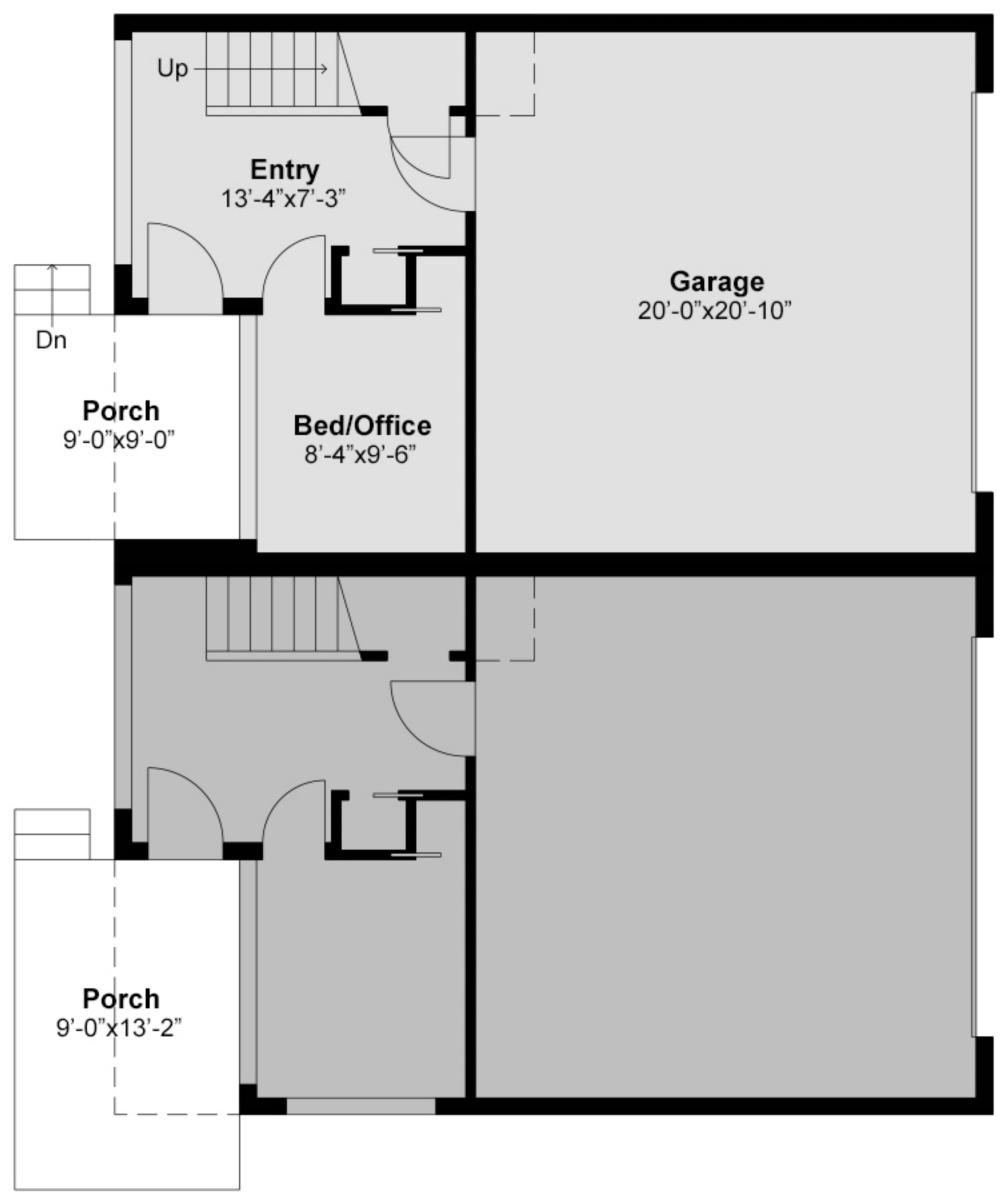
Prefinished Aluminum



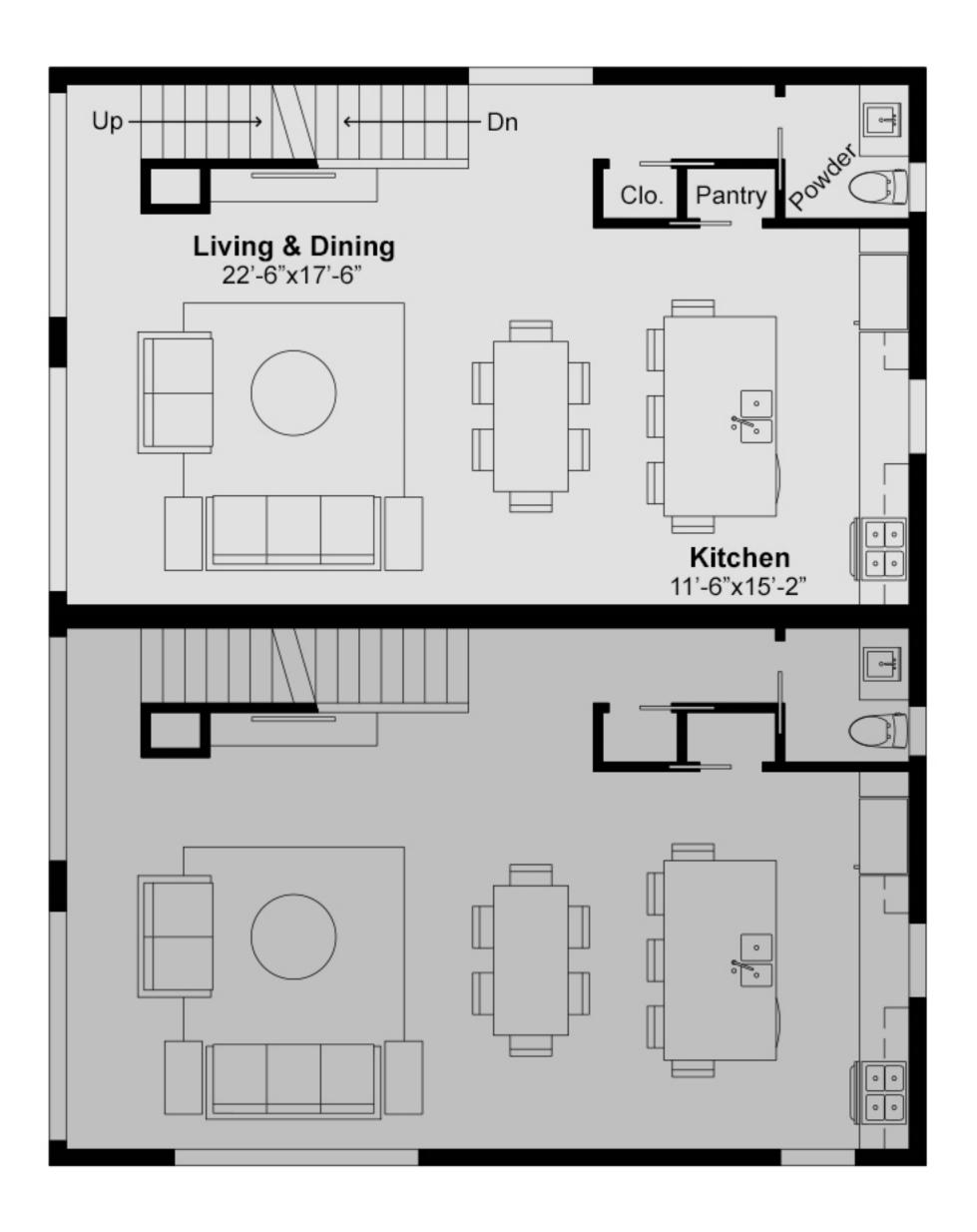
Wall Mounted Up/Down Light



Material Palette



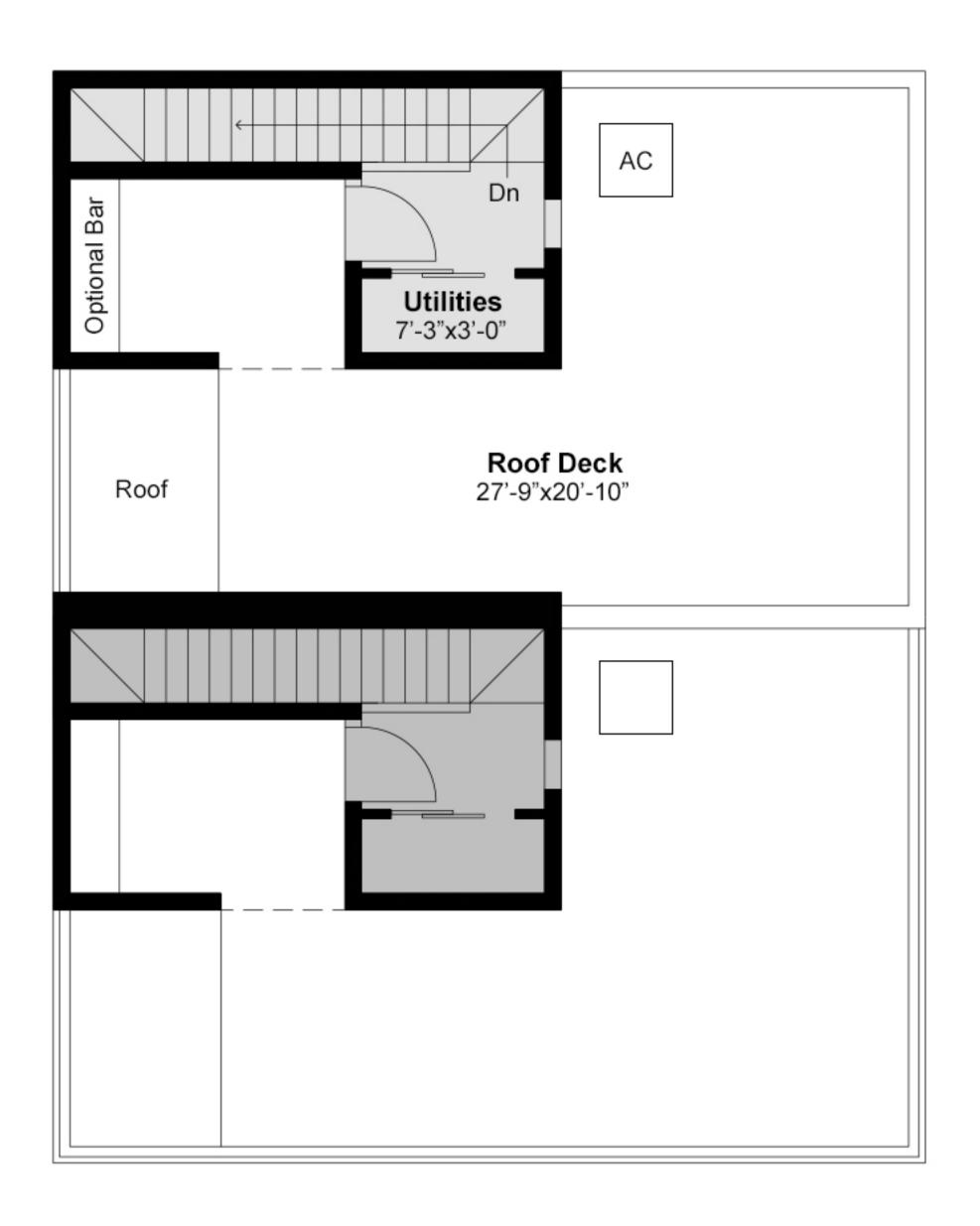
1st Floor Plan Scale: 1/8" - 1'-0" N>



2nd Floor Plan Scale: 1/8" - 1'-0" N>



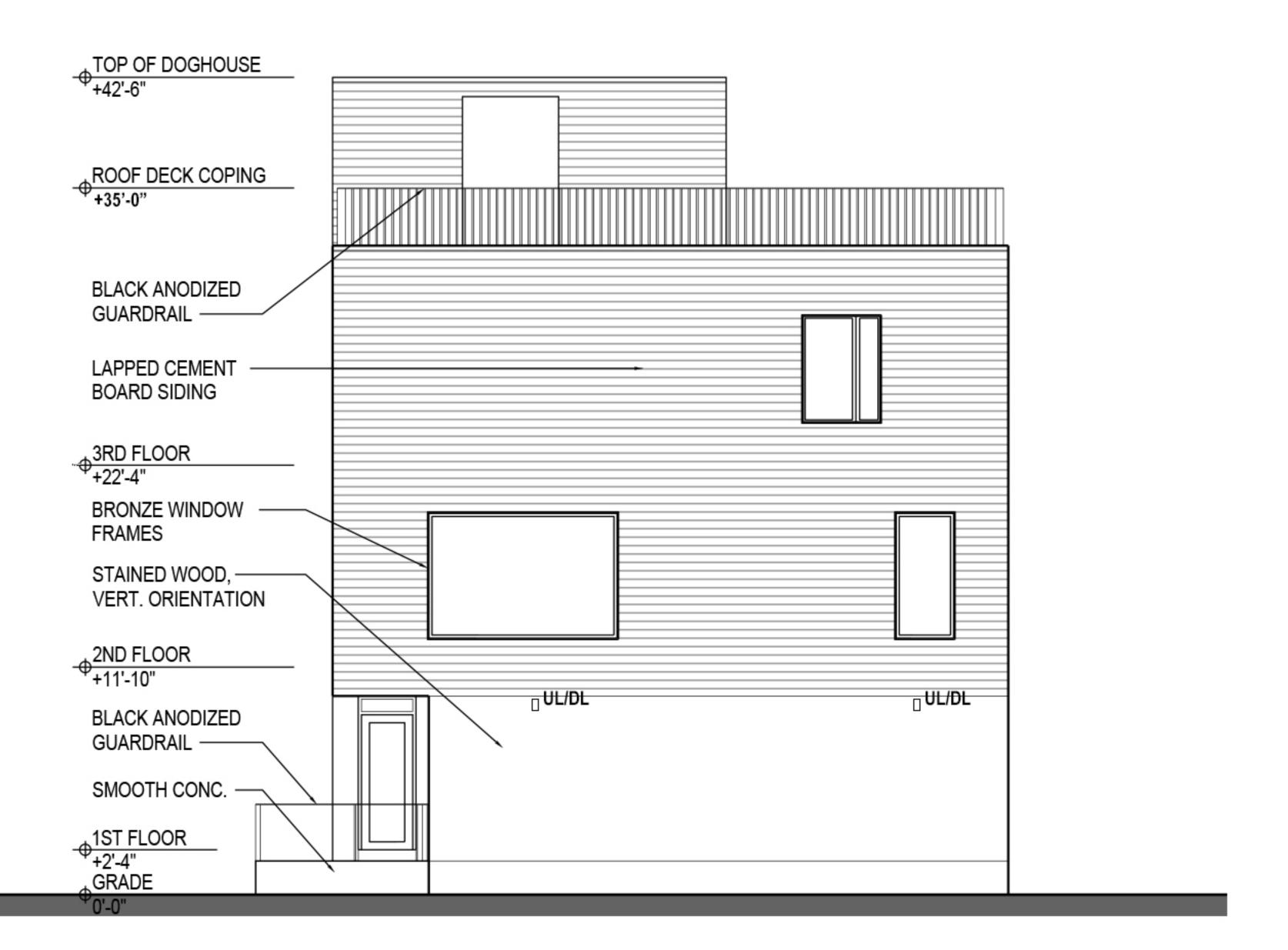
3rd Floor Plan Scale: 1/8" - 1'-0" N>



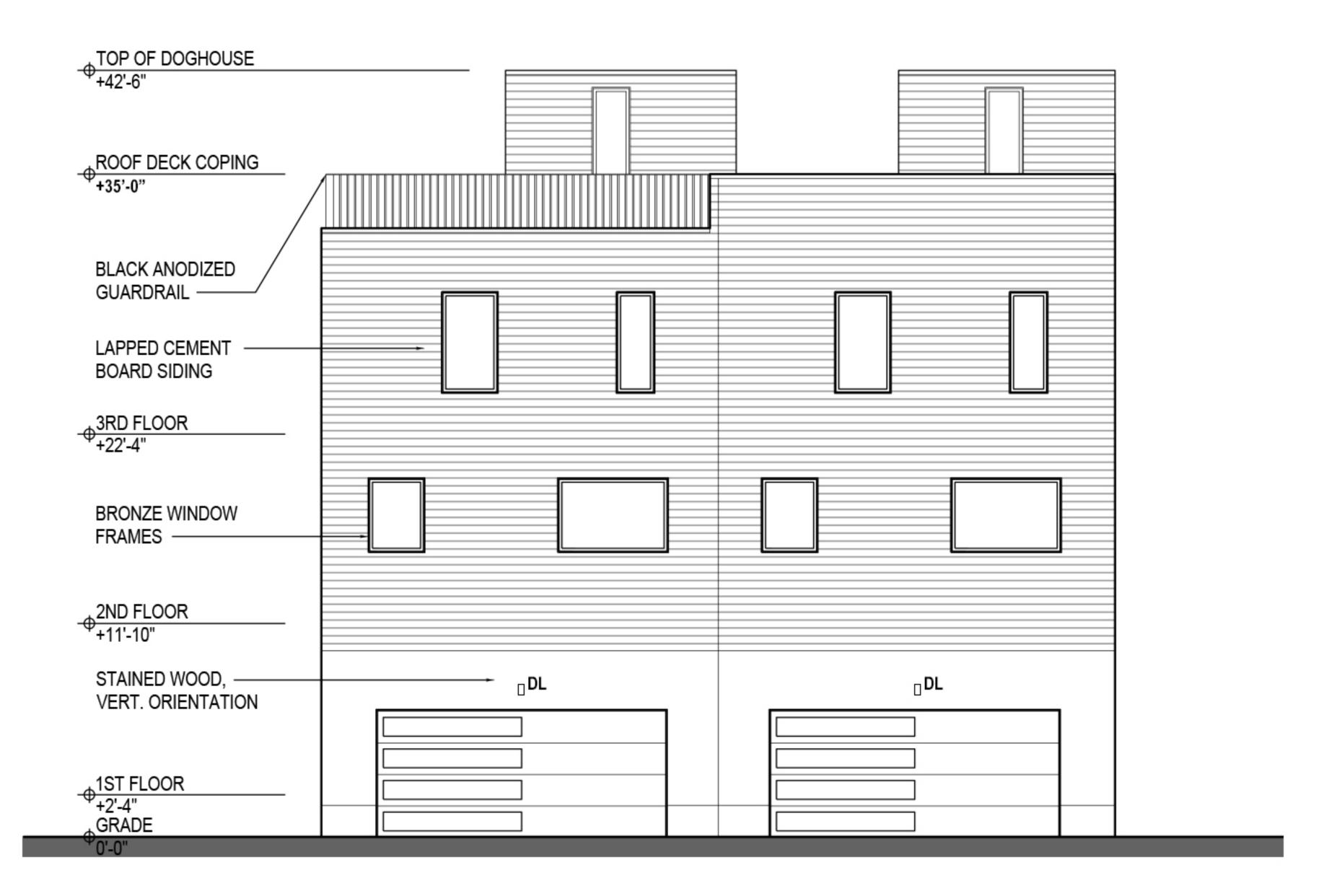
4th Floor Plan Scale: 1/8" - 1'-0" N>



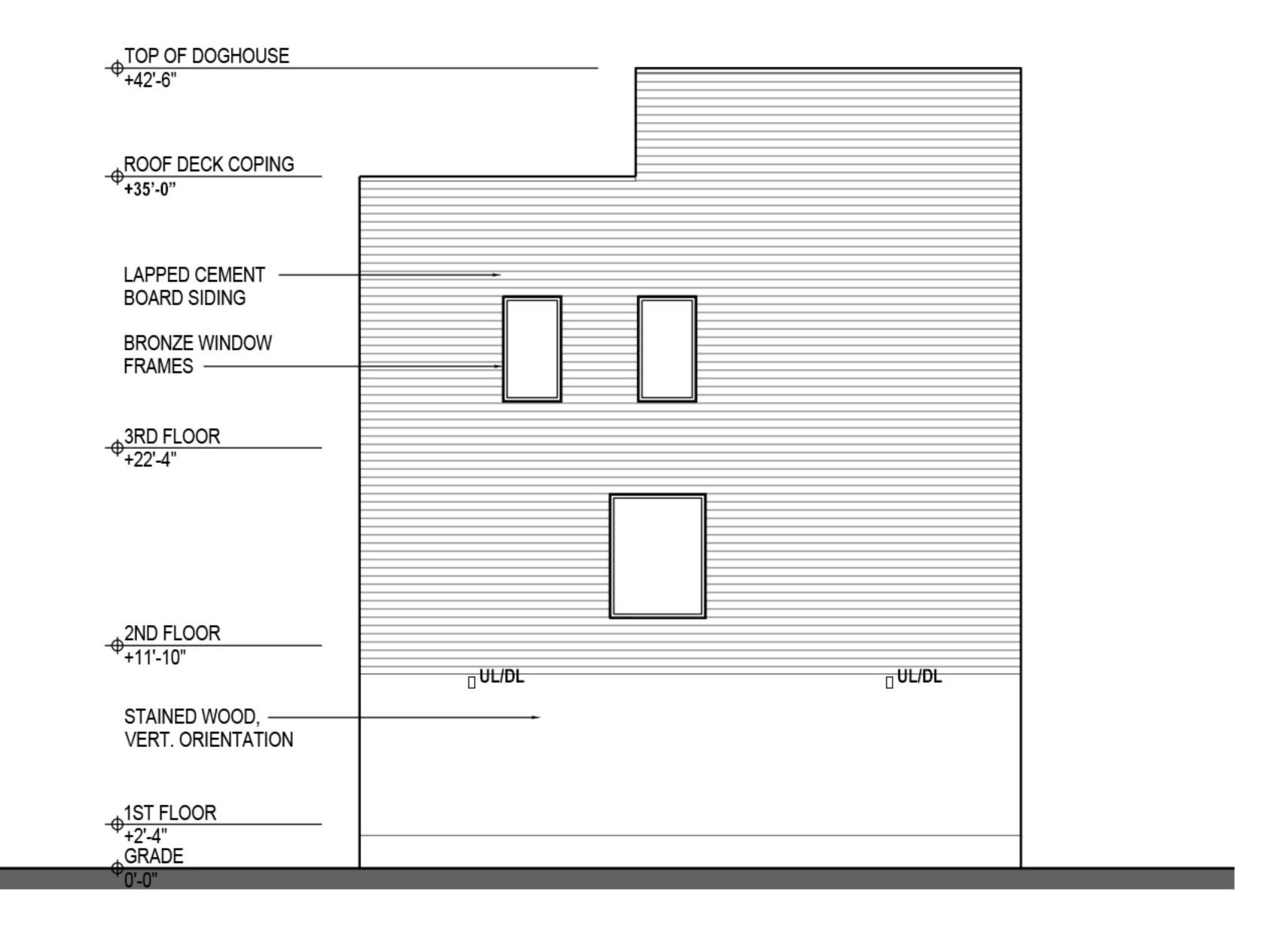
Starkweather Units South Elevation Scale: 1/8" - 1'-0"



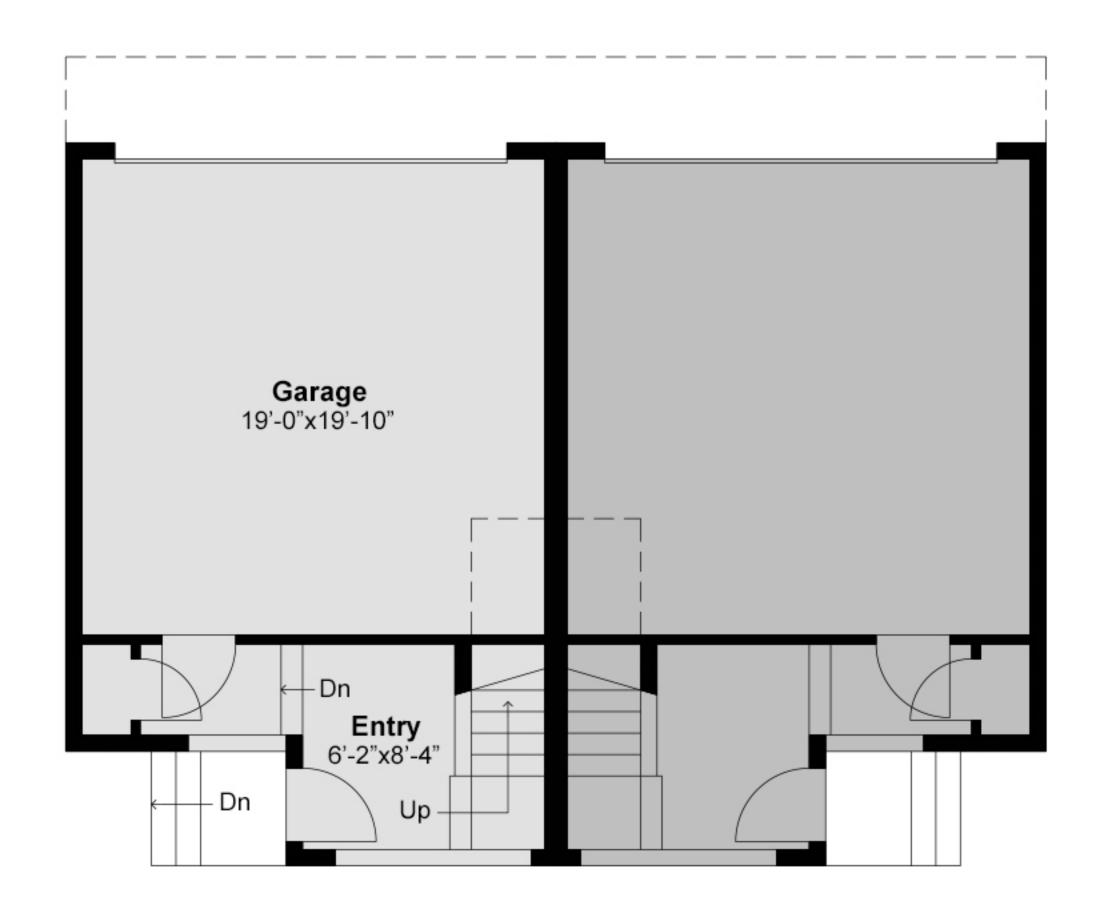
East Elevation Scale: 1/8" - 1'-0"



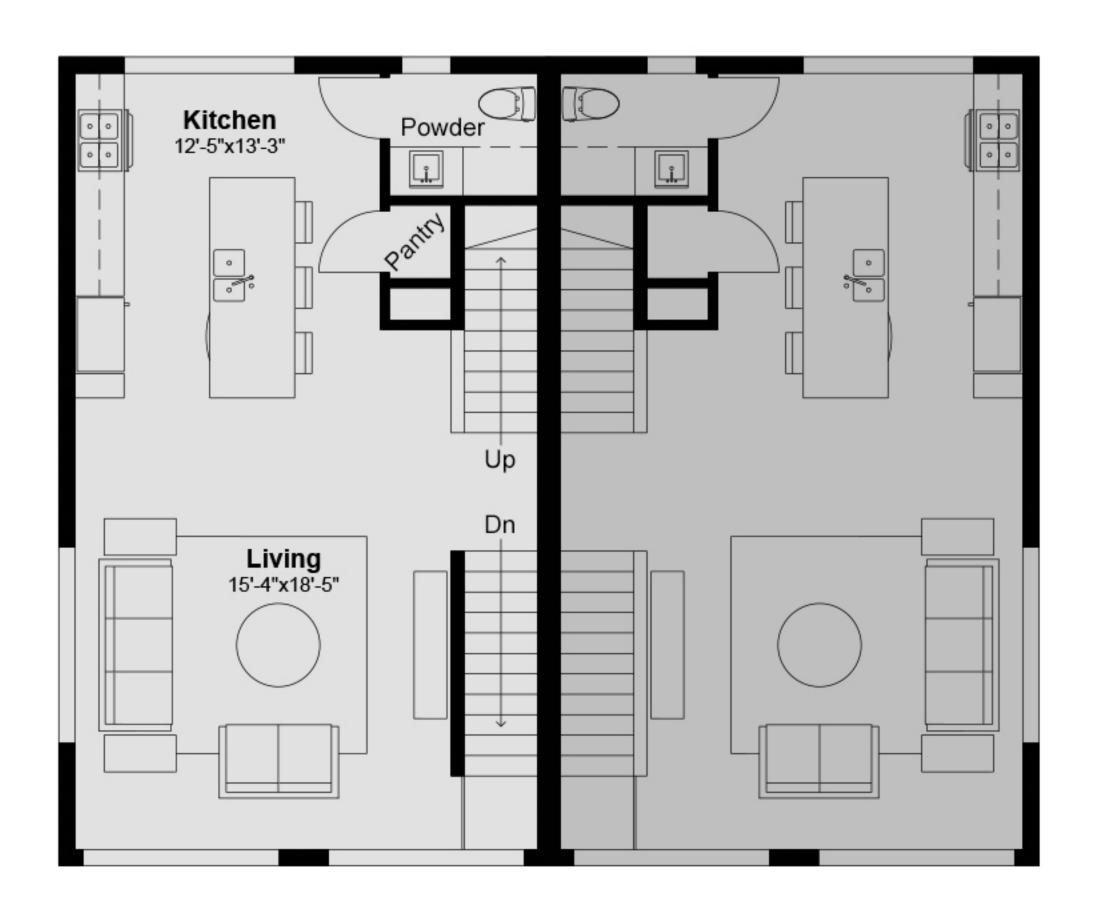
North Elevation Scale: 1/8" - 1'-0"



Starkweather Units West Elevation Scale: 1/8" - 1'-0"



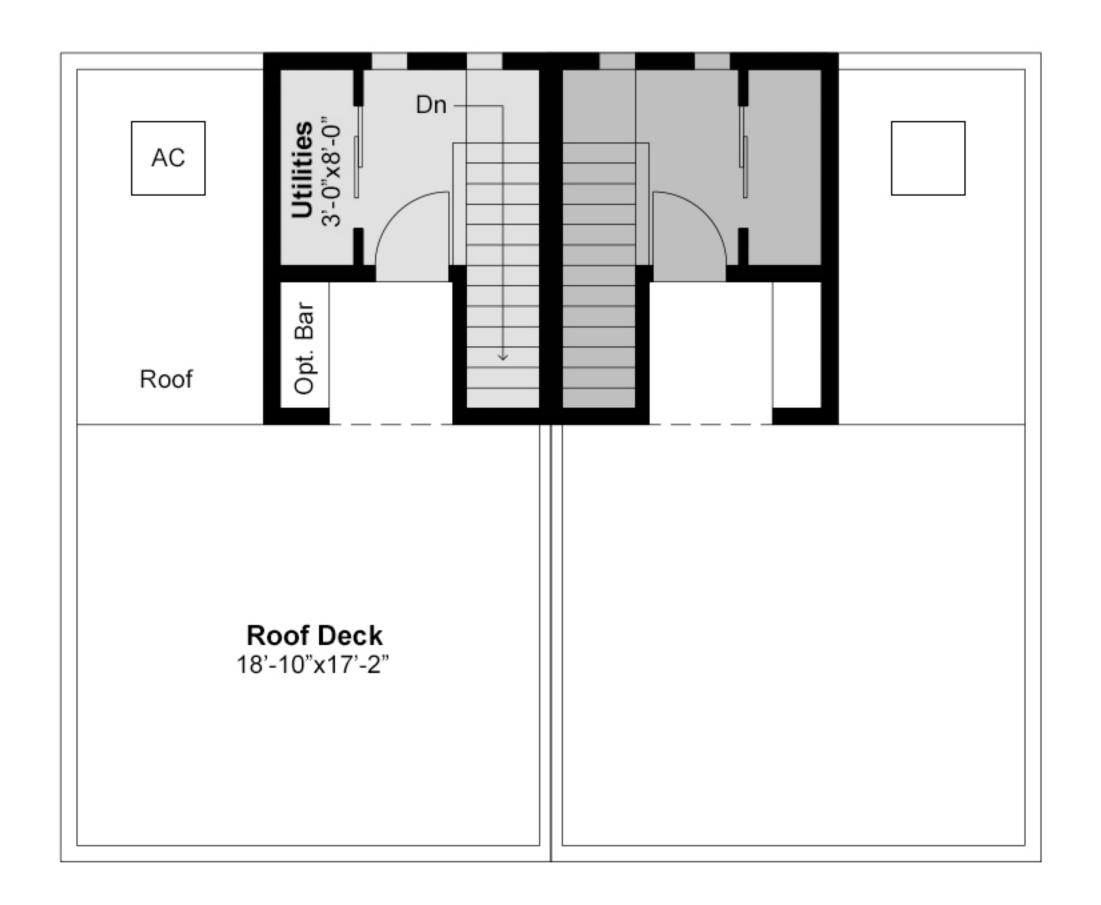
1st Floor Plan Scale: 1/8" - 1'-0" N>



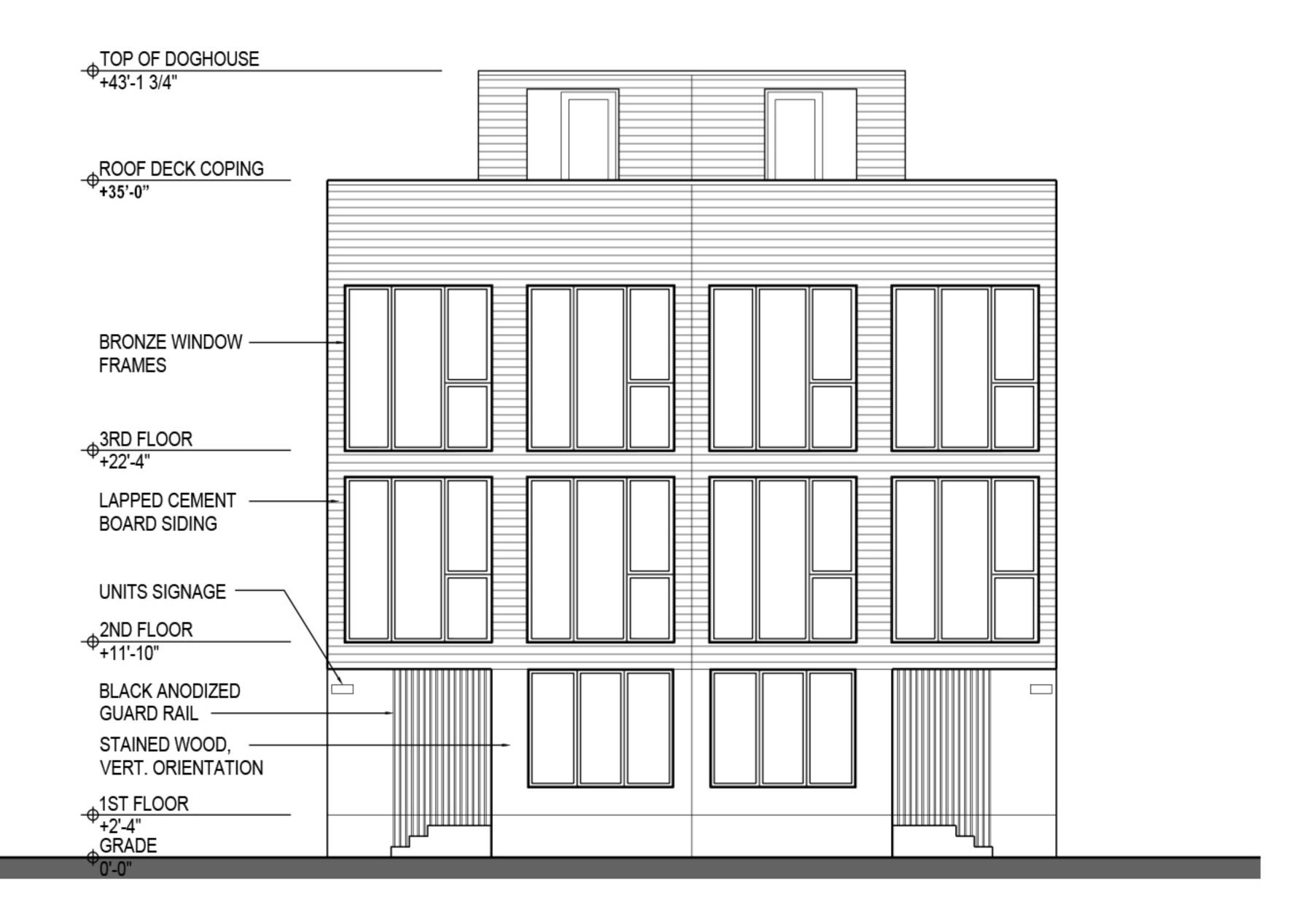
2nd Floor Plan Scale: 1/8" - 1'-0" N>



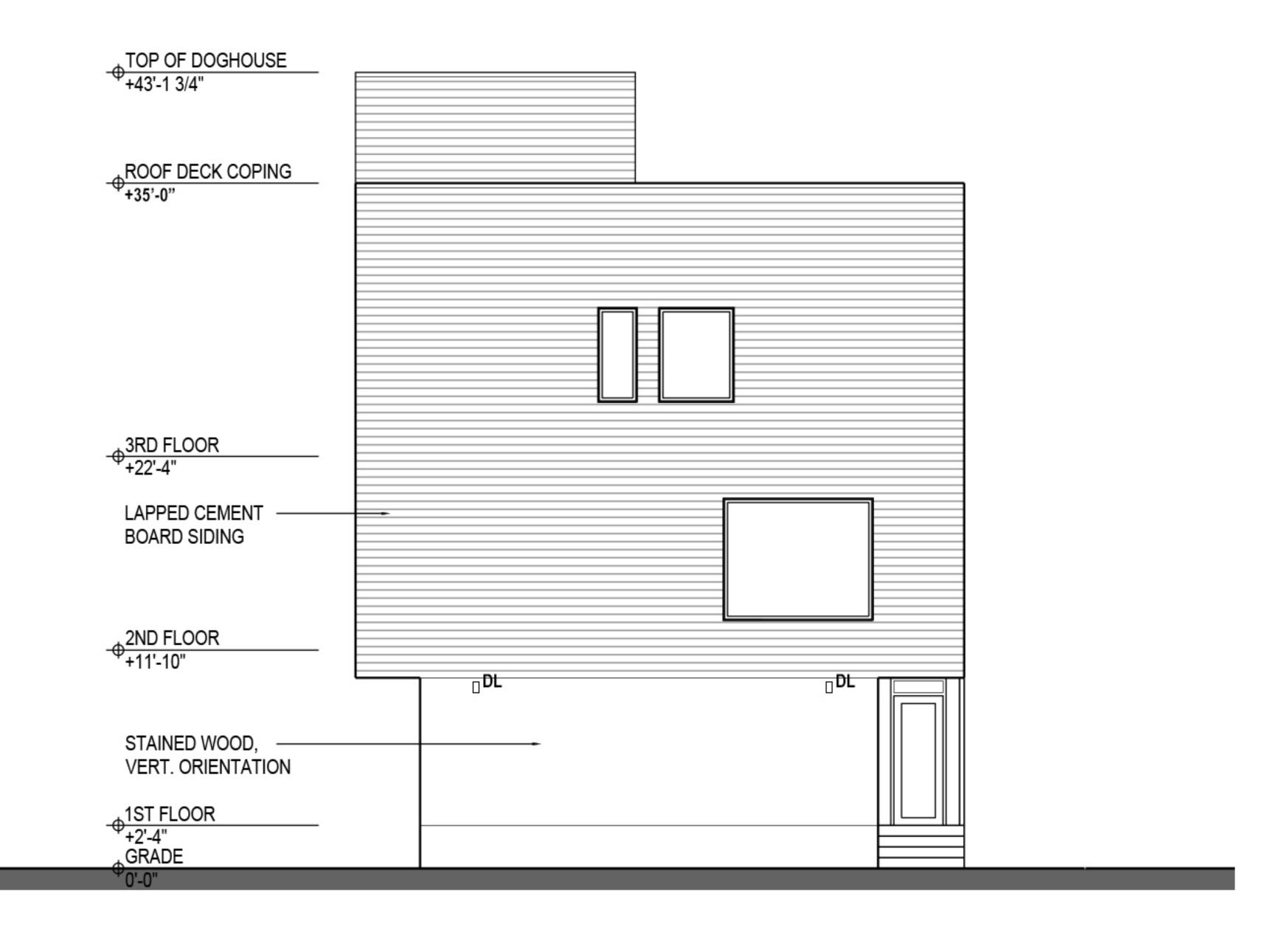
3rd Floor Plan Scale: 1/8" - 1'-0" N>



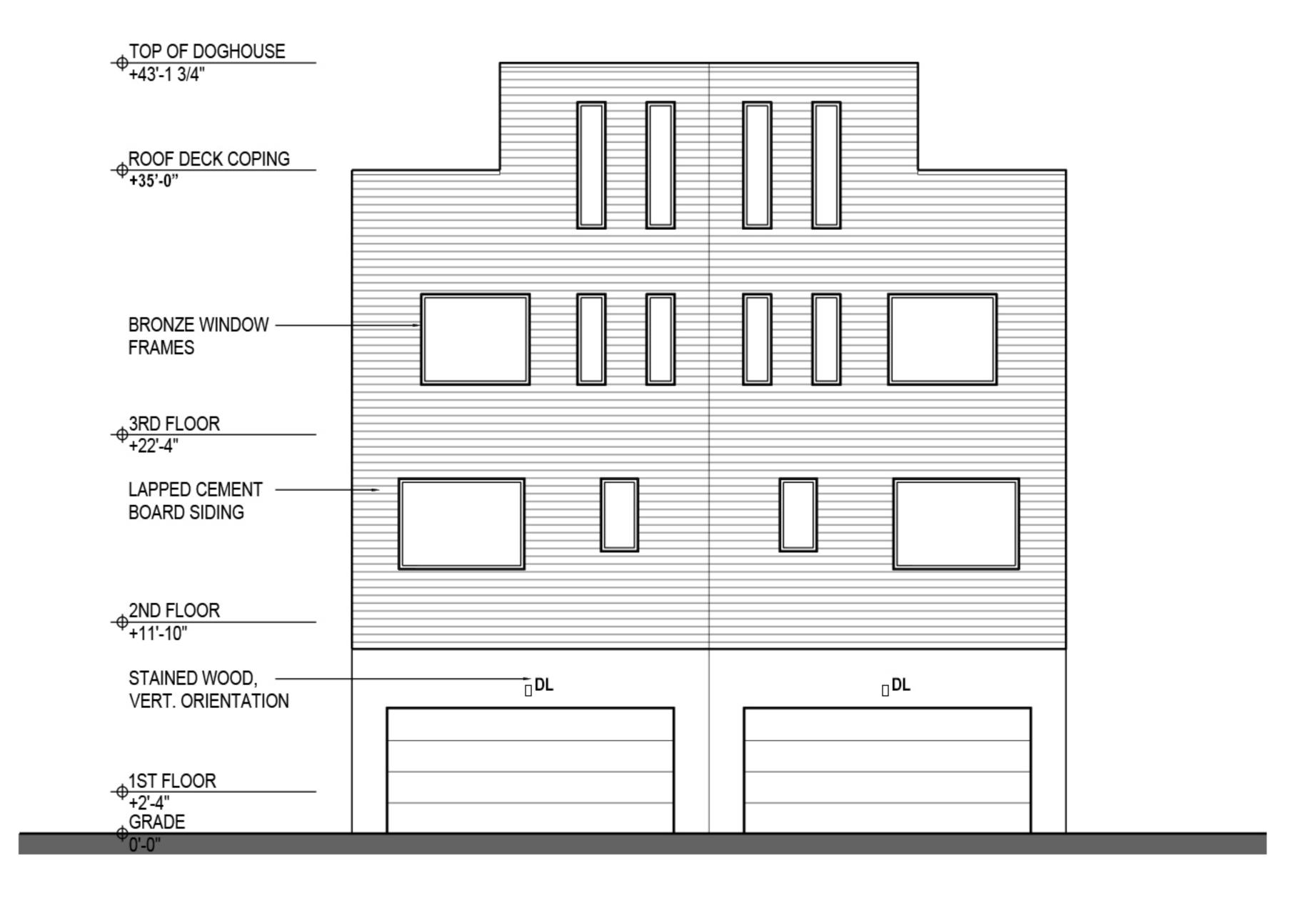
4th Floor Plan Scale: 1/8" - 1'-0" N>



W15th Street Units East Elevation Scale: 1/8" - 1'-0"



W15th Street Units South & North (Opp) Elevation Scale: 1/8" - 1'-0"



West Elevation Scale: 1/8" - 1'-0"

Northeast Design Review Case

EVEL AND OF THE PROPERTY OF TH

March 5, 2021

NE2021-008 - Greater Cleveland Food Bank Facility New Construction:

Seeking Schematic Design Approval

Project Address: 13815 Coit Road

Project Representative: Robert Klann, RPM International



GREATER CLEVELAND FOOD BANK NEW DISTRIBUTION CENTER

13815 COIT ROAD CLEVELAND, OHIO 44110

ARCHITECT



ROBERT P. MADISON INT., INC.
1215 SUPERIOR AVENUE, SUITE 110 CLEVELAND, OHIO 44114

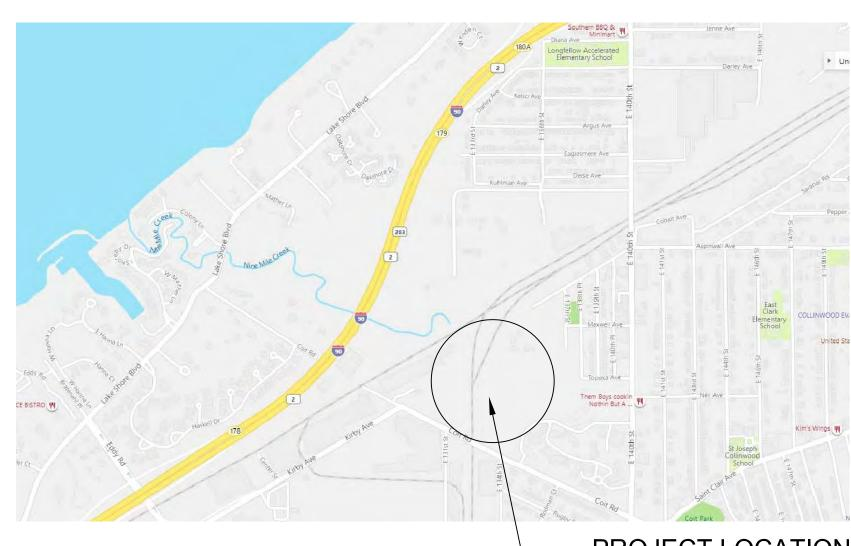
CONSULTANTS

KNIGHT & STOLAR
3029 PROSPECT AVE. E STE 3, CLEVELAND OHIO, 44115

FOOD TECH AN EMCOR COMPANY
106 CULVER BLVD, LOS ANGELES CA 90293

OSBORN ENGINEERING
1100 SUPERIOR AVENUE, SUITE 300 CLEVELAND, OHIO 44114

AGM ENERGY SERVICES
2305 E. AURORA RD, SUITE A-7, TWINSBURG OH 44087











T: 216/664-2210 F: 216/664-3281 www.planning.city.cleveland.oh.us

Planning Commission/Design Review Application

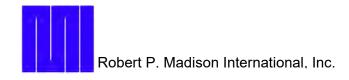
DATE: February 23, 2021

PROJECT NAME: New Greater Cleveland Food Bank Facility

PROJECT ADDRESS: 13815 Coit Road Cleveland, Ohio 44110
PROJECT LOCATION (if no address):
<u>CONTACT PERSON</u> (for design review): Robert Klann, AIA Partner
COMPANY: Robert P Madison International, Inc 1215 Superior Avenue E. Suite 110 Cleveland, Ohio 4414
PHONE: 216.861.8195 EMAIL: rklann@rpmadison.com
OWNER:
ARCHITECT/ CONTRACTOR:
PROJECT TYPE: New Building Rehabilitation Addition Sign Fence Parking Storefro
USE TYPE: Residential Commercial Industrial Institutional Mixed-Use
Review Level: Conceptual Schematic Design Final Design Development
I, the undersigned, have received a copy of the Cleveland City Planning Commission's "Design Review Applicant Guide" and agree to follow its guidance in proceeding through the design review process for the subject project.
the subject project. February 23, 2021
Signature and date ************************************
(For staff use only)
Received by:

Design Review District Name:

Assigned Review Case Number:



New Greater Cleveland Food Bank Facility 13815 Coit Road Cleveland, Ohio 44110 February 23, 2021 Page 1

The Greater Cleveland Food Bank (GCFB) works with many community partners to fulfill their mission: <u>to ensure that everyone in our communities has the nutritious food they need every day</u>. GCFB is the largest distributor of emergency food in Northeast Ohio, providing the resources for more than 50 million meals in the last fiscal year. With over 155 staff members and over 21,000 annual volunteers, GCFB distributes to over 1,000 programmatic partners throughout a six county service area.

To meet growing demand, GCFB shall build a 198,000 square foot facility to serve as the main hub for food distribution to all programmatic partners. The new facility shall include a production kitchen, freezers and coolers as well as ambient storage all served from loading docks. Additionally, a volunteer repack area, a dedicated agency pick up area, a dedicated food donation drop off area, plus additional office space and meeting rooms to accommodate staff and volunteers will be included in the project. Of the 198,000 square feet – the majority 151,000 square feet is devoted to warehouse needs while 47,000 is devoted to office and volunteer needs. The building shall be 40'-8" tall offering 34 foot clear storage heights and a two story front office. It was the GCFB strong desire that this new facility be in a similar color family as the existing food bank facility which shall remain in operation by GCFB. It was important that their brand of exterior color be maintained.

The Greater Cleveland Food bank acquired the 18 acre property (donated by the Di Geronimo family) at 13815 Coit Road, former home of the Fisher Body Plant

The Greater Cleveland Food Bank is making a major expenditure of 23.5 million on construction with additional soft costs.

The former site of the Fisher Body Plant has a long history of contamination and clean-up efforts. Although a No Further Action letter is in hand, the site still was discovered to have less then adequate soils for new foundations and the Greater Cleveland Food Bank is incurring extra costs to make this site ready for a new facility.

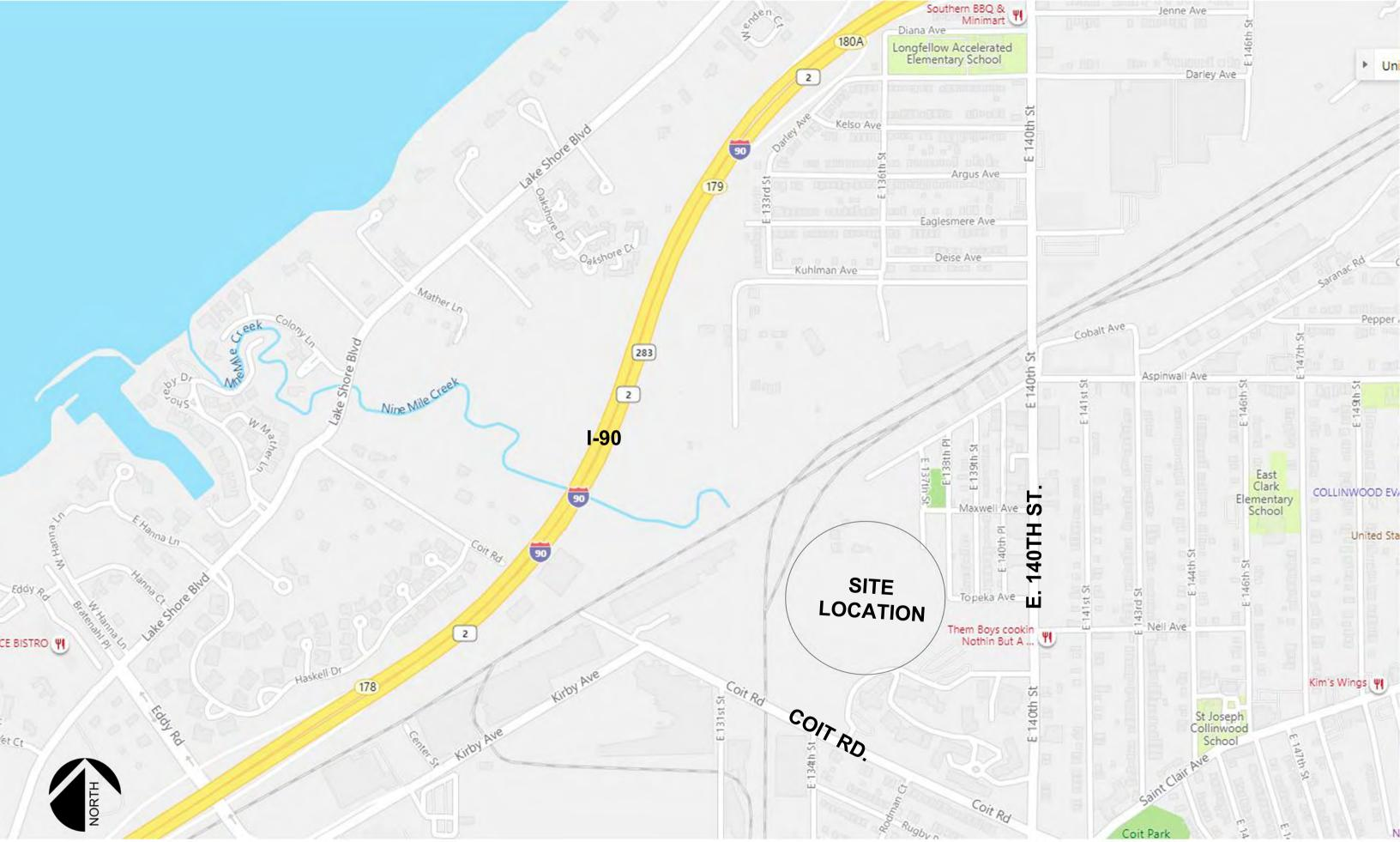
Working closely with Independence Construction (Construction Manager for the project) to meet new market tax credit opportunities, the team determined precast exterior panels would offer the most economical and quickest delivery method.



New Greater Cleveland Food Bank Facility 13815 Coit Road Cleveland, Ohio 44110 February 23, 2021 Page 2


The site development shall include over 300 parking spaces to accommodate the 140 employees plus the numerous volunteers that are on site everyday dedicated to the GCFB Mission.

The GCFB has set a goal of achieving USGBC LEED Silver and have conducted an eco-charrette.







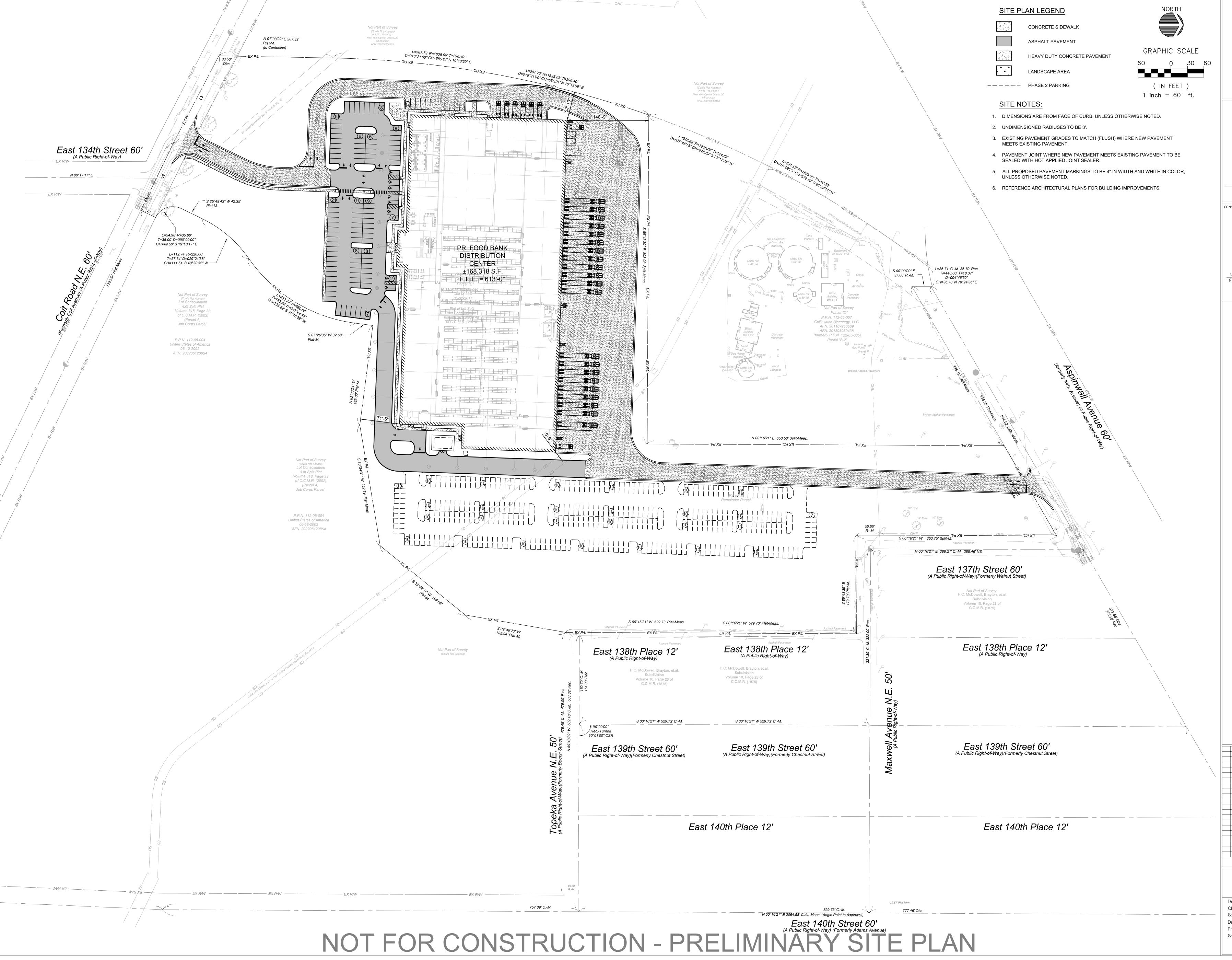












Robert P. Madison International, Inc. 1215 Superior Ave | Cleveland , OH 44114

PH: (216) 861-8195 www.rpmadison.com

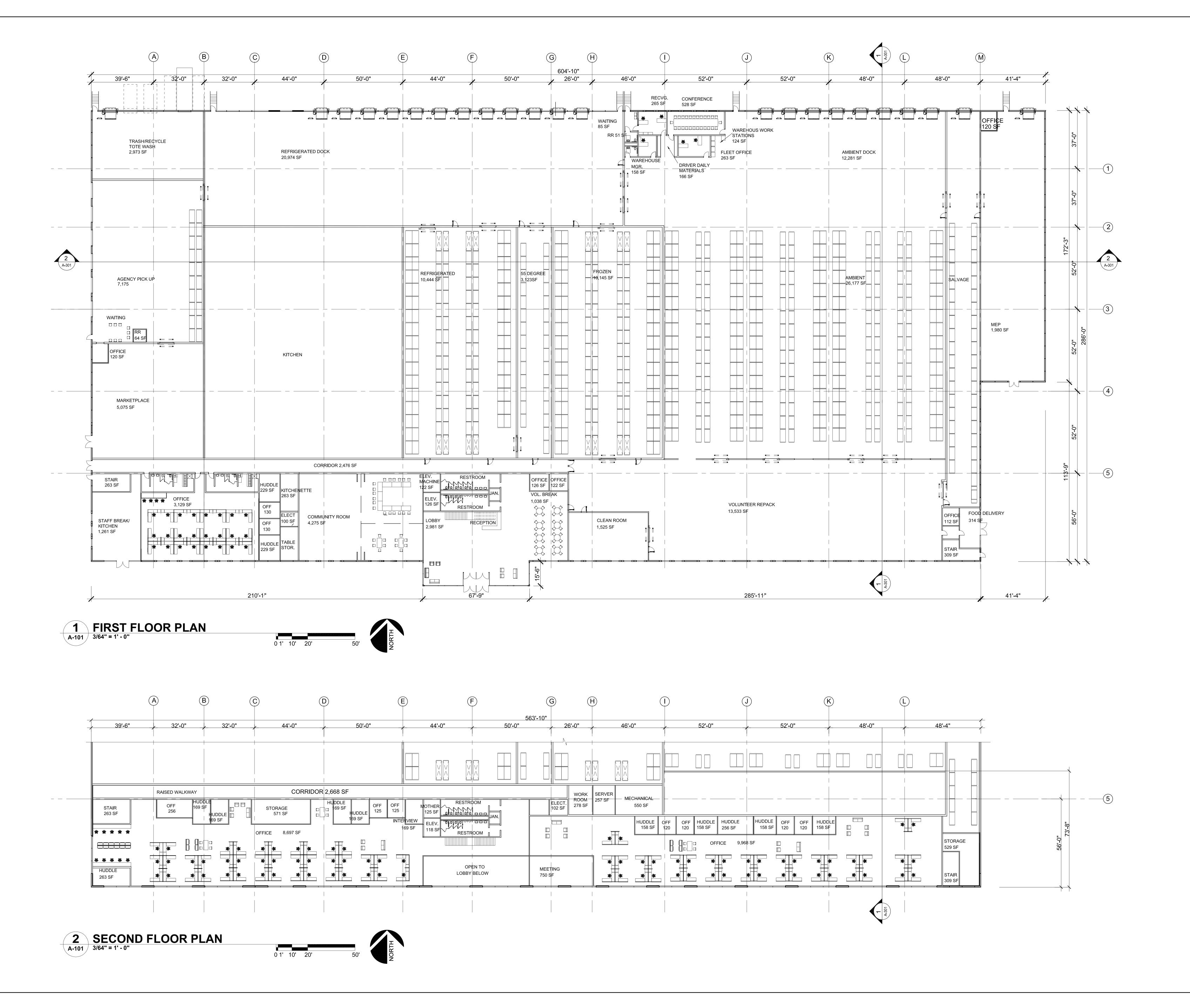
> Loretta Snider, P.E. No. 66125

State of Ohio



Revision Schedule

OVERALL SITE PLAN





BANK CLEVELAND FOOD BANK

Description

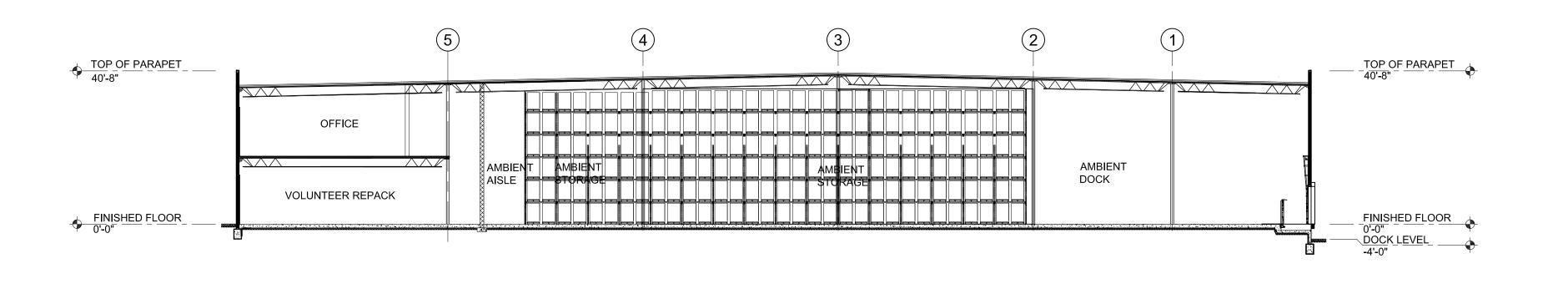
FIRST FLOOR PLAN

02.02.2021

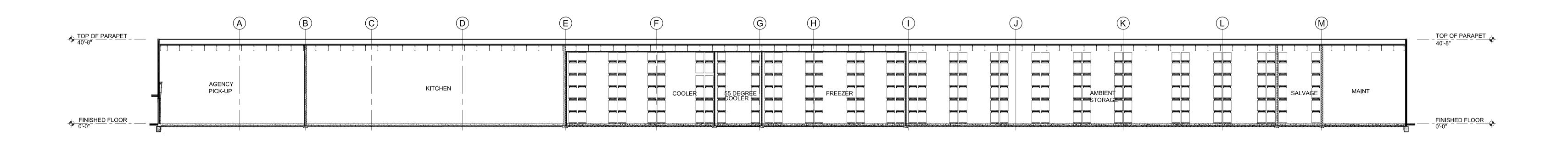
3/64"=1'-0"

A-101

Project Number











GREATER

13815 COIT ROAD CLEVELAND, OHIO 44110

 SECTIONS


 Project Number
 2042

 Date
 02.24.2021

 Drawn By
 MJF

 Checked By
 SAK

 Sheet No.:
 A-301





Consultant Address Address Address Phone

Consultant Address Address Address Phone

GREATER

Description Elevation Project Number Issue Date Checker Checked By

As indicated

























Far West Design Review Case

EVELANDO OF STREET

March 5, 2021

FW2021-004 - Park Place Townhouses New Construction: Seeking Schematic Design Approval

Project Location: West 73rd Street and Father Frascati

Project Representatives: Mike Marous, Marous Development

Jeff Foster, Payto Architects

Note: this project received Schematic Design Approval from the Planning Commission on

February 19, 2021.t

PLANNING COMMISSION & DESIGN REVIEW SUBMISSION FOR:

PARK PLACE at BATTERY PARK WEST 73rd & FATHER FRASCATI AVE. CLEVELAND, OH 44102

DEVELOPER:

BATTERY PARK PLACE LLC 38119 STEVENS BLVD. WILLOUGHBY, OH 44094





REVISED PLANNING COMMISSION & DESIGN REVIEW APPROVAL FEBRUARY 23, 2021

PAYTO Architects

405 Bradley Building 1220 West Sixth Street Cleveland, Ohio 44113 (216)241-6800 WWW.PAYTOARCHITECTS.COM

PRELIMINARY
NOT FOR CONSTRUCTION
PRINTS FULL SCALE
ON 24"X36" SHEET

ON 24"X36" SHE

ARK PLACE at BATTERY PARISET 73PD ST. 8. EATHER EDASCATIONS

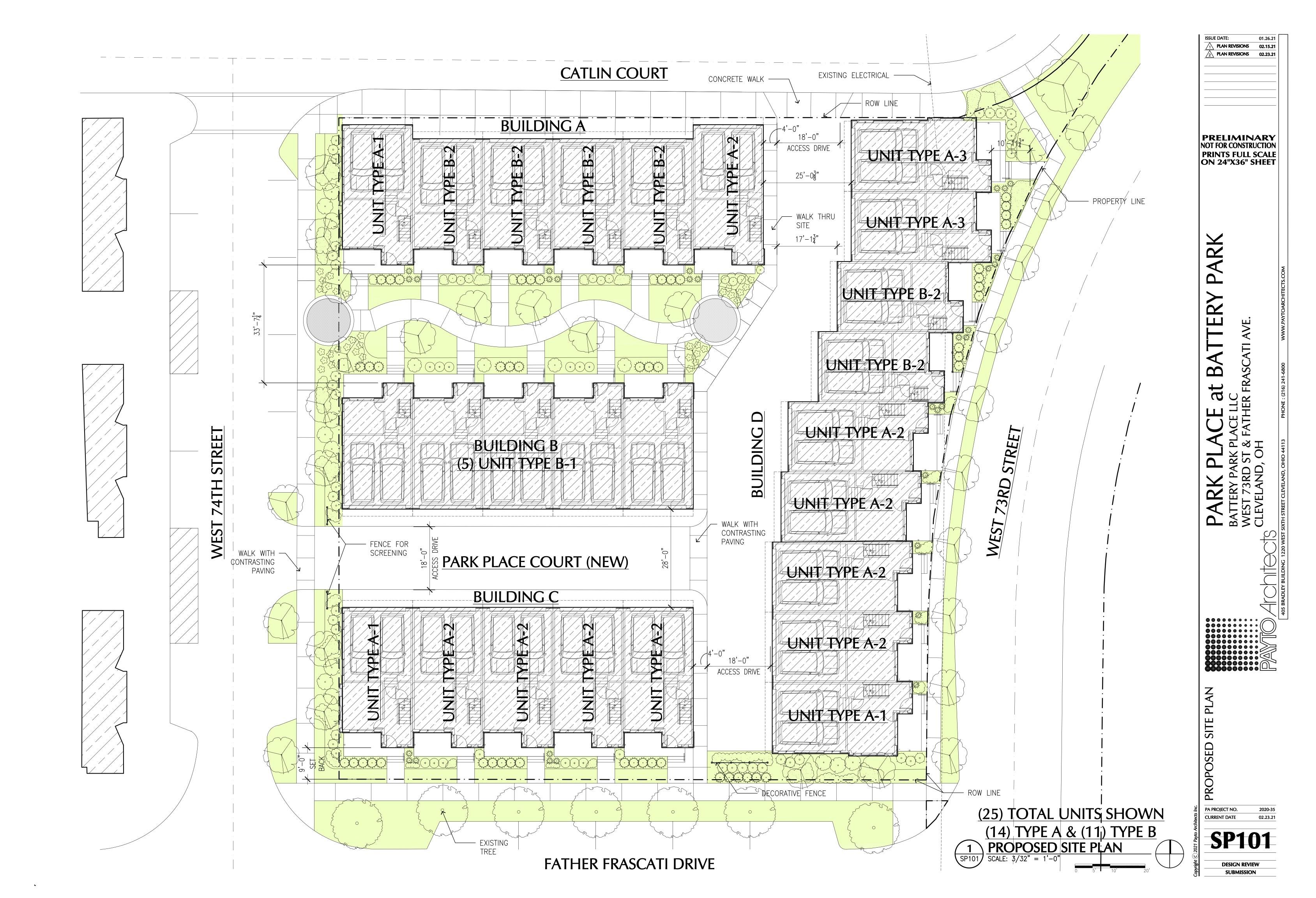
TITLE SHEET

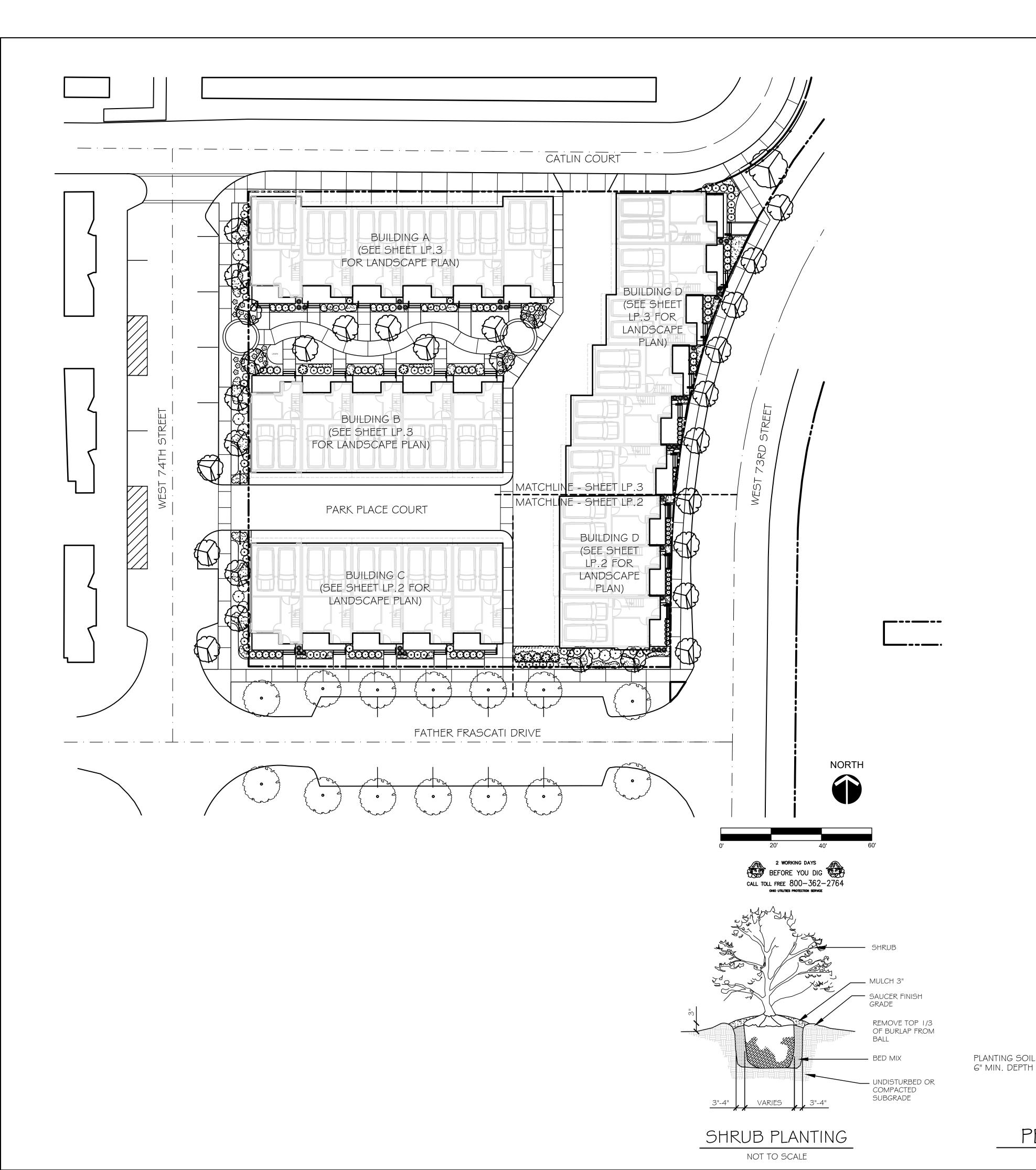
PA PROJECT NO. 2020 CURRENT DATE 02.1

TS100

DESIGN REVIEW

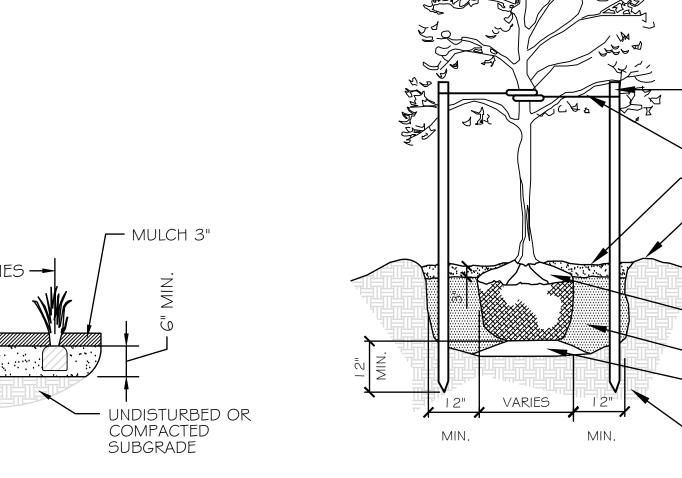
SUBMISSION





GENERAL NOTES

- I. MODIFICATIONS TO THE DESIGNS MAY BE REQUIRED TO ACCOMMODATE VARYING FIELD CONDITIONS OR MODIFIED PLANT ARRANGEMENTS.
- LANDSCAPE ARCHITECT TO BE THE AUTHORITY FOR INTERPRETATION OF PLAN AND QUALITY OF WORK.
- ALL SUBSTITUTIONS SUBJECT TO APPROVAL OF LANDSCAPE ARCHITECT.
- ALL MEASUREMENTS, ELEVATIONS, & PROPERTY LINE TO BE FIELD VERIFIED PRIOR TO CONSTRUCTION. ANY VARIATIONS OR DISCREPANCIES TO BE BROUGHT TO THE ATTENTION OF THE LANDSCAPE ARCHITECT.
- 5. IF NO DISCREPANCIES ARE REPORTED PRIOR TO CONSTRUCTION AND THE OWNER OR CONTRACTOR DOES NOT EMPLOY THE LANDSCAPE ARCHITECT FOR THE CONSTRUCTION PHASE OF THE PROJECT, THE LANDSCAPE ARCHITECT SHALL BE HELD
- HARMLESS AND NOT RESPONSIBLE FOR MISINTERPRETATIONS, ERRORS, OR CHANGES MADE BY THE OWNER OR CONTRACTOR. 6. ALL SITE INFORMATION BASED ON CLIENT'S ARCHITECTURAL SITE PLAN PROVIDED BY PAYTO ARCHITECTS, INC. 405 BRADLEY
- BLDG, 1220 W. 6TH STREET, CLEVELAND, OHIO 44113, DATED JANUARY 21, 2021 AND REVISED FEBRUARY 23, 2021.
- 7. ALL WALL ELEVATIONS, PATIO ELEVATIONS, FINISHED GRADES, AND DRAIN LINE ELEVATIONS TO BE FINALIZED IN THE FIELD. CONTRACTOR IS RESPONSIBLE FOR ALL BUILDING PERMITS AND INSPECTIONS.
- CONTRACTOR TO LOCATE ALL UNDERGROUND UTILITIES, SEPTIC SYSTEMS, IRRIGATION SYSTEMS, AND PROVIDE PROPER UTILITY PROTECTION PRIOR TO CONSTRUCTION. CALL APPROPRIATE STATE AUTHORITIES FOR MARKING. IF UNDERGROUND UTILITIES, CONSTRUCTION, OR SOLID ROCK LEDGES ARE ENCOUNTERED, OTHER LOCATIONS FOR PLANTINGS MAY BE SELECTED BY THE CONTRACTOR WITH THE OWNER/LANDSCAPE ARCHITECT'S APPROVAL.
- 10. CONTRACTOR IS RESPONSIBLE FOR ALL CLEAN-UP ASSOCIATED WITH HIS CONSTRUCTION PROCEDURES.
- II. QUALITY AND SIZES OF PLANTS TO MEET AMERICAN ASSOCIATION OF NURSERYMAN STANDARDS.
- 12. ALL SUBSTITUTIONS OF PLANT SIZES AND VARIETIES SUBJECT TO THE APPROVAL OF THE LANDSCAPE ARCHITECT.
- 13. IF QUANTITIES LISTED IN PLANT LIST DO NOT CORRELATE WITH THE PLANTINGS INDICATED ON THE PLAN, THE QUANTITIES INDICATED ON THE PLAN SHALL GOVERN.
- 14. CONTRACT SHALL CONSIST OF TOTAL UNITS AUTHORIZED BY THE OWNER.
- 15. THIS PROPERTY MAY BE LOCATED IN AN AREA WITH A DENSE DEER POPULATION. IF DEER ARE HUNGRY ENOUGH THEY WILL EAT ALMOST ANYTHING, INCLUDING PLANTS NOT NORMALLY EATEN BY DEER. IF OWNER SHOULD NOTICE ANY DEER GRAZING ON THEIR PROPERTY, THEY SHOULD TAKE IMMEDIATE ACTION IN PROTECTING THE PLANTS ON THEIR PROPERTY.
- 16. FOR PLANTING BED PREPARATION, LOOSEN EXISTING SOIL TO A DEPTH OF 6", ADD TOPSOIL IN SUFFICIENT QUANTITY TO RAISE BED 4" ABOVE FINISHED LAWN GRADE. PROVIDE POSITIVE DRAINAGE AWAY FROM ALL BUILDINGS AND AROUND OR AWAY FROM PLANTING BEDS TO PREVENT PONDING OF WATER. DO NOT RAISE BED GRADE ABOVE THE FINISHED FLOOR ELEVATION OR WATER-PROOFING LINE ON FOUNDATION.
- 17. PREPARE PLANTING BEDS BY APPLYING HERBICIDE PER MANUFACTURER'S SPECIFICATIONS TO WEEDS OR GRASS GROWTH IN PLANTING AREAS ON-SITE. ALLOW SUFFICIENT TIME FOR HERBICIDE TO TAKE EFFECT. SCARIFY PLANTING AREAS TO A MINIMUM DEPTH OF SIX INCHES. TILL IN TOPSOIL, SANDY LOAM, AND ORGANIC MATERIAL (BED MIX). ADD 4 INCHES OF BED MIX TOPSOIL TO PLANTING AREAS. TILL IN SOIL TO CREATE A MIX OF EXISTING SOIL AND BED MIX. BRING BEDS TO GRADE AND RAKE TO REMOVE WEEDS, CLODS, ROCKS WITH A DIAMETER OF GREATER THAN ONE INCH. EXISTING TURF AREAS, IF ANY, THAT HAVE BEEN DAMAGED OR SCARRED DURING THE PLANTING OPERATIONS SHALL BE RESTORED TO THEIR ORIGINAL CONDITION.
- 18. LEAF HUMUS TO BE MIXED INTO BED AREAS WHERE PERENNIAL PLANTINGS WILL BE LOCATED.
- 19. APPROPRIATE QUANTITIES OF 12-12-12 AGRIFORM SOLID FERTILIZER TABLETS (OR EQUAL) TO BE APPLIED TO ALL PLANTINGS. 20. ALL BEDS SHALL BE EDGED WITH A DEFINED, CUT EDGE. CONTRACTOR RESPONSIBLE FOR EDGING THE BEDS AFTER LAWN ESTABLISHMENT. THIS MAY REQUIRE THE CONTRACTOR TO EDGE THE BEDS TWICE DURING THE INSTALLATION PERIOD. NEWLY ESTABLISHED LAWN THAT IS COMING UP WITHIN THE BED AREAS AS A RESULT OF OVERSPRAY/OVERSEEDING SHALL ALSO BE REMOVED AT THIS TIME IN A MANNER THAT PROTECTS LAWN AND PLANTINGS.
- 21. ALL NYLON ROPING AND TWINE SHALL BE REMOVED PRIOR TO PLANTINGS. ALL NON-TREATED BURLAP AND/OR NON-ROT BURLAP TO BE REMOVED FROM THE TOP HALF OF THE ROOTBALL.
- 22. MULCH ALL PLANTINGS, BEDS, AND DISTURBED AREAS WITH A 3" DEPTH OF DOUBLE SHREDDED BARK MULCH
- 23. ALL PLANT MATERIALS AND GROUNDCOVERS TO BE INSPECTED AND APPROVED BY THE LANDSCAPE ARCHITECT BEFORE FINAL ACCEPTANCE OF WORK.
- 24. ALL SHRUBS AND TREES TO BE GUARANTEED FOR ONE YEAR FROM DATE OF FINAL ACCEPTANCE.
- 25. LAWN INSTALLATION: SHADED LAWN AREAS TO BE SEEDED WITH A PREMIUM SHADE MIX. ENTIRE LAWN AREAS TO BE SEEDED WITH DELUXE SUN MIX (INCLUDING OVERSEEDING SHADE AREAS). AREAS TO BE SEEDED TO BE WITHOUT CONSTRUCTION DEBRIS. WEEDS, OR ROCKS GREATER THAN 3/4" DIAMETER APPLY A MINIMUM 2" OF TOPSOIL TO ALL LAWN AREAS.
- 26. RESEED ALL DISTURBED AREAS WITH THE APPROPRIATE SEED MIX.
- 27. ALL SEEDED AREAS TO BE COVERED WITH A 1-1/2" THICK LAYER OF NON-COMPACTED STRAW OR HYDROSEED.
- 28. CONTRACTOR IS RESPONSIBLE FOR WATERING NEW PLANT MATERIAL UNTIL FINAL ACCEPTANCE OF WORK.



PERENNIAL PLANTING NOT TO SCALE

NOT TO SCALE

REMOVE EXCESS SOIL TO EXPOSE ROOT FLARE TREE STAKE (3 REQ'D) I 2 GAUGE WIRE WITH - RUBBER HOSE MULCH 3" - SAUCER FINISH GRADE REMOVE TOP 1/3 OF BURLAP COMPACTED TOPSOIL (1/3 ON-SITE AND 2/3 PLANTING SOIL) - UNDISTURBED OR COMPACTED SUBGRADE

DECIDUOUS TREE PLANTING

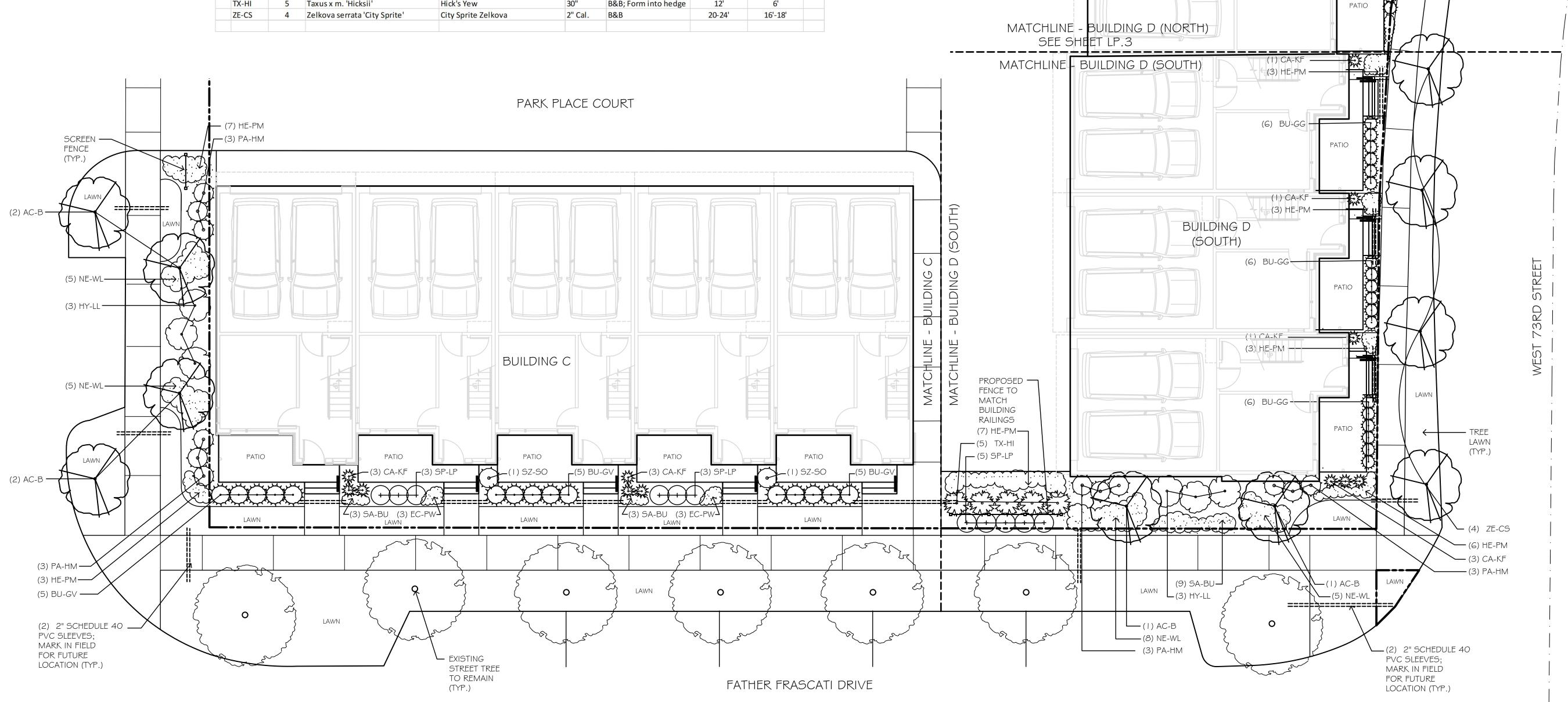
ATTERY \mathbf{m}

PARK DATE NOTES 1.22.21 CLIENT REVIEW 1.29.21 CITY SUBMITTA 2.15.21 REV'D CITY SUB 2.23.21 REV'D CITY SUB

SHEET 1 OF 3



BUILDING	D (SOUT	H) PLANTING SCHEDULE					
Code	Qty.	Botanical Name	Common Name	Size	Notes	Mature Height	Mature Width
AC-B	2	Acer r. 'Bowhall'	Bowhall Maple	2-1/2" Cal.	B&B	40'	15'
BU-GG	18	Buxus x 'Green Gem'	Green Gem Boxwood	15"	Cont.	2'	2'
BU-GV	6	Buxus x 'Green Velvet'	Green Velvet Boxwood	18"	B&B	3'	3'
CA-KF	6	Calamagrostis x ac. 'Karl Foerster'	Karl Foerster Feather Reed Grass	#2 Cont.		3'-5'	3'
HE-PM	15	Hemerocallis 'Pardon Me'	Pardon Me Daylily	#1 Cont.	24" o.c.	1'-2'	1'-2'
HY-LL	3	Hydrangea pan. 'Little Lime'	Little Lime Hydrangea	18"	Cont.	3'-5'	3'-5'
NE-WL	13	Nepeta x f. 'Walker's Low'	Walker's Low Catmint	#1 Cont.	24" o.c.	15"-24"	2'
PA-HM	6	Panicum v. 'Heavy Metal'	Heavy Metal Switch Grass	#2 Cont.		3'-4'	3'-4'
SA-BU	9	Salvia n. 'Bumblebee'	Bumblebee Salvia	#1 Cont.	24" o.c.	1'-2'	1'-2'
SP-LP	5	Spiraea j. 'Little Princess'	Little Princess Spiraea	18"	Cont.	18"-24"	3'
TX-HI	5	Taxus x m. 'Hicksii'	Hick's Yew	30"	B&B Form into hedge	12'	6'
ZE-CS	4	Zelkova serrata 'City Sprite'	City Sprite Zelkova	2" Cal.	B&B	20-24'	16'-18'




Design Group, LLC LANDSCAPE ARCHITECTS

ARK

, D (SOUTH) BATTERY ∞ర BUILDINGS C AT PARK PLACE

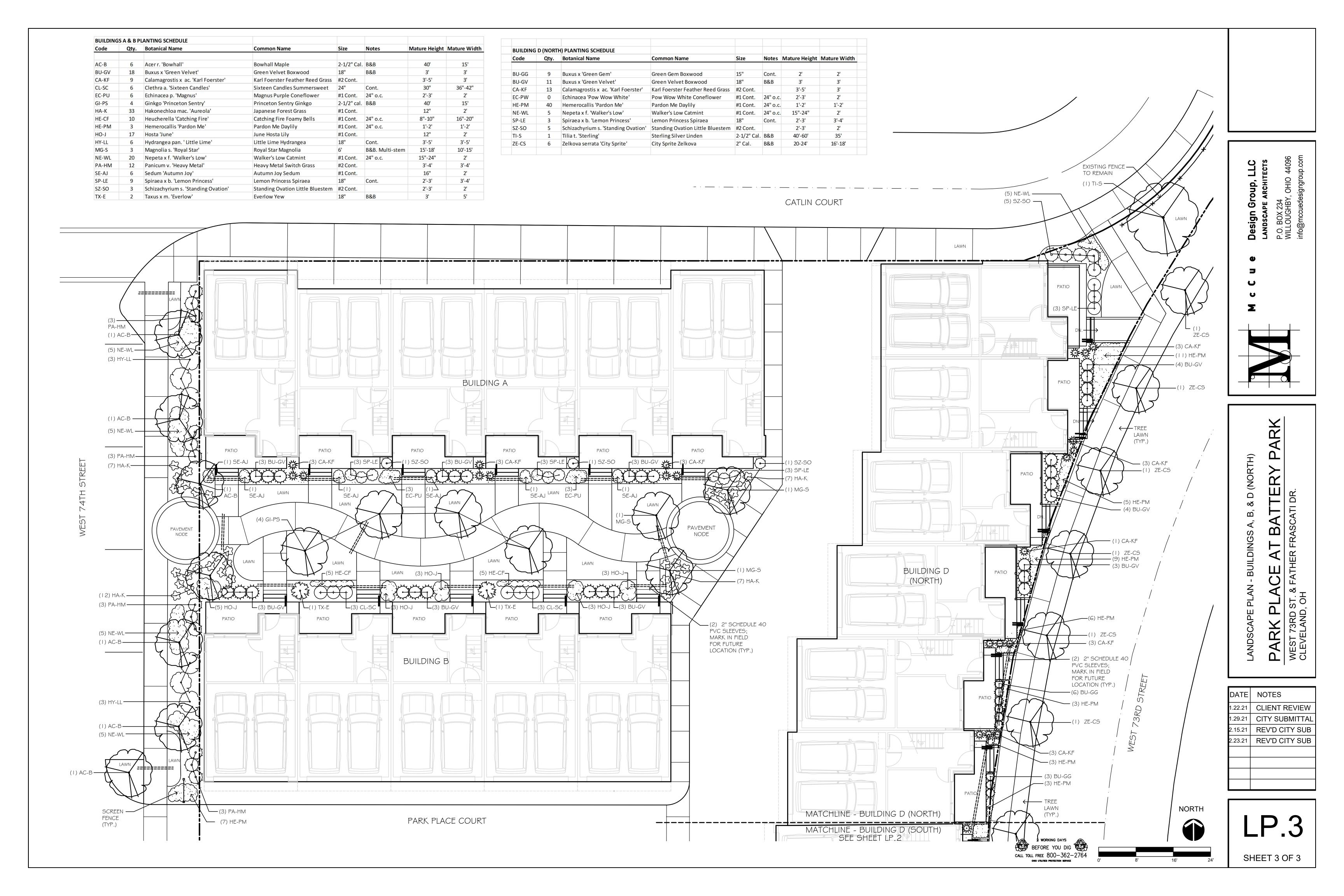
DATE NOTES 1.22.21 CLIENT REVIEW 1.29.21 CITY SUBMITTAL 2.15.21 REV'D CITY SUB 2.23.21 REV'D CITY SUB

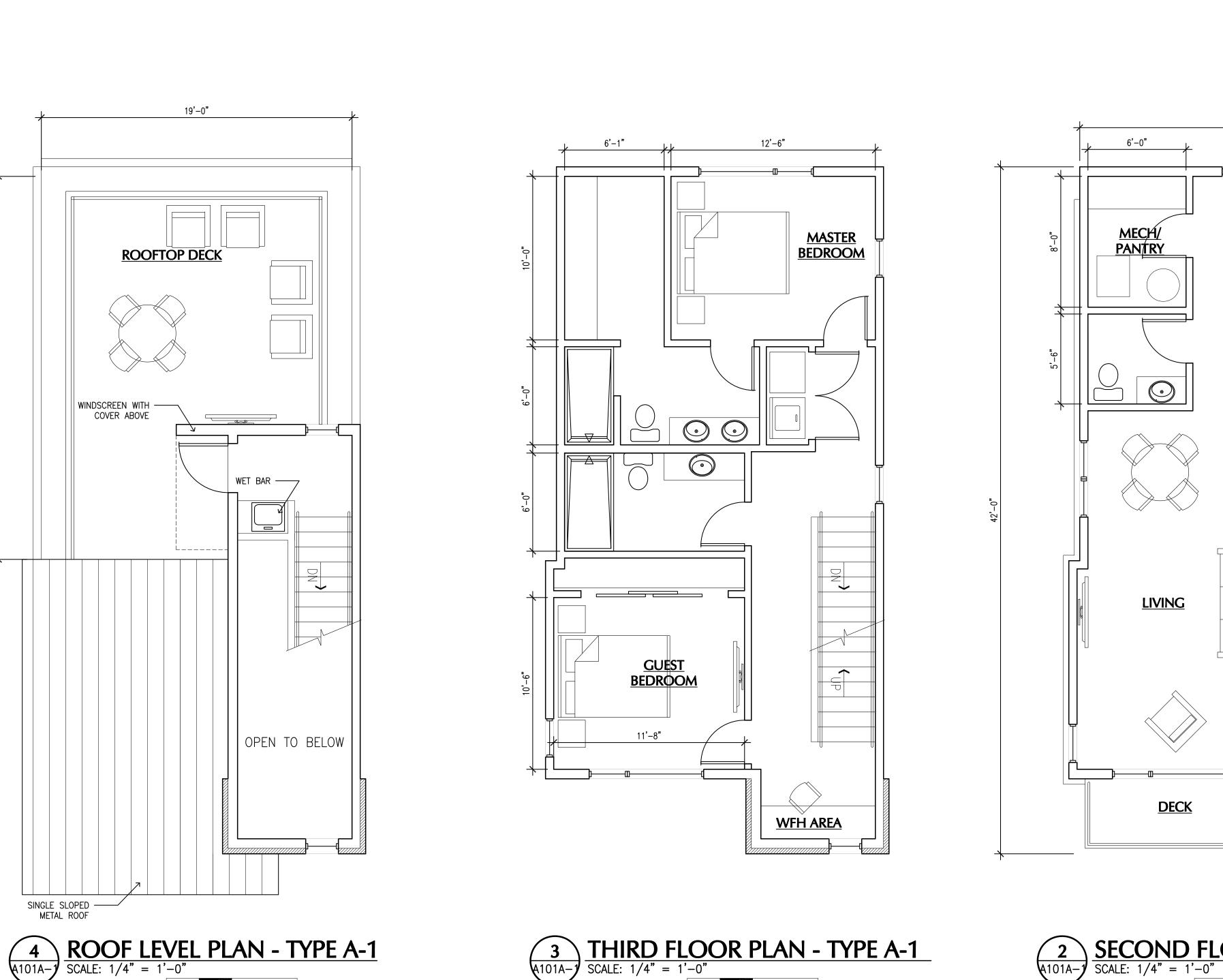
NORTH





SHEET 2 OF 3





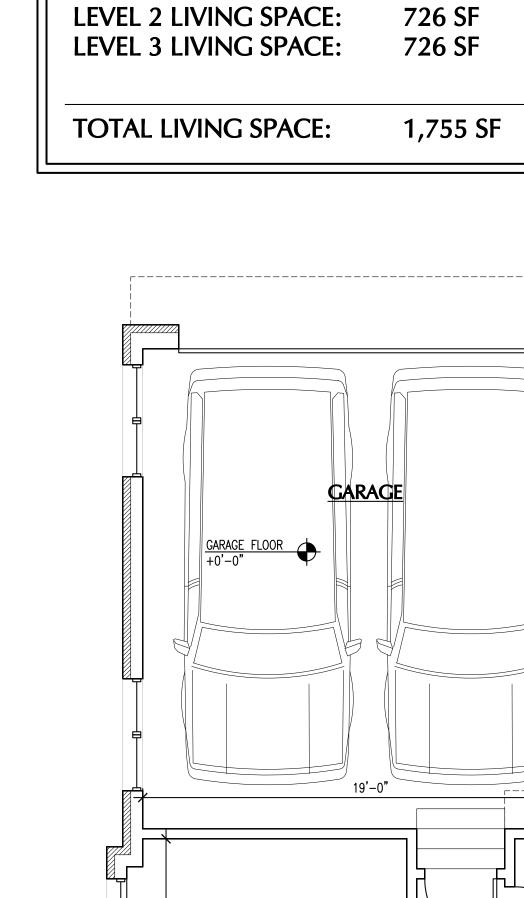
19'-0"

ROOFTOP DECK

OPEN TO BELOW

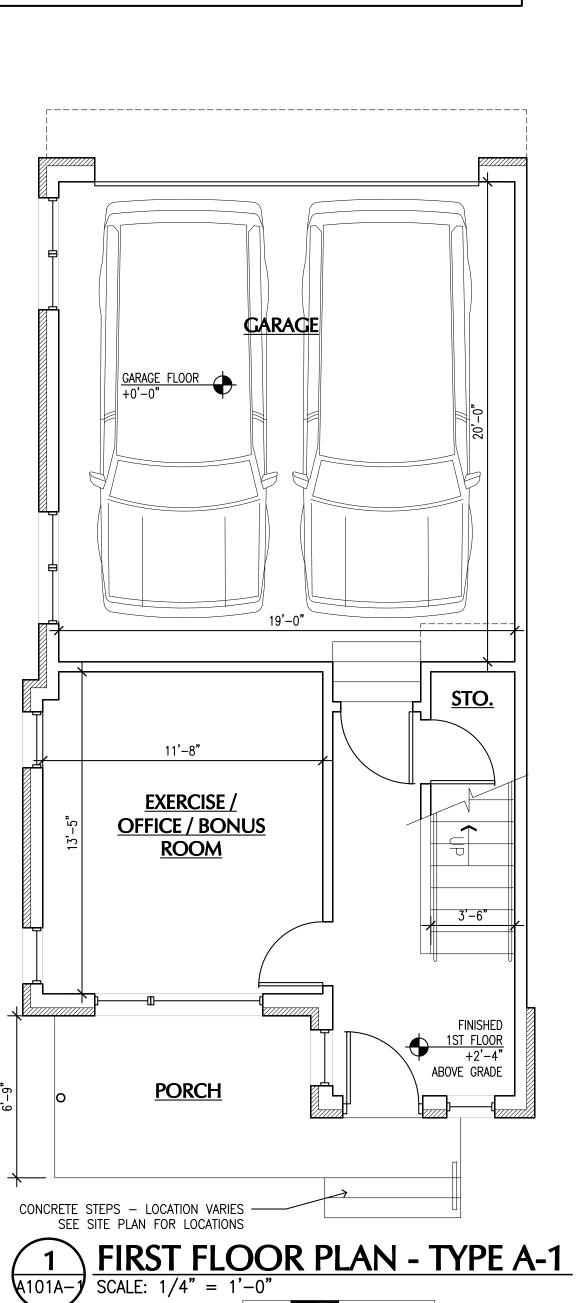
WINDSCREEN WITH —— COVER ABOVE

SINGLE SLOPED -METAL ROOF

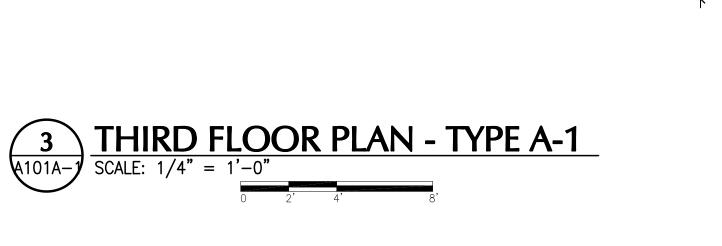


SUMMARY OF LIVING AREA:

LEVEL 1 LIVING SPACE:




303 SF





KITCHEN

— WINDOW AT END UNIT ONLY



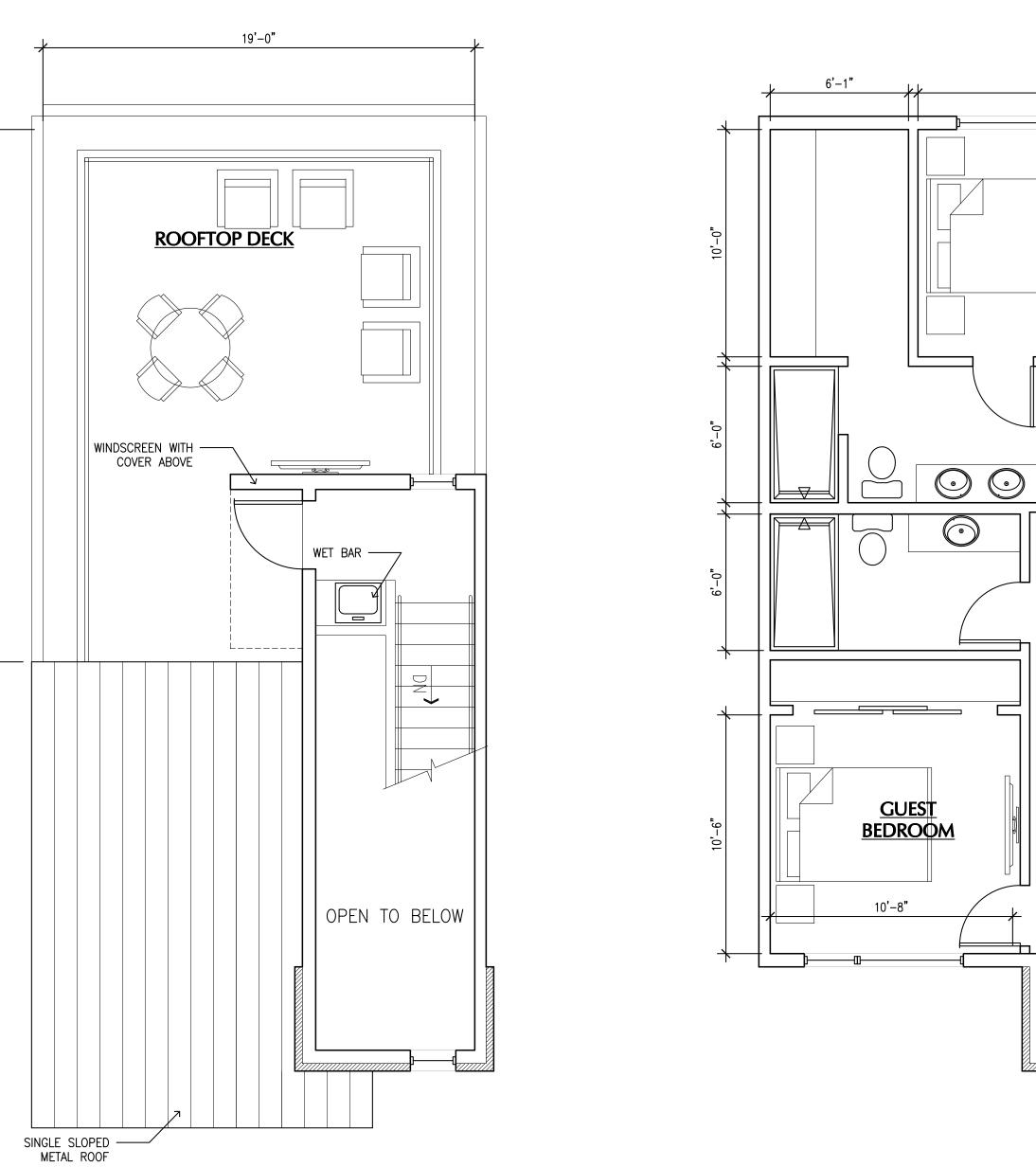
PA PROJECT NO.

CURRENT DATE

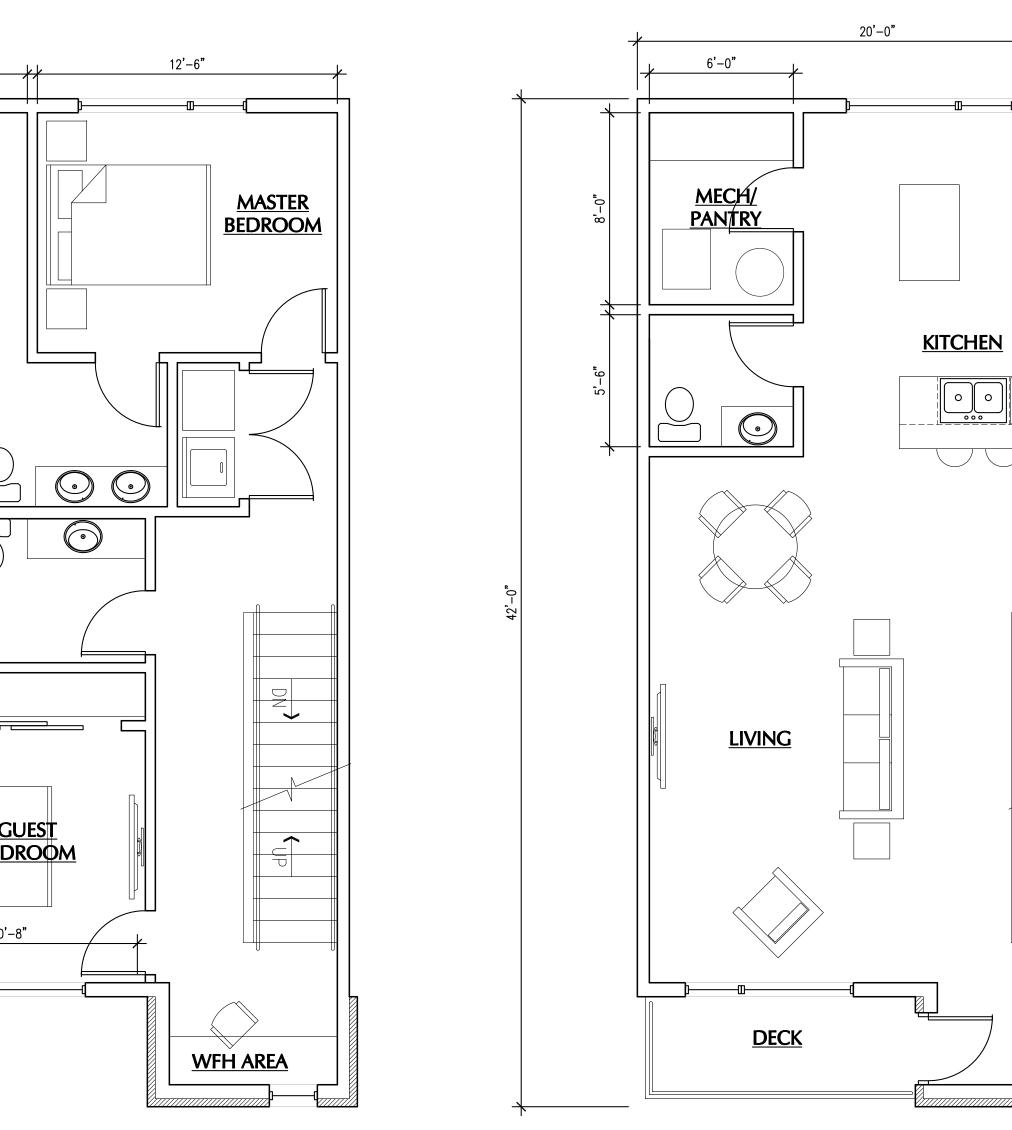
A101A1

DESIGN REVIEW SUBMISSION

02.15.21

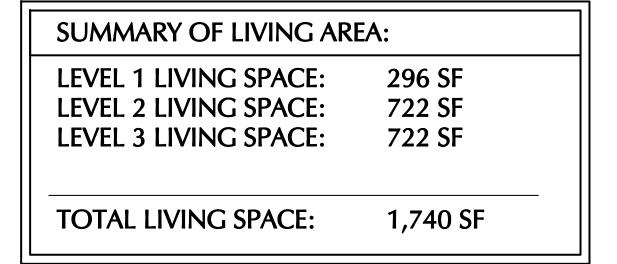


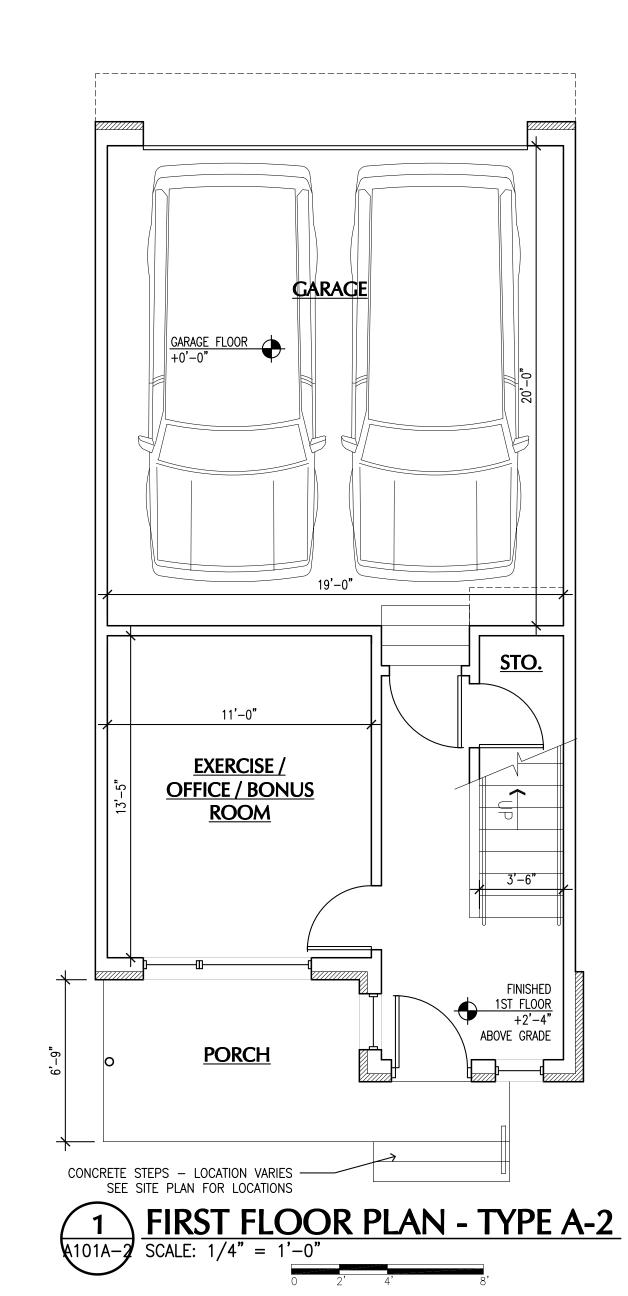
4 ROOF LEVEL PLAN - TYPE A-2
SCALE: 1/4" = 1'-0"



 $\frac{3}{\text{SCALE: } 1/4" = 1'-0"} \frac{\text{THIRD FLOOR PLAN - TYPE A-2}}{\text{SCALE: } 1/4" = 1'-0"}$










P



A101A2

DESIGN REVIEW SUBMISSION

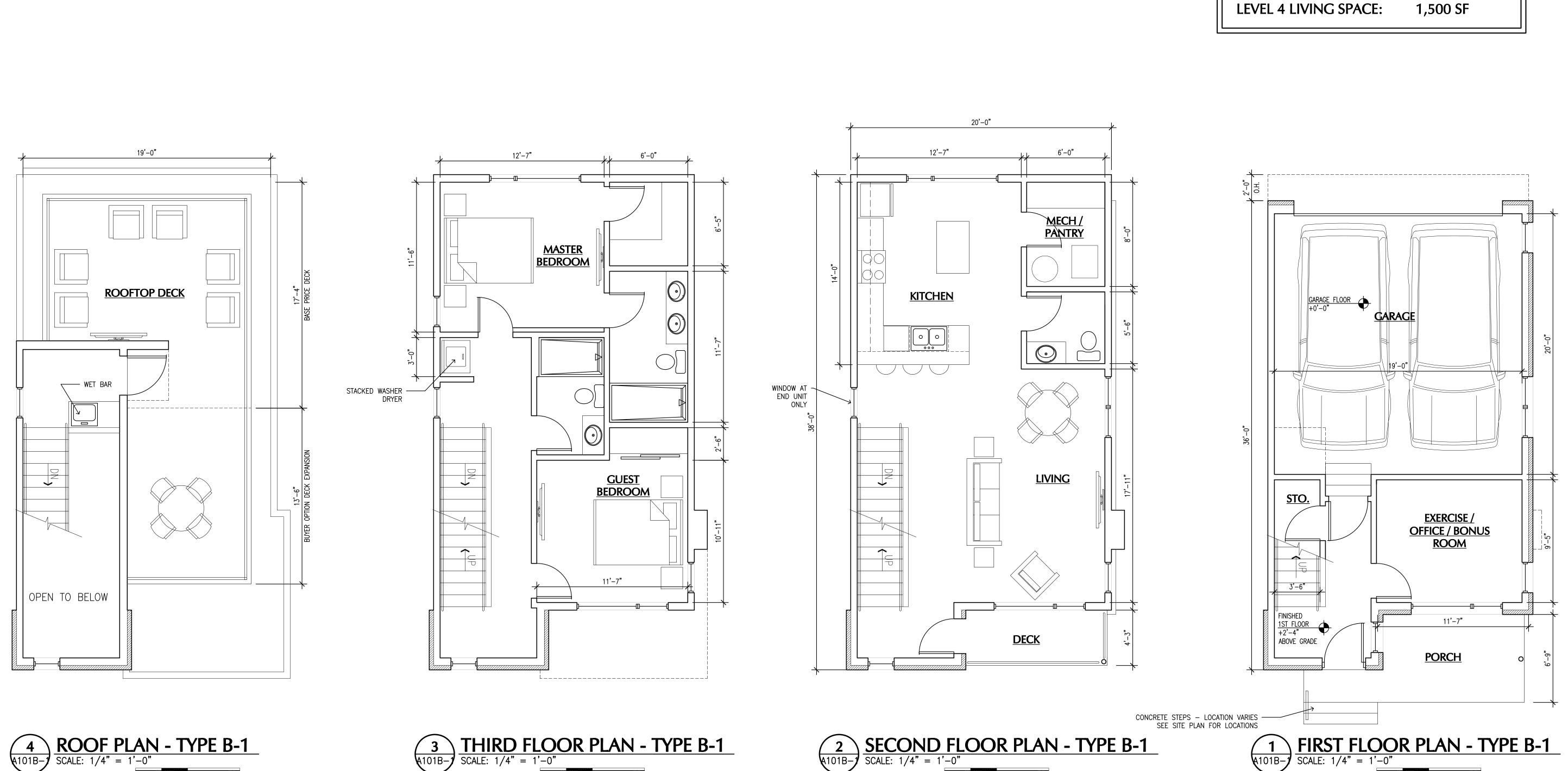
ISSUE DATE:

1\ PLAN REVISIONS

PLAN REVISIONS 02.23.21

02.01.21

02.15.21



ISSUE DATE: 02.01.21 1\ PLAN REVISIONS 02.15.21 PLAN REVISIONS 02.23.21 PRELIMINARY NOT FOR CONSTRUCTION PRINTS FULL SCALE ON 24"X36" SHEET ARK

PA PROJECT NO.

CURRENT DATE

A101B1

DESIGN REVIEW
SUBMISSION

02.15.21

SUMMARY OF LIVING AREA:

216 SF

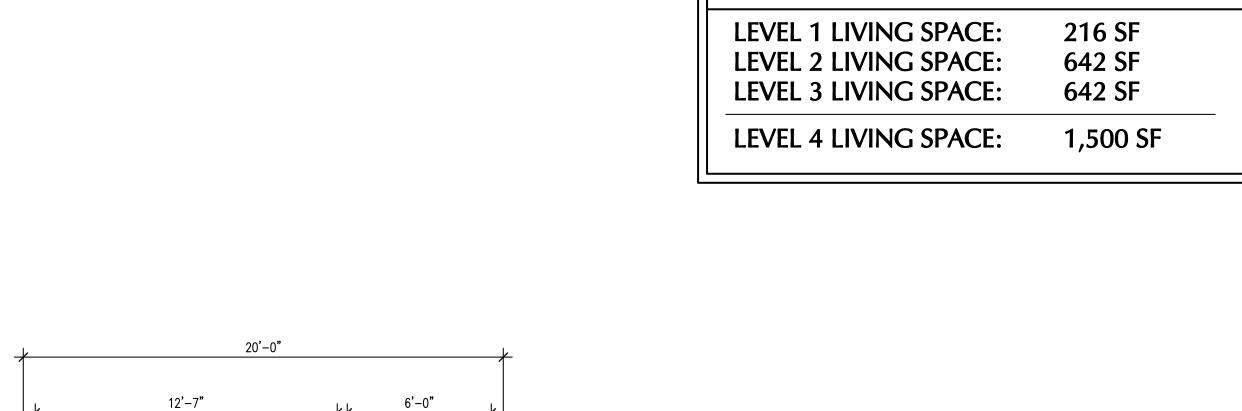
642 SF

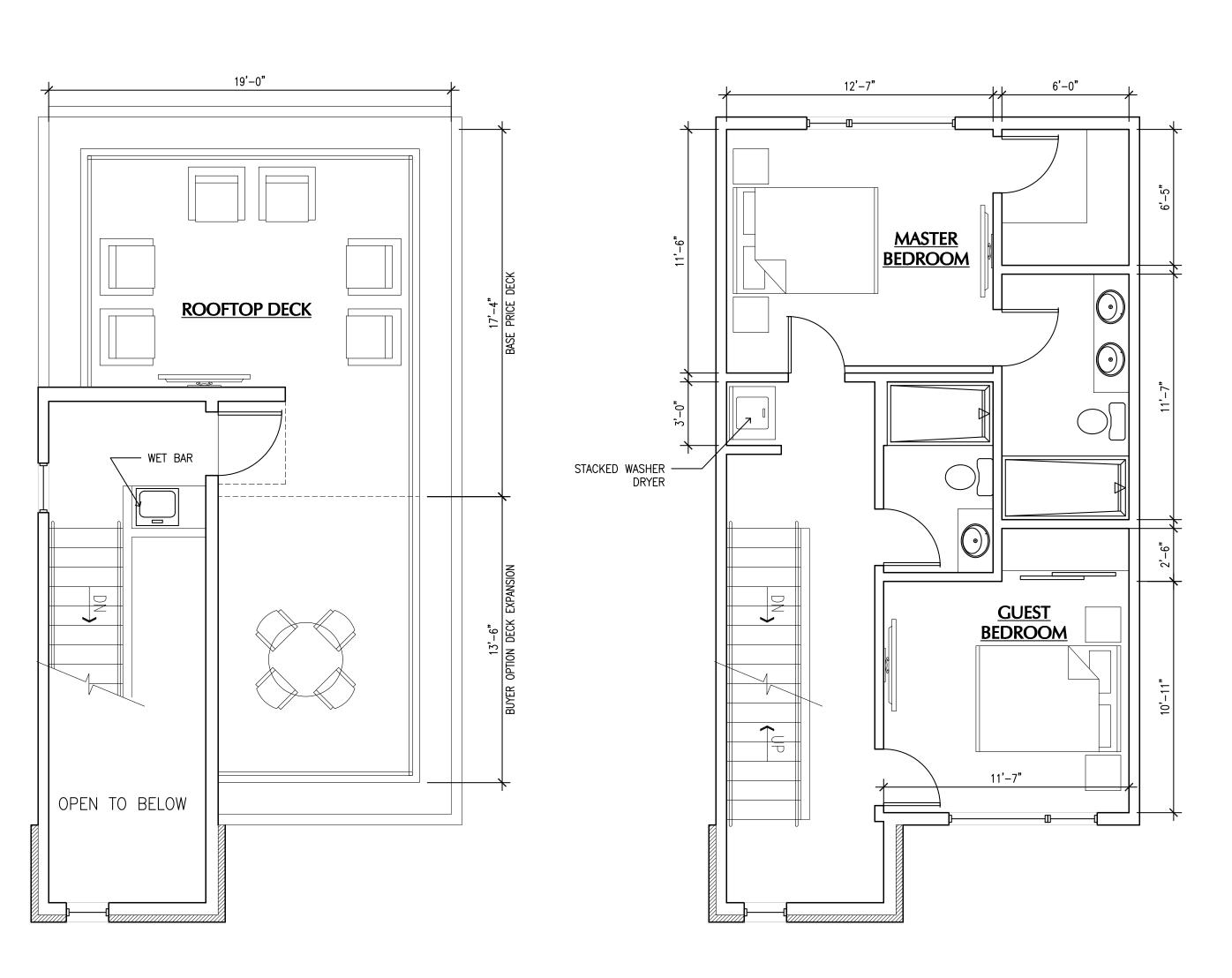
642 SF

LEVEL 1 LIVING SPACE:

LEVEL 2 LIVING SPACE:

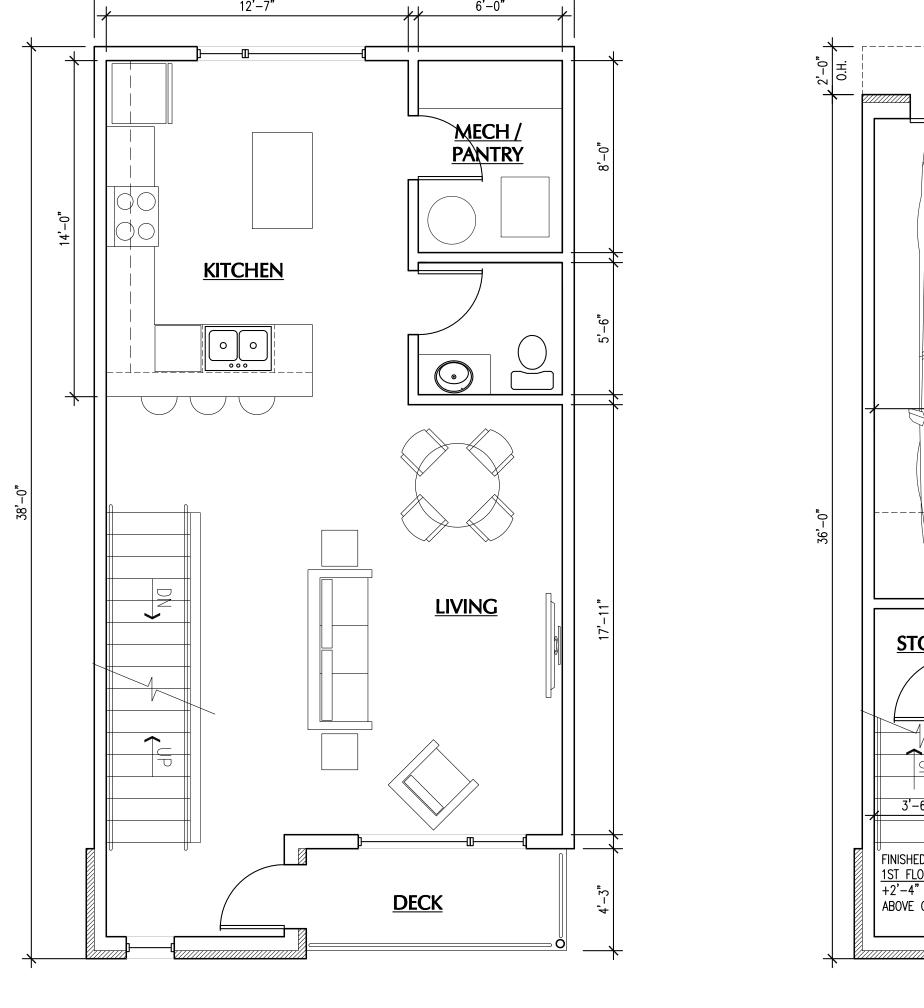
LEVEL 3 LIVING SPACE:

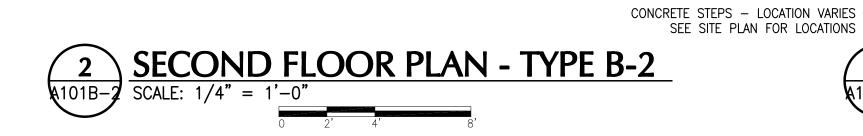


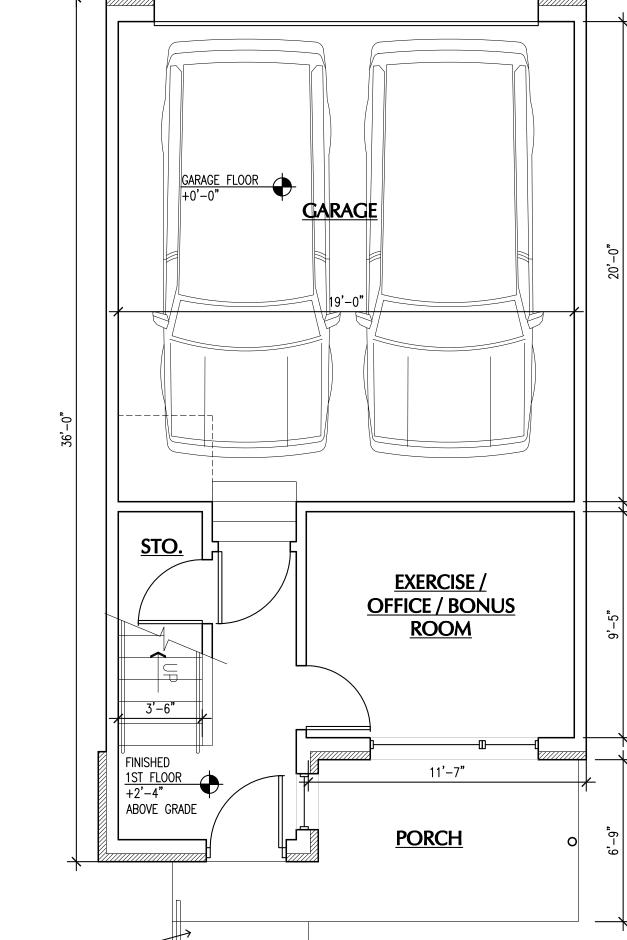


4 ROOF PLAN - TYPE B-2 SCALE: 1/4" = 1'-0"









FIRST FLOOR PLAN - TYPE B-2

SCALE: 1/4" = 1'-0"

SUMMARY OF LIVING AREA:



PA PROJECT NO.

CURRENT DATE

A101B2

DESIGN REVIEW
SUBMISSION

02.15.21

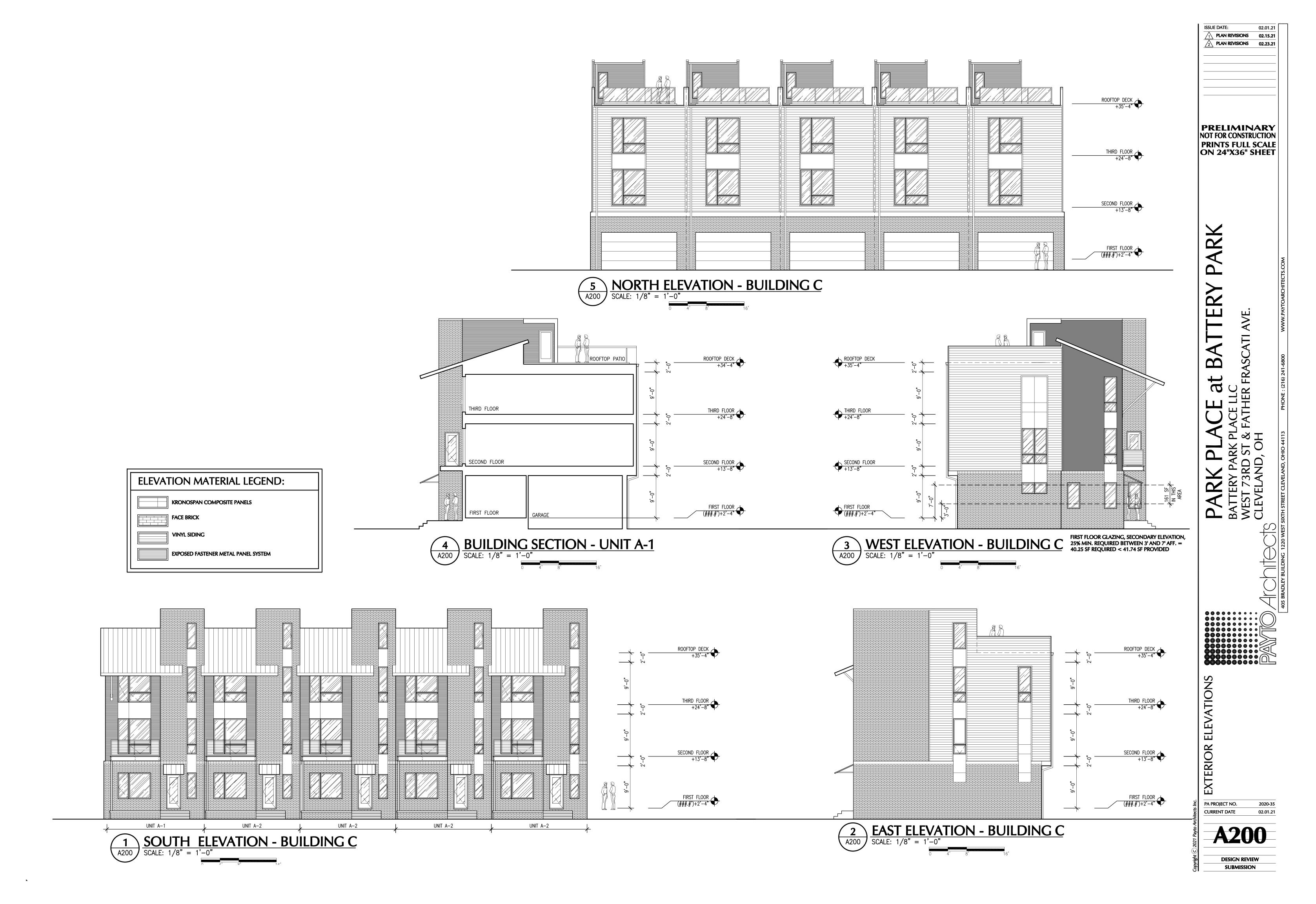
ISSUE DATE:

1\ PLAN REVISIONS

PLAN REVISIONS 02.23.21

02.01.21

02.15.21





ISSUE DATE:

1\ PLAN REVISIONS

02.01.21

02.15.21



ISSUE DATE:

1\ PLAN REVISIONS

PLAN REVISIONS 02.23.21

02.01.21

02.15.21

A202

WINDOWS - LINDSAY TERRATONE **ENTRY CANOPIES**





LAP SIDING - CERTAIN-TEED MONOGRAM SAVANNAH WICKER - DOUBLE 5"

EAST FACING VIEW - BUILDINGS D (WEST 73RD ST.)

NO SCALE







SOUTH FACING VIEW - BUILDING C (FATHER FRASCATI DR.)

NO SCALE

PARK PLACE at BATTERY PARK

ISSUE DATE:

PLAN REVISIONS 02.15.21
PLAN REVISIONS 02.23.21

PRELIMINARY NOT FOR CONSTRUCTION

PRINTS FULL SCALE ON 24"X36" SHEET

PARK PLACE at
BATTERY PARK PLACE LLC
WEST 73RD ST & FATHER FR

EXTERIOR RENDERED VIEWS & MATERIAL PALETTE

PA PROJECT NO. 2020-3.

CURRENT DATE 02.15.2

SCHEMATIC DESIGN
DOCUMENTS

Cleveland City Planning Commission

Special Presentations



Special Presentation

COLLIER JR. ME

March 5, 2021

Townhouse Code Revisions

Presenter: Kyle Reisz, Staff Planner



Goals of the update

- Clarifying language and definitions based on user feedback
- New definitions and regulations for Auto Courts
- Refine 'Use in the Single and Two Family' provision


Background

- Townhouse code originally adopted in August 2018
- 25+ townhouse projects completed or under development
- Zero variances requested

Background - Townhouses permitted by right prior to the current code



Background - Townhouses permitted by right prior to the current code



Background – Townhouses permitted after the code was adopted





Keiper Court at W. 34th PL

Background – Townhouses permitted after the code was adopted



E. 120th Street at Ashbury Ave

Background – Townhouses permitted after the code was adopted





Example of Townhouse review under prior code:

Jim Alves, owner, proposes to erect a 23' x 41' three story frame single family residence with attached garage in a B1 Two-Family Residential District. The owner appeals for relief from the strict application of the following sections of the Cleveland Codified Ordinances:

- 1.Section 355.04(a) which states that the minimum required Lot Area is 4800 square feet and the appellant is proposing 2,610 square feet; Maximum Gross Floor area shall not exceed 50% of the lot area or in this case 1,350 square feet and the appellant is proposing 2,960. This section also states that the minimum lot width is 40 feet and the appellant is proposing 27'-11".
- 2.Section 357.09(b)(2)(A) which states that no building shall be erected less than 10' from main building on adjoining lot the appellant is proposing zero.
- 3.Section 357.09(b)(2)(B) Required interior side yard shall not be less than 9.75' where 5' are proposed 5' for dwelling, 5 feet and 4 inches for the front porch and zero. The total width of both Interior side yards shall not be less than 10' where the appellant is proposing 5'.
- 4.Section 357.08(b)(1) which states that the required Rear yard is 39'-2"and the appellant is proposing 20' and 15' for the deck.
- 5.Section 357.13(b)(4) which states that open porches shall not project more than 6' where the appellant is proposing 7'. (Filed May 10, 2017)

Example of Townhouse review under the current code:

Townhouse (RA) District Review:

Month, date, 2018

Example Address Cleveland, OH

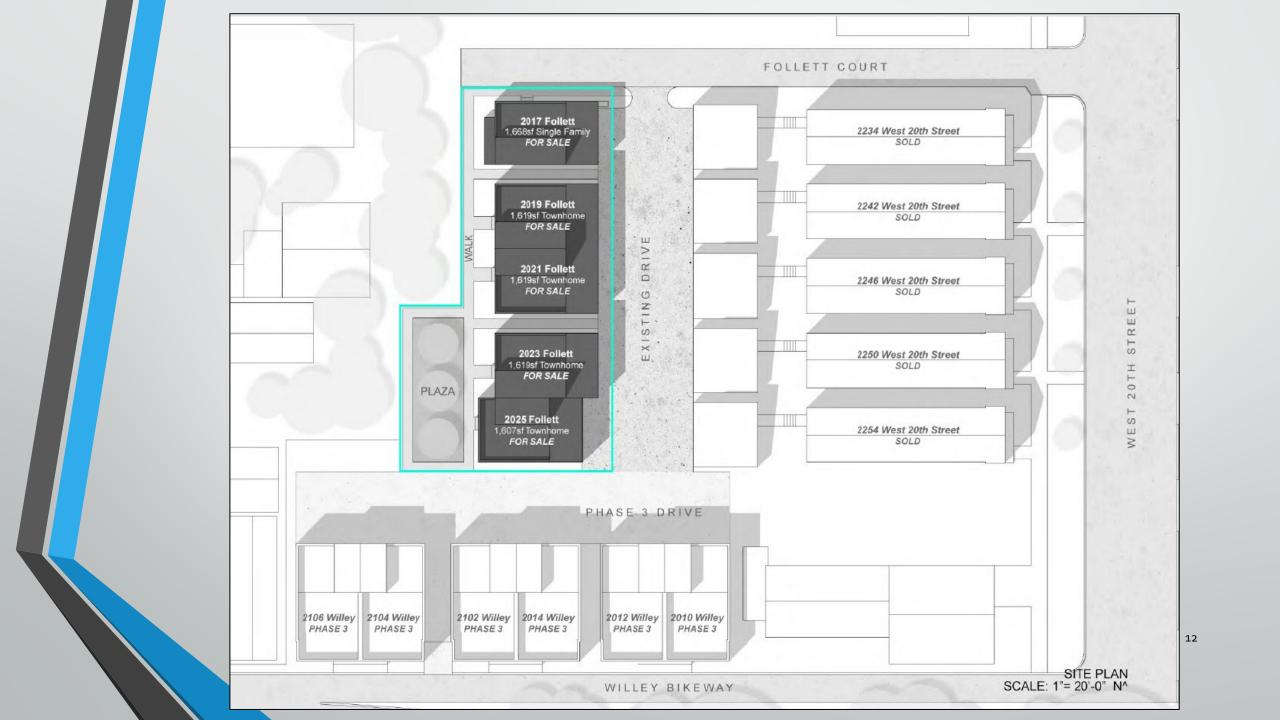
		RA-1	RA-2	RA-3	Proposed	Comments
(1) Lot Dimensions		No min				
(2) Setbacks	Where applicable	Requirements				
A. Front Yard Depth ¹ See Section (a)(2). below for Frontage Diagram.	Principal	Min: 20' or, if greater, the average setback of the buildings within 100' on both sides. Max: none	Min: 10° Max: 20°	Min: 0' Max: 10'	Franklin Boulevard Units A-G: 10' -12'	Max. setback of 10' Compliant - Units A, B, E, G Non-compliant - Units C, D, F
	Secondary	Min: 7°	Min: 5'	Min: none	W 32 nd St: Unit A, H 7'-8'	Should align with existing duplex to north
	Interior	Min: 10°	Min: 8'	Min: 6'	Units I-M 10'	Compliant
C. Interior Side Yard Depth ²	Adjoining 1 or 2-Family District	Min: 10°	Min: 5'	Min: 3'	Unit M: 10' Unit G 10' Units A-B – 5'5" Units E-F – 5'	Unit M & G Compliant 6' between buildings required
	Adjoining Other District	Min: 7'	Min: 5'	Min: none	N/A	N/A


Residents, developers, architects can now easily understand Conforming and non-conforming elements of any development

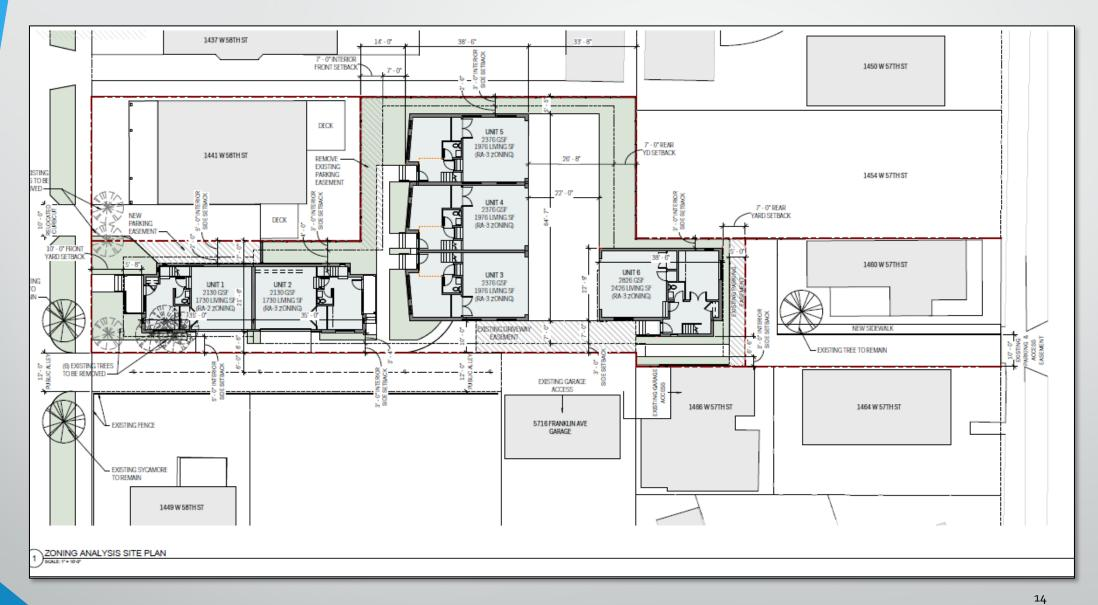
D. Rear Yard Depth	Rear lot line adjoining 1 or 2-Family District Rear lot line adjoining	Min: 15' Min: 10'	Min: 10' Min: 10'	Min: 6' Min: none	Parcel lines not shown; likely does not apply	Unknown
	Other District				N/A	N/A
(3) Building Design Fe	atures		Most measurements scaled off drawings			
A. First-story glazing % of façade required to be transparent windows and doors between 3' and 7' above finished floor	Principal	Min: 35% Where the finished first floor is 48" or more above grade: Min. 20% glazing between grade and the finished first floor, less Frontage Feature areas.			Units A-G 30+ sq. ft.	Units A-G Compliant
acove minsiles noor.	Secondary	Min: 25% Where the finished first floor is 48" or more above grade: Min. 20% glazing between grade and the finished first floor, less Frontage Feature areas.			Unit A – 42sq. ft. req. Unit H – 40sq. ft. req.	Unit A Compliant Unit H – 0' sq. ft. provided non-compliant
	Interior	Min: 20%			Unit H, M– 16sq req Unit I – 15.2 <u>sq req</u> Units J-L 14.4 sq. req	All units compliant
B. Active uses on first story	Principal	Required on 60 % of total Frontage Buildout. Min depth: 9'			Active space provided at all width & at least 9' deep	All units complaint
	Secondary	No requirement			[No Title]	Compliant
	Interior	No requirement			N/A	Compliant
C. Floor Area Ratio	Area Ratio No requirement				No requirement	Compliant


New Definitions

"Townhouse Project" is any combination of Townhouse Units, Townhouse Buildings and detached single family (SF) houses submitted to the City as a unified development proposal. When SF houses are part of a Townhouse Project proposal, they may not exceed 1/3 of the total unit count for the Project in order to be reviewed under this code. SF homes are required to meet all provisions of this code.









New Definitions

"Auto Court" is an internal alley for a Townhouse Project allowing vehicular, pedestrian, and bicycle access from a public ROW to private garages.

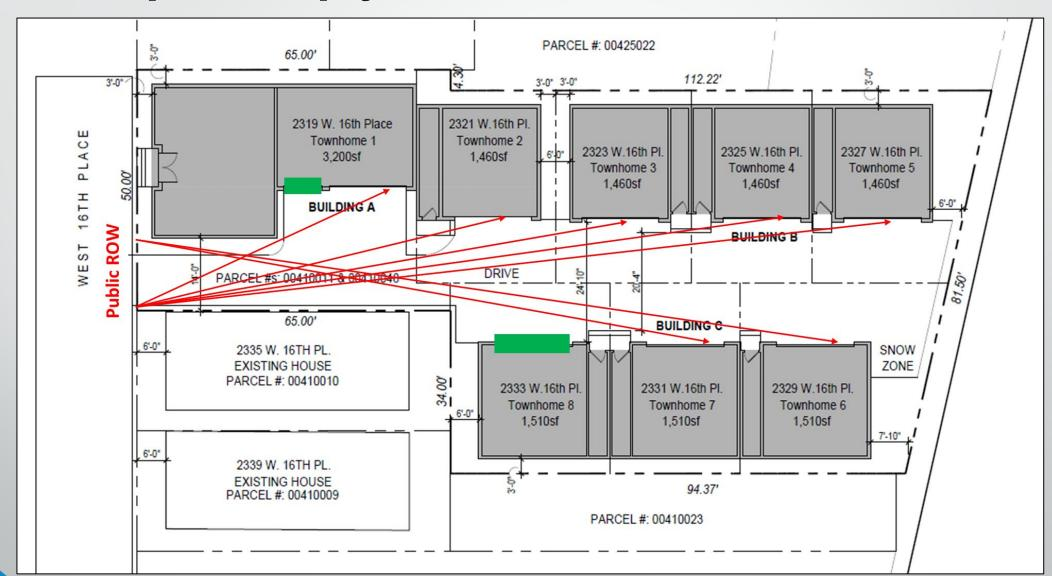


New Auto Court Regulations

Auto Court landscaping

25 sq. ft. of dedicated landscape area in the Auto Court for every 32' of garage door or garage entry visible from a public ROW, not including alleys.

7 16' garage doors visible = 112 linear foot of garage door visible from the ROW 112/32 = 100 sq. ft. of landscaping in Auto Court













New Auto Court Regulations

Auto Court paving material

Any whole or portion of an Auto Court with garage doors or garage entry visible from a public ROW, not including alleys, shall have at least 60% of its surface area paved with Human-scaled materials.











'Use in the Single and Two Family' provision

- Townhouses are not permitted by-right in the 1F or 2F Districts
- All Townhouses go through Design Review
- The zoning code does not regulate architectural style
- The zoning code cannot mandate 'good architecture'

Existing 'Use in the Single and Two Family' provision

Use approval process for Townhouse units:

Single or two Family District: CPC approval required

Multi-Family or less restrictive: Permitted by right

Design Review process for townhouse units:

Five (5) or less units not in an Landmarks District

HDRS review > approval > Director signoff > Building permit

HDRS review > denial > Director signoff or Director denial > Planning Commission

HDRS review > denial > Director denial > Planning Commission > denial > BZA > Common Pleas

More than five (5) units or any number of units in a Landmarks District

Local Design Review or Landmarks Committee > approval > CPC/LM> approval > Director signoff > BP Local Design Review or Landmarks Committee > denial > CPC/LM > approval > Director signoff > BP Local Design Review or Landmarks Committee > denial > CPC/LM > denial > BZA > Common Pleas 25

Existing 'Use in the Single and Two Family' provision

- (e) Site Planning and Design. No Building Permit shall be issued for the original construction of a townhouse unit or Townhouse Building without approval of the Director of the City Planning Commission, which shall seek to ensure that the development meets the spirit and intent of division (a) by applying the standards set forth below:
- (1) Compatibility. The development shall be visually compatible with nearby properties with respect to such design elements as scale, height, setbacks, orientation to existing streets, roof lines, architectural character, materials, colors, and proportions of architectural features.
- (2) Site Layout. Buildings, structures and landscape features shall be arranged so as to create visual interest, promote security and personal safety, promote safe, efficient, and comfortable pedestrian circulation, facilitate safe and efficient vehicular circulation, conserve natural features and provide usable common and private open space.
- (3) Building Features. Townhouse units shall contribute to the character of the neighborhood by drawing from the best examples of architecture and urbanism. Townhouse units shall be designed to create active, attractive, street frontages that promote safety and walkability using the essential elements of traditional urban architecture as regulated in division (f) of this code.
- (4) Circulation and Parking. Circulation and parking shall be designed to achieve the following:
 - A. Provide proper access for service and safety vehicles.
 - B. Minimize conflicts between pedestrians and vehicles.
 - C. Minimize the number of curb cuts.
 - D. Maximize opportunities for on- street parking and street trees by prohibiting front loaded garages and unenclosed parking in front yards.
 - E. Prohibits placement of garage doors so close to sidewalks as to impair pedestrian safety.

New 'Use in the Single and Two Family' provision

Use approval process for Townhouse units:

Single or two Family District: CPC or Landmarks approval required

Multi-Family or less restrictive: Permitted by right

Design Review process for townhouse units:

Five (5) or less units not in an Landmarks District

HDRS review > approval > Director signoff > Building permit

HDRS review > denial > Director signoff or Director denial > Planning Commission

HDRS review > denial > Director denial > Planning Commission > denial > BZA > Common Pleas

More than five (5) units or any number of units in a Landmarks District

Local Design Review or Landmarks Committee > approval > CPC/LM> approval > Director signoff > BP Local Design Review or Landmarks Committee > denial > CPC/LM > approval > Director signoff > BP Local Design Review or Landmarks Committee > denial > CPC/LM > denial > BZA > Common Pleas

New 'Use in the Single and Two Family' provision


Townhouses are <u>not</u> permitted by right in the single or Two Family districts:

(2) Townhouses in Single or Two (2) Family Districts. In any zoning district where a townhouse use is not permitted by right (ex. Single Family, Two (2) Family), the applicable Design Review body (ie City Planning or Landmarks Commission) shall determine, based on the application of subsection (1) of division (e) of this section, if a townhouse use shall be permitted.


(e) (1) Building Envelope & Placement. The development shall be constant with or complementary to nearby properties with respect to such elements as:

- Height
- Front Yard Setback
- Roof form
- Frontage Feature

Height




Front Yard Setback



Roof Form



Frontage Feature







Cleveland City Planning Commission

DRAC New Member Nominations





NOTHING SCHEDULED TODAY

Cleveland City Planning Commission

Director's Report



Cleveland City Planning Commission

Adjournment

